

### PDHonline Course C817 (12 PDH)

## **River of Oil: The Trans-Alaska Pipeline**

Instructor: Jeffrey Syken

2020

#### **PDH Online | PDH Center**

5272 Meadow Estates Drive Fairfax, VA 22030-6658 Phone: 703-988-0088 www.PDHonline.com

An Approved Continuing Education Provider



Table of Contents								
Slide/s	Part	Description						
1	N/A	Title						
2	N/A	Table of Contents						
3~63	1	Running on Empty						
64~100	2	Native Wealth						
101~191	3	One If By Land						
192~266	4	Two If By Sea						
267~284	5	Three If By Air						
285~346	6	Touch the Earth Gently						
347~434	7	Safeguarding the Future						
435~514	8	Wild Alaska						
515~631	9	JFWAT						
632~706	10	Trial & Error						
707~804	11	Concern No. 3						
805~856	12	The Report Card						
857~919	13	Turning On the TAPS						
920~950	14	A Never Ending Story	2					

Part 1

#### **Running on Empty**

Dead Serious

"'Anyone who buys who buys one of those big gas-eating cars has got to be out of his mind,' said the man sitting across the desk from me. For a moment, I couldn't believe my ears. I've heard that kind of talk before, but always from professional car-haters. This time, though, it was coming from one of the top executives in the oil industry - he doesn't want his name used for obvious reasons - whose livelihood depends on selling lots of gasoline to power lots of cars. But he was dead serious, and he has lots of company..." Popular Science, April 1973

5

**Trouble Ahead** 

10

"...In several weeks of interviewing experts on energy in general and the oil industry in particular, I got nothing but predictions of desperately hard times ahead for America's auto owners. You'd better get ready for trouble..." Popular Science, April 1973

7

9

11

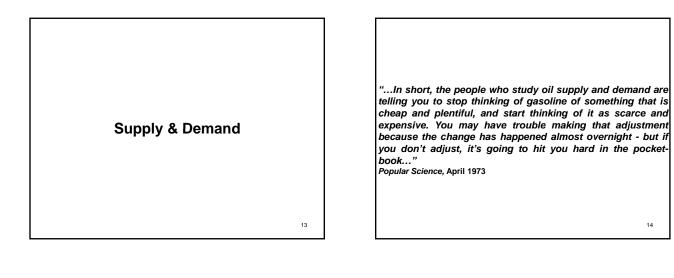
#### What Kind of Trouble?

"...For one thing, higher prices - and not just a few cents a gallon, either. Almost everyone in the industry thinks the price of gasoline is heading straight up. Before this decade is out, you could well be paying anywhere from 80 cents to one dollar a gallon for your gas. If you can get it, that is..." Popular Science, April 1973

"...If the experts are right, you'd better brace yourself for some kind of gas rationing, maybe as early as this summer. That's no typographical error: Gas rationing, perhaps this year, is what the experts expect. The optimists think it will be informal rationing, when you drive up to the gas pump and the attendant says, 'Sorry, Mr. Jones, I can only give you eight gallons today.' The pessimists look for governmentimposed rationing, where the amount of gas you're allowed to buy will depend on how essential your work is..." Popular Science, April 1973

Sooner Rather than Later

"... 'It's going to be formal rationing and it's going to be soon,' says Gerard C. Gambs, a vice-president of the consulting firm of Ford, Bacon & Davis, whose study of energy needs goes back 25 years. 'I don't think the government can allow informal rationing because there just isn't enough gasoline to go around.' John F. O'Leary, an energy expert who is now Director of Licensing of the Atomic Energy Commission and has been Deputy Assistant Secretary of the Interior for Energy Resources, Director of the Bureau of Mines, and Director of the Bureau of Natural Gas, says, 'With 100 million inefficient cars on the road, we may face national rationing this year'..." Popular Science, April 1973



Think Again

"...And if you think it can't happen here, think again. It <u>is</u> happening here, right now. Consider these developments, all reported by the nation's newspapers last winter..." Popular Science, April 1973

"...Public schools in Denver and Wichita had to close for lack of heat, even though their suppliers offered to buy fuel oil from anybody at any price. It took the combined efforts of the Office of Emergency Preparedness, the Interior Department, and the Colorado Public Utilities Commission to get enough No. 2 oil - the kind you heat your home with - to reopen the Denver schools part time..." Popular Science, April 1973

17

tanks only part full, because there wasn't enough aviation fuel to go around. Some normally non-stop flights had to make intermediate stops in order to refuel. At one point the Interior Department had to release imported jet fuel held in bond to prevent a partial shutdown of New York's airports..." Popular Science, April 1973

"...Three major airlines flying out of New York - American, Trans World, and Allegheny - were sending flights up with

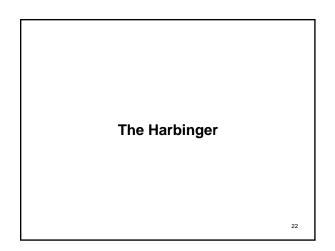
18

"...Some major oil companies were rationing supplies. Standard Oil of Indiana told its customers in the Midwest that it could give them only 75 percent of what they wanted. Shell Oil Company was turning away all new customers, while limiting regular customers to the supplies they got last year. Texaco was rationing almost all its fuel oil, as well as diesel and aviation fuel, because of what it called 'unprecedented demand on the dwindling domestic crude oil production' ... " Popular Science, April 1973

# A Ravenous Demand 20

"...Grain shipments on Midwest waterways were stopped because ships couldn't get the oil to move them. This was no phony shortage caused by a strike or other temporary problem - it was a simple failure to produce enough to meet demand. In one typical week last winter, nearly 21 million barrels of No. 2 oil were produced, up from 18.9 million barrels the year before - a hefty increase, the best that oil companies said they could do, but not good enough to meet a ravenous demand...'

Popular Science, April 1973 RE: in 2005, the U.S. produced an average of 5.4 million barrels of oil-aday - a little more than half of what it was producing in the mid-1980s. The top three oil-producing areas in the country are the Gulf of Mexico, Texas (onshore) and Alaska's North Slope. Only the Gulf of Mexico was ex pected to increase output, but the impact of Hurricanes Katrina and Rita hindered productivity. The storms damaged 183 pipelines and destroyed 115 platforms. 21



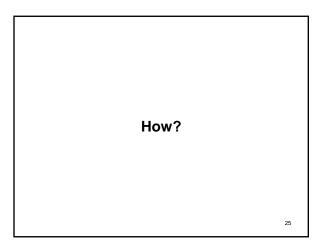
"...Last winter's shortages of fuel oil are a harbinger of this summer's gasoline shortages. In the ordinary routine, a typical refinery - what people in the oil business irreverently call a 'garbage refinery' to distinguish it from one tailor-made to produce a single specialized product - has about a 15 percent swing in its end product; that is, it can produce anywhere from 35 percent to 50 percent gasoline, depending on demand, with the balance going into the wide variety of products collectively called distillates ... ? Popular Science, April 1973

23

19

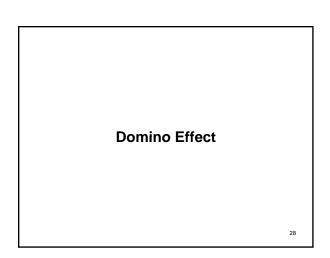
"...An average garbage refinery would start switching from its winter balance of 35 percent gas and 65 percent distillates as spring grew near, moving to a 50-50 ratio to build up gas stocks for peak summer travel demand. But instead of cracking heavier distillate molecules into lighter gasoline molecules, the average refinery this winter was frantically turning out all the distillates it could, to keep jet aircraft flying and factories running. The result: no buildup of gasoline stocks, and trouble coming this summer. To repeat, this is no fluke. The oil we need isn't there for the taking. Shortages are here to stay ....

Popular Science, April 1973



"...How did it happen? How did an oil-rich nation suddenly become oil-poor? The short-term explanation for our shortage is a combination of trends, all bad, that have suddenly converged - in economics, in environmentalism, in technology. Just about everything that could go wrong has gone wrong, putting us in a short-term bind. But there's a more menacing long-term explanation: We (first as a nation and ultimately as a planet) are running out of oil. The petroleum industry used to get a gusher of oil by turning a tap. Now the gush is becoming a trickle. Sure, there's enough crude oil underground to supply the world for maybe a century, but too much of it is in the wrong place as far as the U.S. is concerned. The good old days are over..." Popular Science, April 1973

"...That's true of every form of energy we use, but problems with oil will hit you hardest because oil is both very important and very personal. Half of all the energy used in the United States comes from oil, and half of that oil is used for transportation - most noticeably, the family car. Your coming problems with that car stem in part from trouble with electricity and natural gas..."



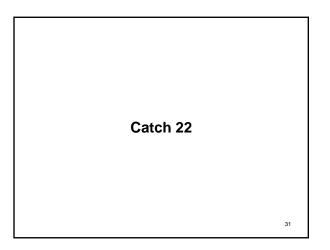
"...If you haven't noticed, we're running out of natural gas. Reserves dropped by 7.1 percent in 1971, the fourth straight year in which the U.S. used more gas than was discovered. 'Last year,' says James Jensen, a senior staff member at Arthur D. Little, Inc., 'the United States had a shortage of 500 billion cubic feet of natural gas, with a total demand of 22 trillion cubic feet. This year, we'll probably have a shortage of one trillion cubic feet.' By federal edict, homes are kept supplied when gas runs short, but industry can be cut off. And when industry is cut off, it looks for other fuels - which means oil..."

Popular Science, April 1973

29

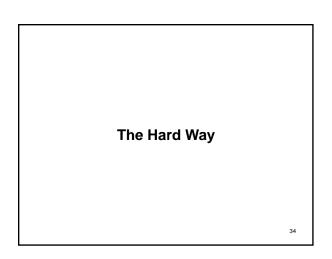
27

"...Among those scrambling to buy fuel oil are the electric utilities, who find themselves in a double bind: not only are they short of natural gas, but the nuclear plants they expected to have on line have been held up by environmental questions. Gambs calculates that some 30,000 megawatts of nuclear power have been delayed, and that the delay has created extra demand for 300 million barrels of oil a year..." Popular Science, April 1973



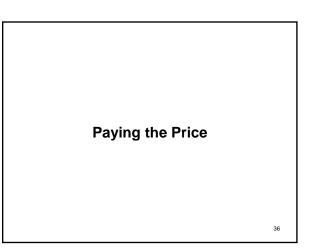
"...Why don't utilities use the large reserves of coal that the U.S. has underground? There are numerous reasons: airpollution laws that bar the burning of coal with high sulfur content (meaning just about all of it), wildcat strikes that have cut productivity, new safety regulations that reduce output per man-hour, environmentalist action to stop strip-mining. The amount of coal mined in the United States actually dropped by five percent between 1970 and 1972, despite increased demand. That put more pressure on oil supplies..." Popular Science, April 1973

"...At the same time, the drive to cut exhaust emissions has increased fuel consumption. First, at the refinery: Take lowlead gasoline. You know it costs more, but the reason for that added cost is the extra energy it takes to make low-lead gas. Refiners are used to cracking crude oil into gasoline by a process that gives them an octane rating of about 86 for standard gas and 92 for premium. The refiners add the pinch of tetraethyl lead that brings the gasoline up to the higher octane rating demanded by today's cars..." Popular Science, April 1973



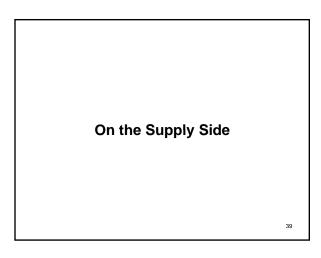
"...Without lead, refiners have to do it the hard way, feeding in more energy to put together short hydrogen molecules into longer ones that bring up the octane rating. That means more of the crude coming into the refinery is consumed right there, putting another drain on limited oil supplies. The situation is bad enough for some refineries to swallow their pride and consider burning coal to produce gasoline..." Popular Science, April 1973

35



"...Emission controls do horrendous things to gas mileage. Senturion Sciences, Inc., a Tulsa firm, got 14.2 miles per gallon on a 1972 Chevrolet without emission controls and just 9.2 mpg on the same car with emission controls. The exact mileage toll for cleaner air varies from car to car, but the American Petroleum Institute estimates that meeting federal standards will increase gas consumption per new car by 17 percent..." Popular Science, April 1973

"...To put that in more concrete terms, API estimates that a drop in gas mileage of just one mpg for every American car means roughly five billion gallons of gas per year to move American cars the same number of miles. And mileage has been dropping - caused not only by emission controls but also by the tendency for American cars to put on weight. The safety bumpers added to 1973 models - to give just one example - have added significant weight, which requires more gas to push along. All of this helps explain why gasoline consumption is higher than anyone anticipated. Normally, the demand for gas drops steeply after Labor Day. That didn't happen last year, presumably because those gas-hungry 1973 models were hitting the highways. 'The thing that amazed us is how demand held up all through the fall,' says Raymond R. Wright, director of marketing for API. 'There was almost no drop-off at all' ... " Popular Science, April 1973 38



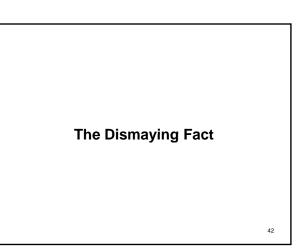
"...On the supply side, there is the same steady flow of bad news. For example, petroleum companies had hoped to have oil from the newly discovered fields of Alaska's North Slope on the market by now. Worries on the environmental impact of an Alaskan pipeline have pushed that date back to 1976 - at best..."

Popular Science, April 1973

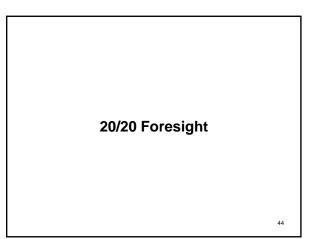
40

"...The same kind of worries have delayed efforts to increase supplies by offshore drilling. Bids for Gulf Coast sites were held up nearly a year for that reason, and the oil industry's hopes for exploring some promising deep-water geological formations off the East Coast have run into outraged resistance from pollution-conscious state governments..." Popular Science, April 1973

41



"...All this means that the domestic oil fields are producing at flat-out capacity. The dismaying fact is that, for the first time ever, this isn't good enough. The best our oil fields can do is supply 11.5 million barrels of oil a day, to meet national demand of about 15 million barrels daily. The rest must come from overseas. And things are getting worse, not better. Running oil fields flat-out means a pressure drop; result - production goes down..." Popular Science, April 1973



"...'I said last year we'd be importing 35 percent of our oil needs in 1973,' says Gambs. 'Nobody believed me. Now I see the Chase Manhattan Bank is predicting exactly that'..." Popular Science, April 1973 RE: the U.S. consumes an average of about 20.6 million barrels of oil-a-

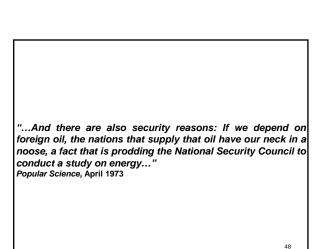
RE: the U.S. consumes an average of about 20.6 million barrels of oil-aday. Forty percent of that (9.1 million barrels) is used to power motor vehicles. The U.S. imports roughly half the total - over ten million barrels of crude oil-a-day. Canada is the main source, at nearly 1.8 million barrels. Mexico, Saudi Arabia, Nigeria and Venezuela follow respectively, each exporting more than one million barrels of oil-a-day, with Angola, Iraq, Colombia, Kuwait and Algeria rounding out the "top ten" (each exports between 273K to 641K barrels of oil-a-day).

"...So why not bring in foreign oil? In a word, money. The dollar is shaky abroad because the U.S. is spending more money overseas than it is bringing in by exports. Foreign oil costs money, and spending too much on foreign oil can increase our trade deficit to the point where the dollar comes crashing down..." Popular Science, April 1973

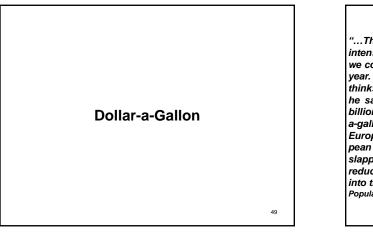
47

43

45

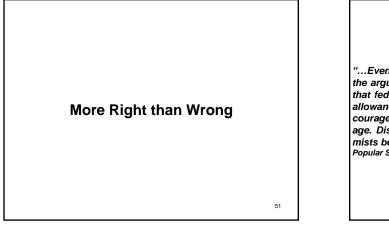


**Deficits, Dollars & Nooses** 



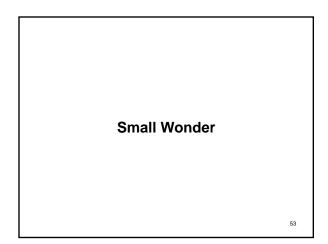
"...The National Petroleum Council, which just finished an intense study of future energy needs, estimates that by 1985 we could be importing half our oil, and spending \$25 billion a year. Horrendous as that sounds to economists, Gambs thinks it's on the optimistic side: 'If current trends continue,' he says, 'the trade deficit for oil in 1985 could be over \$5 billion a year.' That's why the experts are talking about dollara-gallon gas. The reason why gas costs 80 cents a gallon in Europe is not production costs but foreign exchange: European governments, which have no domestic oil fields, have slapped on whopping taxes to keep consumption down and reduce their trade deficit. The United States is rapidly moving into the same position..." Popular Science, April 1973

50



"...Even finding more domestic oil will raise prices. One of the arguments the petroleum industry is fond of repeating is that federal policies - such as the reduction of the depletion allowance from 27.5 percent to 22.5 percent - has discouraged oil exploration, helping to create the present shortage. Disturbing though it may be to populists, many economists believe the industry is more right than wrong..." Popular Science, April 1973

52



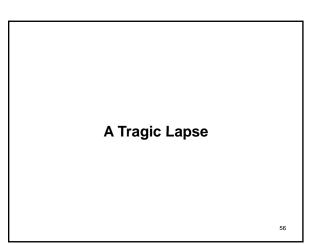
"...Consider one statistic: The average cost of drilling oil wells in the U.S. in 1971 was \$19.03 a foot, up 48 percent over the 1961 cost. And the average depth of an oil well was 4,787 feet on dry land, 10,189 feet offshore. Faced with booming costs, it's small wonder the industry cut back the number of new wells to just over 25,000, down more than 2,000 from 1970 and less than half the 57,000 wells drilled in the peak year of 1956..." Popular Science, April 1973

"...Given those figures, most experts believe the oil industry is justified in asking higher prices, but you'll have to foot the bill. Unless we're willing to pay the price, the domestic shortage inevitably will get worse. 'One of the incredible things about the oil shortage is that the people who were most nervous were the people who had the most to gain economically from the idea of shortages, so nobody took them seriously.' Says James Jensen of Arthur D. Little..." Popular Science, April 1973

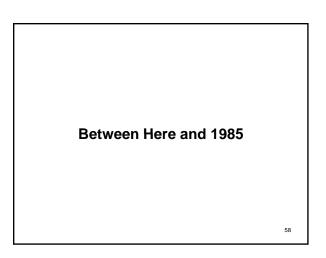
55

57

59




"...Jensen and others point out that things might be better today if we had made the right technological decisions a few years ago. In retrospect, our energy-research policy looks pretty dreary. Says John F. O'Leary, the energy expert now with the Atomic Energy Commission: 'There has been a tragic lapse in the U.S. in developing alternatives to our on-going energy problem. One result is that if we look for technologies to convert coal to gas, we have to go to the English; for converting liquid fuels to gas we have to go to the Germans and Japanese'..." Popular Science, April 1973




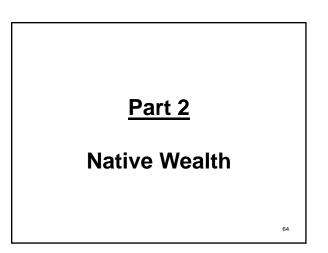
"...in the fuel-short days ahead, the experts have a unanimous recommendation for our survival as a society: massive and intelligent research programs on every possible source of energy, including the breeder reactor, fusion power, geothermal energy, solar power. Energy research and development might not head off the gasoline gap between here and 1985, but it is our only hope for getting out of the energy quagmire of the 1970s." Popular Science, April 1973

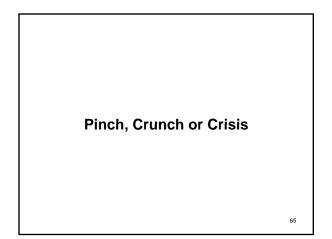













"Whether you call it a pinch, crunch or crisis, the fact is we're running out of the stuff that makes everything go: jets in the sky, industrial machines, your auto, the furnace in your home, the toaster on the breakfast table. They all take their large or small bite out of the energy pie..." Popular Mechanics, December 1973

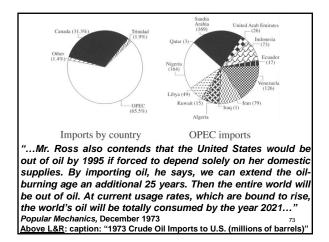



"....Basic energy sources be-Natural Gas (31.0%) ing tapped today include the fossil fuels - oil, coal and natural gas - and several of lesser importance. These include hy-**Pieces of the Pie** dropower, nuclear power (uranium) and geothermal en-ergy..." Petroleum (46.0%) Popular Mechanics, December 1973 Left: caption: "Sources of U.S. Ener-Nuclear (1.0%) gy Supply: 1973" 69 70

71

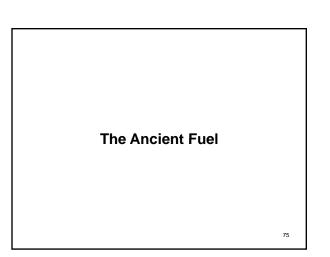
"...Natural gas, cleanest of fuels, is running out fast. If we don't find new reserves within the United States, we could burn up what we have in only 12 years. That's the estimate of Mr. Philip N. Ross, manager of power systems planning at Westinghouse Electric Corp. Natural gas makes up only 3 percent of our energy supply but accounts for 32 percent of our use .... Popular Mechanics, December 1973

End of an Age? 72





"....Not since 1967 has the United States been able to get along solely on the oil within her borders. Today we import 24 percent of our oil. It's estimated that by 1985 our energy needs will be double those of 1970. By then, according to the Department of the Interior, we may have to import as much as 65 percent. That's the kind of thing calculated to give military men the sh-Popular Mechanics, 74



"...Some power experts say we might as well write off oil and turn to coal - the ancient fuel that's earned such a dirty name. we should place essentially no dependence on oil and natural gas in the long run,' says Philip Ross. 'Coal I foresee as being an increasingly precious commodity. Through its synthesis into petroleum and gaseous forms, it must furnish the needs of the petrochemical industry and the fuel for trucks and aircraft. The critical position coal holds in this nation's energy future cannot be overemphasized, for it is also the energy source upon which we will lean most heavily to effect the difficult transition from where we are today to the ultimate nuclear energy economy' ... " Popular Mechanics, December 1973


**Greatest Asset** 77

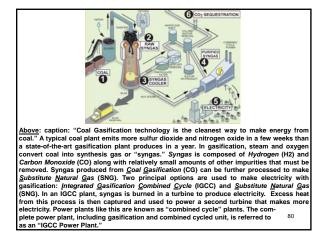



....Secretary of the Interior Rogers C.B. Morton observes: 'Coal is clearly our greatest asset in the intermediate term. Over 90 percent of America's fossil fuels is coal, compared to only about 4 percent oil and 3 percent natural gas. Using much of that coal, however, es pecially low sulfur coal in the Great Plains states, will mean more strip mining. But with mined land rec lamation and new technologies like coal gasification, there is no reasor why coal can't be more environmentally acceptable. I personally ex pect to see several of the new coal technologies under investigation to day in the commercial market place by 1980'..." Popular Mechanics, December 1973


76

Top: caption: "Strip mine' 78 Bottom: caption: "Reclaimed strip mine







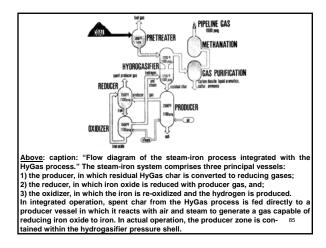


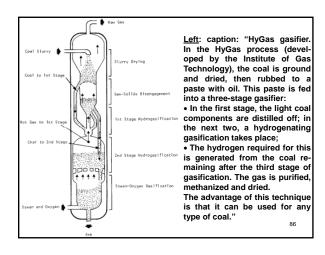
"...The United States has more coal deposits than any other country. Some 3 trillion tons lie buried beneath American soil, two-thirds of it said to be recoverable by current methods. The Office of Coal Research, in cooperation with private power companies and research organizations, is pushing various programs for the development of efficient ways to convert coal into pipeline quality gas, into an ind-ustrially useful oil, and into a 'cleaner' solid that can be used directly as a fuel. The gas could be piped to factory and the home. Or, like the oil and the solid fuel, it could be used to generate electricity, the form of energy that's vital to a society such as ours. The problem is that electrical gen-eration is very inefficient. Some 60 percent of the energy value of a fossil fuel is lost in the conversion process..." Popular Mechanics, December 1973

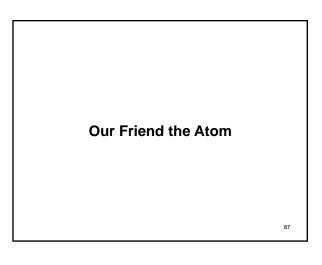
83

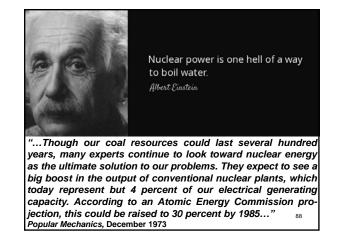
"...Farthest along of the new coal gasification methods is that used in the HyGas plant in Chicago. The plant is designed to convert 75 tons of coal a day to 1.5-million cu. ft. of highquality gas. In this process, coal is mixed with a light oil (a byproduct of the process and this slurry is heated in the reactor. Chemical reactions and heat exchanges cause the coal to give off most of the gases. Refining removes sulfur in its elemental form - not as a gas but a non-polluting and valuable solid..." Popular Mechanics, December 1973 RE: the HyGas Process takes a coal-oil slurry and its resultant gases through a complex series of steps. The original heat source is electricity. Many of the later steps refine the final products - a char with appreciable

heating values retained and a gas of pipeline quality.

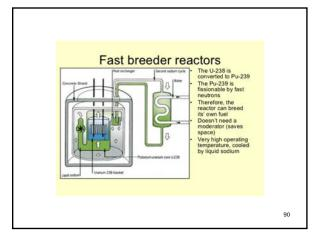


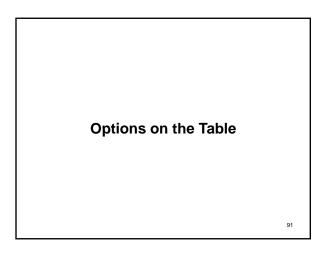






"...This would be an intermediate stage. Philip Ross and other experts look to the breeder reactor to carry us far into the 21st century. This type of reactor not only provides power by producing energy in the form of heat, but it also 'breeds' new fuel. It converts a non-fissionable form of uranium into plutonium 239, a highly fissionable fuel. This is of critical importance because conventional reactors, using uranium-235, are even more efficient than fossil generating plants in providing energy for the production of electricity. They waste such large amounts of fuel (in the form of heat) that in a few decades we might run out of easily mined uranium..." Popular Mechanics, December 1973







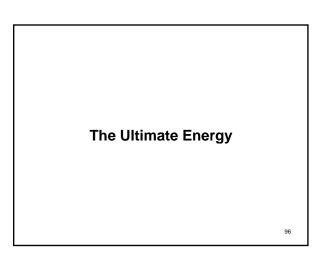


"... Other energy sources are either limited or far out of reach now. Hydroelectric power can only make a limited contribution. Geothermal energy, obtained by tapping the heat of the earth itself, is a subject of controversy. There are researchers who say its contribution will always be limited...Other sources of oil are the very large deposits contained in the mountains of shale found principally in Colorado, Utah and Wyoming. One problem is how to 'boil-off' the oil in an economical way. Another problem is ecological - what to do with the hills of spent shale..." Popular Mechanics, December 1973










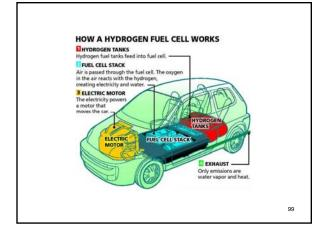


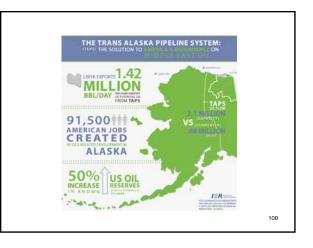
"...The ultimate energy, say many scientists, is thermo-nuclear fusion. Its promise has been evident ever since the first hydrogen bomb was exploded - an uncontrolled fusion reaction. The problem, which the best scientific brains are working on, is how to control a fusion reaction. This energy source is virtually limitless..."

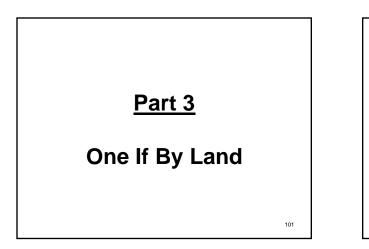
Popular Mechanics, Dec. 1973 Left: mushroom cloud from an American H-bomb test over the Marshall Islands - April <sub>97</sub> 12<sup>th</sup> 1954 cover of *TIME* 




"...Fusion uses heavy water, which can be extracted from the sea. Using fusion power, we can then take more energy from the sea in the form of hydrogen. Who knows, maybe 50 years from now Americans will drive cars powered by a nonpolluting 'tiger in the tank' called hydrogen." Popular Mechanics, December 1973 Above: caption: "The Hydrogen Challenge"












"The huge oil reserves on Alaska's North Slope - estimated at from 10 to 30 billion barrels - have bred controversy since their discovery in 1968. Because Prudhoe Bay is icebound for most of the year, the oil can't be taken out by conventional tanker. Thus, the oil companies developing the area plan to build the Trans-Alaska Pipeline System (TAPS) to move the crude across the state's landmass from Prudhoe to the icefree port of Valdez - on the Gulf of Alaska about 100 miles east of Anchorage. From there it would be shipped to the lower 48 states..."

103

The Prudhoe Bay Oil Field is the largest oil field in both the U.S. and North America. The field is located in Alaska on its North Slope and covers 213,543 acres. When first discovered, the oil field contained app roximately 25 billion barrels of oil. The amount of recoverable oil in the field is twice that of the next largest oil field in the U.S. (the East Texas Oil Field). The Prudhoe Bay field was discovered on March 12th 1968 by the Atlantic Richfield Company (ARCO) and Exxon (formerly ESSO - a/k/a Humble Oil & Refining Company) with the well: "Prudhoe Bay Slate No. 1." The lead geologist to find the drilling sites for the discovery and confirmation wells was Marvin Mangus. The formation that oil and natural gas are produced from is the Triassic, Ivishak sandstone in the area. Oil is trapped in the Sadlerochit formation, which is a sandstone and gravel structure nearly 9K-feet below the Earth's surface. In March of 2006, BP discovered a large oil spill in the western part of Prudhoe Bay. The spill was due to corrosion in the pipeline, which allowed 267K gallons of oil to be spilled. Because of the spill, BP was forced to shut down operations which caused worldwide oil prices to rise and the State of Alaska to lose \$6.4 million each day until production was resumed.


104






The Trans-Alaska Pipeline System (TAPS) is one of the largest pipeline systems in the world containing eleven pump stations, the several hundred miles of feeder pipeline and the Valdez Marine Ferminal. TAPS was built between 1974 and 1977 (mainly due to the Mid-East oil crisis of 1973 which caused a sharp rise in prices and shortages). Legislation had to be passed to remove legal challenges in order for the pipeline to be built due to environmental, legal and political debates following the discovery of oil at *Prudhoe Bay* in 1968. Buildrange of difficulties that resulted from extremely cold temperatures and the isolated terrain of the Alaskan wilderness. Permafrost and frozen ground had to be dealt with in order to complete the pipeline. Boomtowns rose in Valdez, Fairbanks and Anchorage due to the thousands of workers drawn to the project.

106








The Trans-Alaska Pipeline Authorization Act was signed by POTUS Richard M. Nixon on Friday, November 16<sup>th</sup> 1973 (left). It authorized the building of an oil pipeline connecting the North Slope of Alaska to Port Valdez and specifically halted all legal challenges that had been filed primarily by environmental activists who were against construction of the pipeline. A federal right-of-way for the pipeline and transportation highway was granted on January 3<sup>rd</sup> 1974 and the deal was signed by the oil companies on January 23<sup>rd</sup> 1974, allowing construction work to begin on the 800mile-long pipeline.

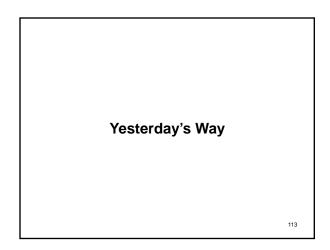
109





"....But that won't keep the environmentalists quiet. They warn that the pipeline could damage the permafrost through heat transfer, cause further pollution through oil leakage and obstruct the migration of the caribou. The relatively untouched Alaskan environment could be seriously affected - and not for the better .... Popular Mechanics, January 1974 Left: caption: "Trans-Alaska Pi peline route map with pump station locations and 110 photos"

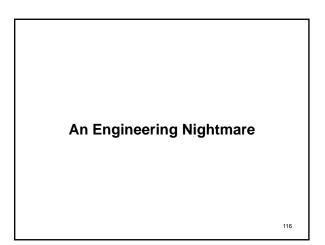


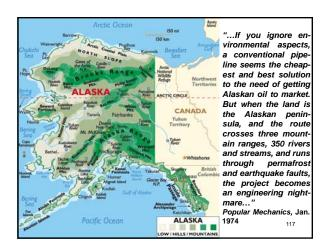


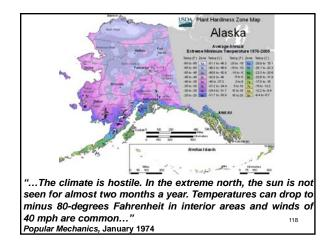


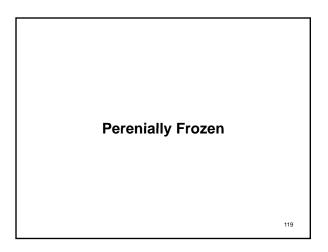


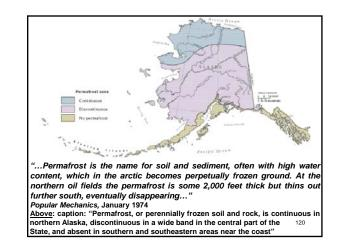








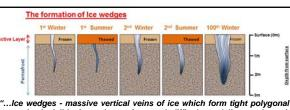




Trans Alaska Pipeline 800 miles long Frietion heats all up to – 1459. Would meth surrounding ground! 300 miles in North Alaska insulated and horied. Pumping Stations (10) and – miles of pipeline mechanically refrigerated "...Permafrost is stable but, environmentalists say, will melt from the heat of the 140-degree Fahrenheit oil pumped through a pipeline such as TAPS (the oil must be warm to keep flowing). In that event, sections of the pipeline would eventually be floating in a slurry instead of being supported by anything solid..." Popular Mechanics, January 1974 Left: caption: "380 miles of pipeline are

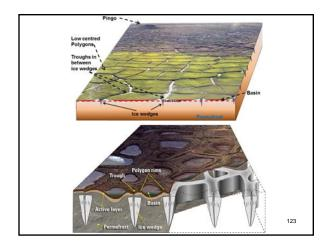
Deputar Mechanics, January 1974 Left: caption: "380 miles of pipeline are insulated and buried, a few miles with active refrigeration, most without"

121




networks invisible from the surface and difficult to delineate through borings - are another widely distributed permafrost hazard. The thawing of ice wedges, according to a U.S. Geological Survey study, could also cause settling, resulting shearing stresses in the pipe..."

Cause setting, resulting shearing stresses in the pipe..." <u>Above</u>: caption: "The following series of graphics showing the evolution of ice wedges. The development of an ice wedge begins with cold temperatures in winter forming a crack in the ground surface that is about a meter deep and a few millimeters wide. In the warmer months, melting of the active layer liberates liquid water which flows into the crack. This water then freezes on contact with the permafrost. The cycle just described repeats itself year after year with new cracks forming in the developing ice wedge. The two graphics on the right show 122 a well developed ice wedge after many cycles of development."











"...Shearing stress - a term for forces that can snap a pipeline - also can result from earthquakes. Seismic vibrations could cause loosely packed sands and silts to liquefy, leaving stretches of pipeline unsupported..."

Popular Mechanics, January 1974

RE: a key feature of TAPS is that for more than half of its length, it sits above ground. Sections are kinked to allow for flexibility and in some areas, metal rails support the pipe at intervals along a wide, level gravel pad. The pipeline sits perpendicular to the rails on Teflon sliders, allowing it to shimmy back and forth under stress.

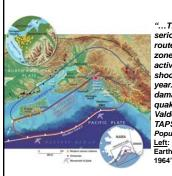


Left: caption: "Trans-Alaska pipeline is built to slide on rails when shaken by an earthquake." In November 2002, the powerful magnitude 7.9 Denali Fault Earthquake struck south-central Alaska, rupturing the ground beneath the zigzagging TAPS. Although the fault there shifted about 14-feet, the pipeline did not break, averting a major economic and environmental disaster. This success was largely the result of a design based on geologic and engineering studies done by the U.S. Geological Survey (USGS) and others. Alaska has the greatest exposure to earthquake hazard of any state. The impact of a devastating quake in Alaska could extend far beyond its borders, both by generating deally tsunamis and through eco-128



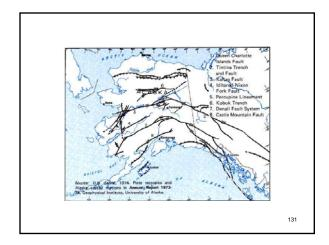
"The original pipeline design accommodated 6.1 m (20 ft) horizontal and 1.5 m (5 ft) vertical movement at the Denali Fault Crossing...Due to a rigorous design which took into account seismic activity similar to the 2002 Denali earthguake, the pipeline withstood the ground movement at the fault..."


TAPS Senior Engineer RE: in November 2002, a magnitude 7.9 earthquake rocked the Denali Fault, which is crossed by TAPS – there were no pipeline failures due to the intense seismic movement




"...This possibility becomes a serious threat to a pipeline with a route that crosses seven fault zones, three of which are highly active. Hundreds of earthquake shocks are noted in Alaska every year. Much of the \$300 million damage of the 1964 Alaskan earth quake occurred in the vicinity of Valdez, the southern terminal of the TAPS line..."


Popular Mechanics, January 1974 Left: caption: "The Good Friday Alaska Earthquake and Tsunami of March 27,




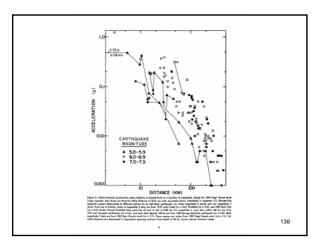


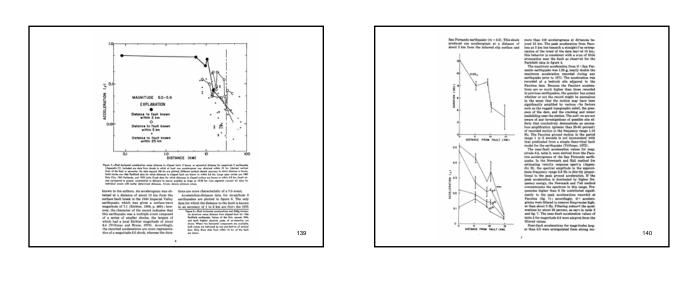


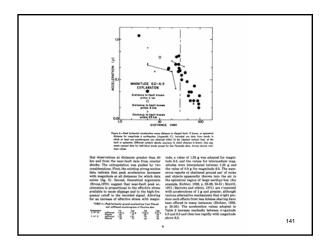


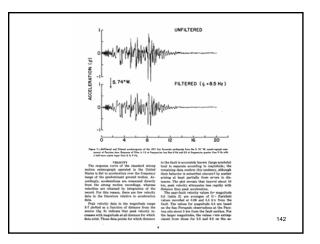


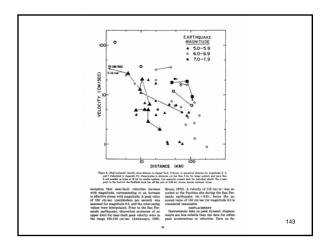
































	Table 8.—D		-	sharing park holizability	alaration, rails	-7. ed #r		internet as	d deation	Table 3.— Storag motion date pictured on graphs dependent between entering and hardworked accordingtion, with	city, and day	Interio displa	in state of a
	0475	EARTHQUARE		STATION 0						of dating as a function of datamas to sloped facility agine DATE EARTHQUARE RAG STATION DOSTANCE	411	WFL.	0157
	<b>TR MO DA</b>		5.	VIANON	5 6		AUSEC	C	546	75 40 DA ER -	.083+	CA/SEC	CR ·
	•1 10 21	GARDENA	×.	L A CAMPB COM	14					57 05 22 DALY CITY 5.3 5 F GR.DN 6411 8 8	-129	11	2.3
				L A SUB TERM	::	.009				5 7 51676 12			13
				LONG BEACH WESTWOOD	17	-053				5 P ALFLANDER 14	-054	3.0	E
				HOLLYWOOD STOR		.004				Cast and Party State	.048	2.0	1.2
	41 11 14	TORRANCE	5.5	LONG BEACH	15 6	-050				57 04 25 CALIPATRIA 5.2 EL CENTRO 51 C			
				L & CHARS CORR	26	-914		.4.0					
				L & EDESON	22	-004				SP 04 25 CALIPATRIA 5.1 EL CENTRO 51 C			
				1014 YW000 5TDR	23	-004				so of to motifier 5.0 motifier 5 c	.044		
		BIG BEAR LARE			39 C			.30		41 04 09 HOLLISTER 5.6 HOLLISTER 20 C	.193	17.1	
		BORREGO VAL			68 C		1.0			AZ DE 30 LOGAN, UTAN 5.7 LOGAN 7 C	-12		
	47 05 21	C NENDOCINO	5.2	FERMONLE	30 C			.5+0		43 02 28 FORT TEADW 5.0 WHEELER REDGE & C	.058		
	47 09 21	C RENDOCINO	5.3	FERMONLE	77 G			-1.0		66 D6 28 PARFFELD 5.5 CHOLARD-SHAR 2 0.14 CHOLARD-SHAR 5 5.5	:12	72.2 2	22
	48 08 18	C RENDOCINO	5.0	FERMONLE	26 C			.1-0		CHILANE - SHAR 8 8-6 TIMLANE - SHAR 8 8-6	.24	12-6	
	49 03 01	HOLLISTER	5.2	HOLAISTER	25 G	- 20	7.4		4.5	CHILANT-SHARLZ 11-7		21-0	;
				S P SO PACIFIC		.004		-1-0		SAN LUES DRESP SO	.019		
	50 07 21	CALIPATRIA	5.5	EL CENTRO	35 C		1.0			67 06 21 FAITBANKS, AK 5.4 COLLEGE 15 8	-04		
	50 01 24	CALIPATRIA	5.6	EL CENTRO	30 C	.033	4.3			67 12 10 N CALEF COAST 5.8 FERNOALE 32 C	.10		
	51 07 29	MALEERAY	5.0	HOLLESTER	34 C		1.1			TO DO 12 LYTLE CREEK S-4 WRIGHTWOOD 15 B CEDAR LPR NCH 18	-195		
	11 12 21	SAN CLEMENTE	1.1.1		117 6					CEDAR SPR DAR 18 DEVILS CANVON 19	.072		
		PETROLIA		FERNDALS	38 C					she effected to be	-135		
		INFERIAL			12 C	.045				Production 0 32	-022		
		Transmart				-015				LONA LINDA DA SANTA ANTA ANTA ANTA ANTA ANTA ANTA ANTA	.048		
		BAJA CALIF		EL CENTRO	49 E	1045	1.1			33 09 11 LONG BEACH 6.3 LONG BEACH 5 C	:2*	20.0	
		WATSONVILLE		HOLLISTER	20 C	.019	3.9		0.1	LAUGHTERN 25	.06	20.0	
							<i></i>		***	33 06 25 W MUVADA 6.1 5 F 30 PACIFIC 302 C			
		5 w NEVADA		HANTHONNE	54 C	-030				To GO OT PARAFIELD S. PASADERA 200			
,	55 09 04	SAN JOSE	·.·	SAN JOSE DASLAND	10 C	.007		2.8 4	1.5	34 12 30 MERICALL MER 4.5 EL CONTRO 44 C		13-5	
				HOLLESTER.	17	-048	4.5			LA SUB TERM SZE			-
				S # 50 PACIFIC		-011				35 10 31 HELENA 6.0 HELENA 7.50	-10	14-8	
,	55 10 21	WALNUT CREEK	5.4	SUISUN BAY BAG	21 6	-12				B7 03 25 COMMULA VAL 6. COLTON 94 C			
				OARLAND.	8	-023				C A SUB TEAM 147			

1476 18 10 04	EARTHQUAKE		STATION	0157A	ACE	400	VEL.		DUA.	
	TANGGERER AND		EL CÉNTRO	10					ML	
11 02 01	C WINDOCINO		L A SUB TERM	300	e		3.5	.* 0		
			EVACAA	107						
	C RENDOCINO	۰.	FERNDALE	47						
41 10 03	C RENDOCEND	*.*	EVALUALE		•		5.4	.90		
42 10 21	BORRESO VAL	8.5	EL CENTRO COLTON L A SUB TERM	172	¢		4.0	:::		
46 03 15	WALKER PASS	*-3	PASADENA L A SUB TERM	122	c					
47 04 10	MANUE	6.2	0.06.104	123	ε			.4.0		
48 12 04	DESERT HOT SPO	8.5	COLIDN PASADONA L A SUB TONN	112	¢			31		
51 10 04	C MENDOCIND	8+9	FERNDALE	21	٤		7.4	2.7 A 1.0 0		
54 03 19 54 11 12	SANTA ROSA MTS BAJA CALIF		EL CENTRO EL CENTRO	#0 150			2.5			
54 12 21	HUMBOLDE CO	**5	FERNDALE FERNDALE	20 40 40	٤	:2	31.4	14-1 A 14-2 A 8-4+0	11-0	
56 02 09	BAJA CALIF	6.8	EL CENTRO	122	¢		7.0	:15		
54 22 09	BAJA CALIF	8.1	EL CENTRO	122	ε		2.7	1.0.0		
56 10 11	C MEMOCINO	6+0	FERNDALE	121	с		1.3			
45 04 24	SEATTLE, WASH	8-5	SEATTLE OLYMPIA	13	6		17.0			
47 12 11	KOTNA, INDIA	4.3	ADVER.		с	.42	25.3			
68 04 09	BORREGO MTN	*.5	EL CENTRO SAN DEEGO		•			12.2.2	3.0	






"The 1964 earthquake was taken into account when designing the Valdez Marine Terminal. However, if you look at a satellite map of Port Valdez, you can see why the risk for a tsunami-like event would be lower where our facilities are, due to the angle of an incoming wave, as well as the depth of the water in front of the terminal. Additionally, our tanks are several hundred feet above sea level."

Kate Dugan, TAPS Spokesperson Left: caption: "A 2x6 plank driven through a ten-ply tire by 157 the '64 Good Friday tsunami"








Above: the map above shows two different locations for Valdez. The first, Old Valdez Shoup Bay Port Valdez New Valdez New

elevation and on more stable ground, to offer greater protection

161




from tsunamis

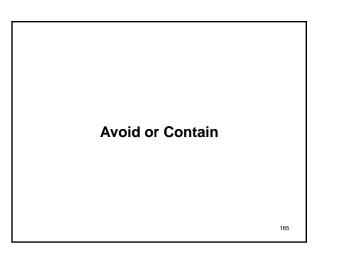
"...In an attempt to limit the size of possible oil spills, TAPS engineers have included a system of check and block valves so no more than 64,000 barrels of oil are likely to escape from any point in the system..."

Popular Mechanics, January 1974

RE: TAPS has 177 block valves, of which 96 are remotely controlled gate valves and 81 are automatic check valves, the latter to prevent back flow in case of line-pressure loss. In 1997, the APSC conducted extensive riskassessment to establish minimum acceptable performance standards for all mainline block valves. The threshold for repair is whether the amount of oil leaking through a valve seal is theoretically enough to add to the volume of oil that would spill from a 1-inch pipeline leak.

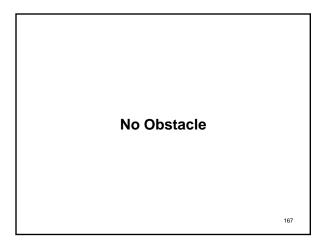
163





"...In spite of elaborately detailed contingency plans to staunch and clean up oil spills, pipeline leaks could do serious damage to vegetation and streams, and destroy important fish spawning grounds hundreds of miles downstream. Lin's IPT system is designed to avoid or contain the various hazards..."

Popular Mechanics, January 1974

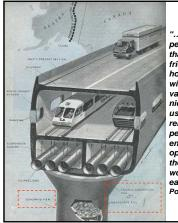




"...Permafrost is no obstacle to IPT construction because in its frozen state it provides solid, rock-like bearing. Fifty-foot pier holes would be sunk with rock-drilling rigs with 10-foot-diameter bits. When a hole is ready, the pier - a precast hollow concrete cylinder is lowered into place from a steel erection truss..."


Popular Mechanics, January 1974 <u>Left T&B</u>: caption: "Special drilling rigs such as that shown in the drawing (top) could be used to dig the holes required by the big piers. In soft ground, large-diameter holes can be drilled in a single operation, though this would not be the case in Alaska. Shaft shown in photograph (bottom) was cut with a 10-foot-diameter auger.

168



"...The pier would freeze to the permafrost, according to Lin, so that it would have support from friction as well as bearing. The hollow center would be filled with aggregate from the excavation. Special insulation techniques are unnecessary because the concrete pier would remain cool and not cause any permafrost degradation. Thick energy-absorbing pads of a neoprene-like material between the pier and overhead conduit would provide resiliency against earthquake shock..." Popular Mechanics, January 1974

169



Advantage: IPT

*"…Environmental advantages of the IPT elevated would include the following…" Popular Mechanics, January 1974* 

"...The concrete tube enclosing the pipelines would protect them from severe stresses caused by extreme temperature variations. The flowing oil generates heat and serves as a radiator, while the concrete tube acts as an insulator..." Popular Mechanics, January 1974

173



"...The concrete tube would tend to contain oil leakage and protect the pipe against possible sabotage. The concrete tube, elevated above ground, is not in contact with tundra and permafrost, thus solving the problem of heat transfer from the pipe to the ground. The 30-foot high tube would not interfere with caribou migration..." Popular Mechanics, January 1974

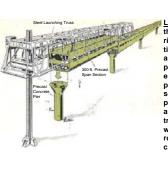
174



"...The use of bridge-launching techniques minimizes access road construction to that necessary to reach production plant stations. These stations could be situated in areas picked to minimize adverse environmental effects. This contrasts with the 92-foot right-of-way TAPS needs for a permanent roadway and room for construction..."

Popular Mechanics, January 1974

Above: caption: "The bridge-launching method the inventor proposed for his IPT system is seen in operation during the construction of a 175 river-spanning bridge in Italy"



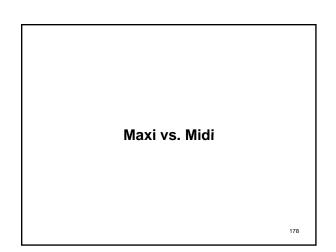
Left: caption: "A method similar to that used in launching bridges over rivers would be employed. A cantilevered steel truss moves forward as construction progresses, dropping piers into 50-foot holes and easing precast span sections into position. Both piers and span sections would be fabricated at plants located at 40-mile intervals along the route. The launching truss and the fabricating plants would be weatherproofed for yearround operation in Alaska's rugged climate."

176

"...By including all modes of transport, including passenger, freight, communication, power, oil, gas, water lines, a single artery would serve in place of the usual proliferation of pipes, lines and roads. The IPT tube is designed to accommodate future needs. Highway lanes, for example, could be changed to rapid transit..."

Popular Mechanics, January 1974

177



"...One of the questions Lin faces in designing IPT is just how much capacity - how many pipelines and how much roadway should the tube provide for?..." Popular Mechanics, January 1974

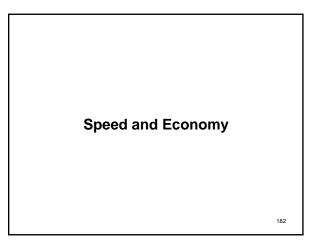
179



"...The 'maxi' version has a tube 40-feet wide and 33 in height. It's designed to hold six four-foot pipelines. It includes four traffic lanes, with two lanes exposed on the top of the tube, and two lanes enclosed inside. The lanes within the tube would provide all-weather transportation. The maxi version would be sufficient for many decades to come. But higher initial investment costs and conservationist's fears that it would overstimulate development have led Lin to concentrate on a lower-capacity 'midi' version..." 180 Popular Mechanics, January 1974 "...The midi will still have space to contain six pipes, but only two transit lines are provided for, and these run on top of the concrete tube. Snow and ice removal would be necessary. At first these two lanes would be used for highway transportation, then could be converted to electrified rail..." Popular Mechanics, January 1974 Left: caption: "Two levels of traffic would be accommodated in the 'Maxi' configuration of the Inegrated Pipeline Transportation system. Top-level highway could be converted to a second rail system. Nore modest version of the IPT is shown in crosssection."


181

183



"...The speed and economy of constructing IPT would be greatly enhanced by modern mass-production techniques used in concrete plants to manufacture segmental-type bridge components. These fabricating and construction plants - at 40-mile intervals along the route - would be covered to enable year-round operation. Using aggregates quarried nearby, each plant would precast the piers and the 300-foot tubular sections. From these fabrication centers, the manufactured components would be moved over the section of the IPT bridgeway already constructed and placed on piers by the cantilevered launching truss..." Popular Mechanics, January 1974 *"…Lin's estimate for building nearly 800 miles of a midiversion IPT comes to \$6 billion. The current TAPS cost is put at about \$3.5 billion…" Popular Mechanics, January 1974 RE: when all was said and done, TAPS cost \$7.7 billion to construct* 

Increasing Demand



186




"...This is all the more reason why the TAPS system should not be adopted, says Lin. 'If this outmoded proposal is carried out,' he warns, 'oil spill and other environmental degradation may stir up enough public opposition to prevent future needed pipelines. If the oil industry should win this battle, it will lose in the long run.'" Popular Mechanics, January 1974

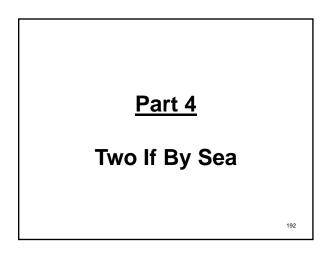


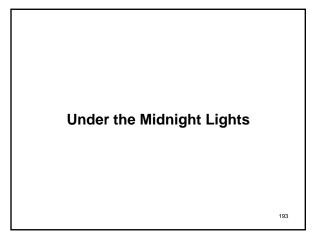
"You spend money on bombs, and in ten years they're out of date. You have to throw them away or destroy them. But you build bridges, they last forever."

XT. Lin RE: Lin's response to a reporter's question in 1987. Y.T. Lin's list of awards included the *National Medal of Science*, which POTUS *Ronald Reagan* presented to him in 1986 (above) - an occasion where the accomplished engineer startled the president by handing him a design for a proposed "Intercontinental Peace Bridge" across the *Bering* 189 *Strait.* 









"Down in bow's empty blackness, the sound of the ship crashing through the ice was like a thousand workmen hammering on the hull. Suddenly I <u>knew</u> that one of those massive chunks, big as a freight car, was going to tear through the two-inch steel plating. Quickly, I climbed up the rusty hold ladder. Topside, under the midnight northern lights, I leaned into the frigid Arctic wind on a catwalk sticking out from the bow. The ship's searchlights reflected off the ice far, far into the distance. As the vessel plowed forward, giant cracks, like black lightning, jagged forward in thousand-foot splits. The prow pushed down slabs of ruptured ice nine feet thick. These broke into garage-size chunks that flopped over onto their backs in slow motion - green, blue - even pink..." Popular Science, January 1970 RE: In 1969, four shipyards, an international team of maritime experts and three

RE: In 1969, four shipyards, an international team of maritime experts and three major oil companies pitted their considerable technical, creative and financial resources against the monolithic might of nature. Their goal: to take a tanker through the daunting, deadly *Northwest Passage*. The icebreaking tanker *SS Manhattan* was the Humble Oil Company's attempt to see if it might be profitable to move the newly discovered oil deposits on the *North Slope of Alaska* to the *East Coast by* plowing through the ice-clogged passage.

194



For five-hundred years, the Northwest Passage had tempted merchant adventurers with its promise of a seaway connecting the Atlantic and Pacific Ocean/s across the ice-choked top of North America. The first explorer to make it through did so in a three-year voyage in 1906. Though followed in succeeding decades by ice-breakers and nuclear submarines, turning the Passage into a commercial route remained only a dream.

Left: caption: "Gerard Mercator's late sixteenth-century map of the Arctic and surrounding lands records attempts by explorers Frobisher and Davis to find the Northwest Passage. It was believed an inland lake or rivers allowed passage across the American continent." <u>Right:</u> "Satellite photo shows the Northwest Passage winding its way from the Atlantic through the Canadian Arctic's achiegages. The Northwest Passage remained un-




The question of whether to export oil from *Prudhoe Bay* via pipeline or ship sparked a nationwide debate and in-spired the project leader; *Humble Oil and Refining Company* (a subsidiary of *Esso*), to develop a new kind of ship: the icebreaking oil tanker. Although no one could say what, exactly, an icebreaking tanker would look like, the oil men did know where to turn to find out; the designers at *Esso International* in NYC, Esso's brain trust for difficult projects. Built in 1962 by *Bethlehem Steel Co.* (for the *Niarchos Organizat-ion)*, the Manhattan possessed a unique, transitional structure that bridged an evolutionary moment in ship design. Developed during the change from empirical, experienced-based design to "first-principals" engineering aided by computers, the ship combined the daring size of the future with the conservative robustness of the 196



"When management asked us about icebreaking tankers, we answered that we can, presumably, build one and run an experiment. Three of us who had worked together at Bethlehem Steel knew the perfect vessel for the job: the SS Manhattan...The Manhattan was the only twin-screw tanker over 100,000 dwt in the world at the time. With 43,000 shaft hp it had considerably more horsepower per ton displacement than any other major merchant ship. Her short tank length gave a substantially more rigid structure than found in more modern designs, and her scantlings were so heavy - much more than one finds in tankers of similar size today - that the bottom plating, deck, and upper hull structures were of normalized, or heattreated, steel, which by nature has very favorable low-temperature characteristics."

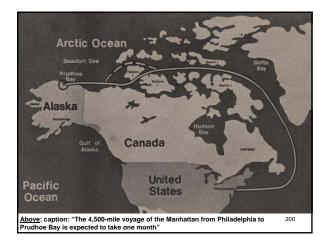
Bill Gray, Esso's Arctic Project Mgr. 19





"...I was aboard the SS Manhattan, 500 miles north of the Arctic Circle, plowing a furrow through icy Melville Sound. The Manhattan is that tanker converted by Humble Oil and Refining Co. into a gargantuan icebreaking oil carrier. It was on its maiden voyage - one guaranteed to make history. We were trying to break through the Northwest Passage..."

Popular Science, January 1970 <u>Above</u>: the largest ship ever to fly an American flag, the SS Manhattan busted its way north through heavy ice it the summer of 1969. If the Manhattan could prove its worth, *Humble Oil* envisioned the recently discovered *North Slope* 199 oil moving away from *Prudhoe Bay* in supertankers that would be even larger.



"...The crew of 54, plus 72 others, left Chester, Pa., on August 24 for a 5,628-mile journey never before attempted by a commercial vessel. If anything could make it, the Manhattan would. The ship is as long as three football fields, or the Empire State Building on its side, and big enough to carry two cans of beer for every adult American. The Manhattan weighs 150,000 tons - biggest ship in the U.S. merchant fleet and her turbines push with 43,000 shaft hp..." Popular Science, January 1970

RE: among others, *Humble Oil and Refining Co.* recruited scientists from the *Geophysical Institute of the University of Alaska Fairbanks* to measure the properties of sea ice the *SS Manhattan* crushed during the voyage.

201



"At a certain speed there was a maddening wah-wah-wahwah. We'd say, 'Go faster or go slower'"

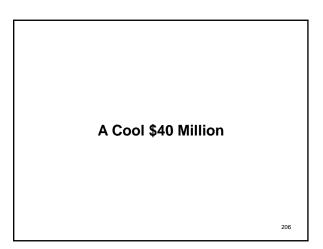
team, had to take a vow of secrecy lest other oil companies (not participating in the experimental voyage) benefit from the data obtained.

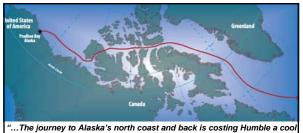
Merritt Helfferich RE: joining the SS Manhattan at Halifax, Nova Scotia, Helfferich (then 31yo) of the Geophysical Institute of the University of Alaska Fairbanks, joined the team of engineers and scientists when the ship's launch was delayed and academics among the make-shift team needed to return home to teach their fall classes. When the sea ice bashed a Doppler speed-tracking system (one of the few setbacks for the ice-strengthened tanker) Helfferich and other scientists on-board helped track the velocity of the Manhattan by throwing a block of wood to the ice and counting the seconds it took for the ship to pass the block. His main duties were to helicopter-out to ice in the Manhattan's path and test its thickness, saltiness and other features. He, as well as the others on the scientific





maiden voyage to open commercially the Northwest Passage. The world's first tanker-icebreaker - was specially outfitted and manned for this epic journey by Humble Oil & Refining Co. and the cooperation of the U.S. Coast Guard and the Canadian Dept. of Transport."





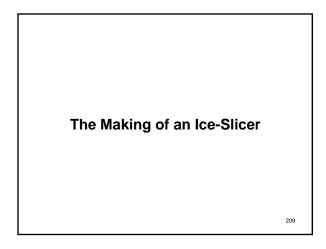
\$40 million. But the prize is worth it: oil, in quantities that compare with the output of the fields of Texas or the Middle East ...


Popular Science, January 1970 RE: after leaving Chester, Pa., on August 24<sup>th</sup> 1969 and reaching *Prudhoe Bay* and then *Point Barrow* by September 14<sup>th</sup> 1969, the SS *Manhattan* returned through the *Northwest Passage* to New York by November 12<sup>th</sup> 1969. Despite an iceberg puncturing part of the hull and being turned back by congested ice floes, the voyage of the SS Manhattan proved the possibility of moving oil year-round through the Northwest Passage round through the Northwest Passage. Above: caption: "Map of the route followed by the SS Manhattan" 207

"...The oil is on Alaska's hostile northern-most edge. The big problem is how to get it out. One possibility: pipelines across Alaska or Canada. Another: giant submarine tankers traveling under the ice. But the Alaskan pipeline would carry oil only to Alaska's south coast. A trans-Canadian line probably is too expensive. And designs for oil-toting subs are only now appearing on the drawing boards ... " Popular Science, January 1970

RE: in the late 1960s, Oil Industry executives were busy wondering how the rich deposits of crude oil in *Prudhoe Bay* could find its way to market. Thus, in 1968 a consortium of oil companies gambled that a <u>T</u>rans-<u>A</u>laska Pipeline (TAP) would prove more profitable, and practical, than ice breaking tankers. Before they were even issued permits for TAP, the consortium purchased 800 miles of fine-grain steel pipe from Japa manufacturers. The voyage of the SS Manhattan would determine if their gamble could/would pay dividends.

208





through the Northwest Passage without too much trouble (the cargo tanks would be full of sea water instead of oil this trip), then a fleet of ice-breaking tankers would be built - ships perhaps twice as big and powerful as the Manhattan... 210 Popular Science, January 1970


© J.M. Syken


In December 1968, a team from *Wartsila* approached *Esso* and offered to share everything they knew about icebreaking. It was an unusual offer since Wartsila was the world leader in icebreaking technology and had built 60% of the of the world's icebreaking fleet. When asked why, they answered, "Icebreaking is one of our main business lines. You don't know anything about it, and it'll give icebreaking a bad name if you mess it up." They joined the project and were with it from beginning to end. The experiment lasted twenty months from start to finish. Wartsila advised the project every step of the way; from vessel conversion to testing and finally to the modeling and design of future ships for *Northwest Passage* service.


211



designed for a vessel half again larger, so for conventional use she was overpowered. For Humble's Arctic gamble, though, she was the best thing around. But she needed a major conversion job to tackle those frozen waters. They sliced off the old prow and built a new one. It was not only an odd design for a tanker, but new for an icebreaker, too..." Popular Science, January 1970 Above: caption: "SS Manhattan (1962)"

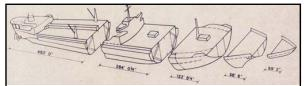








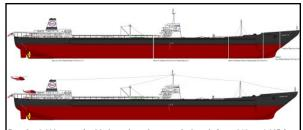
<u>Above</u>: to speed the conversion to a icebreaking tanker, the ship was dry docked at *Sun Shipbuilding and Dry Dock Company* and cut into four pieces. The 65-foot forward bow was stored at Sun, to be replaced by a new 125-foot icebreaking bow which was built in two sections. The forward section was built by *Bath Iron Works* and the after section was built by Sun. The forward section, including the No.1 cargo tank, was towed to *Newport News Shipbuilding and Dry Dock Company* where it was fitted with a heavy 1½" thick ice-belt to protect the sides of the ship from large floes of ice. The mid-ship section, which included the bridge, was towed to *Alabama Dry Dock and Shipbuilding Company* where an ice belt, made of steel, was also fitted. The stern section remained at Sun to be strengthened internally. While the hull work was being carried on, Sun Ship workers were installing additional quarters, laboratories 216




At the meeting point where two floes crash together, pressure ice forms rubbl that has been known to climb up a ship's side, tumble onto the deck, and force the ship under. The ice belt did in fact help save the vessel on the second voyage when the sloping sides caused the ice boulders to tumble back and away onto the floe. Other modifications included: adding a helideck; renewing the shafting with higher-strength materials; attaching a shearing coupling in the shafting to protect the low-pressure turbine rotor against the shock of ice loads: installing under water rudder guards and higher-strength propellers; building a double hull for the Water rudder guards and nigher-strength propellers; building a double hull for the machinery and steering gear rooms; reinforcing all machinery for stability and installing a special "liquid-phase" heating system that circulated heated oil to warm the deck machinery. Experience proved every modification necessary. <u>Above</u>: caption: "S.S. Manhattan's segmentation and Parcelling to Four Different Shipyards to Speed Construction." The segmentation of the Manhattan speeded the conversion. The 69-ft 2-in bow was built by Bath Iron Works. The 56-ft 6-in bow section was built at Sun Ship. The 122-ft 8/-in forward section was converted by Newport News Ship and the <sup>217</sup> 264-ft midsection was altered by Alabama Dry Dock. The stern remained at Sun Ship."





The most distinctive aspect of the SS Manhattan retrofit was the new bow A design never before seen, it still influences icebreaker design. Previously, all icebreaker bows had a straight slope of about 30 to 40 degrees off the horiz-ontal. The new bow, designed by *Commander Rod White* of the *U.S. Coast Guard* was completely different. Its fore part was sloped at 18-degrees, curving gently down to the bottom, where it was plumb. Another lasting innovation of the Manhattan was the forward shoulder; the place where the bow section met the parallel body of the ship. It was made several feet wider than the hull in order to cut a wide swath through the ice and reduce friction on the vessel (when adopted for later-generation icebreakers, the feature was called a "reamer.") This wrap-around reinforcement to the bow, though only 123-feet in length, took 218 nearly 3K-tons of stee




Despite 9,200-tons of added steel, an increase in length from 940 to 1,005-feet added dead-weight of 10K-tons, a widening of 23-feet and the angular beit on it sides changing the midbody cross-section, the Manhattan lost only about a quarter-knot in service speed. The shipyard bill was \$28 million (at a time when a standard 250K-dwt tanker built in Europe cost about \$20 million). A further \$28 million went to the rest of the experiment's costs (including about \$10 million paid to the owners so that the ship didn't have to be un-converted). Arco and British Petroleum kicked in a token \$2 million each, meaning Esso bore the lion's share (\$54 million) of the cost. <u>Above T&B</u>: caption: "When the hull sections were returned, Sun rejoined them, <sup>219</sup> sealed off most of the cargo tanks (used for ballast) and put the ship through river trials"









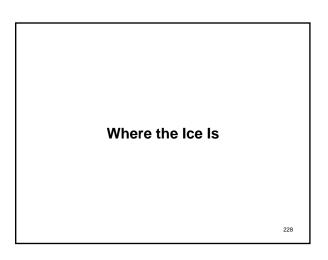







Above: caption: "ISS Manhattan Ready for Maiden Northwest Passage Voyage.' The seven-month for the seven is a seven seven the seven the seven se







"...Now, out in viscount weiving sound, the ship was behaving perfectly, battering through nine-foot-thick ice at a steady six knots (normal cruising speed is 16.5 knots). An ordinary icebreaker rises and falls with a rolling motion as it slides up on the ice and crashes down through it. But the Manhattan is so massive that it plows straight ahead..." 229 Popular Science, January 1970



The SS Manhattan's first trip gave her a place in exploration history. As much publicity event as discovery mission, the late summer voyage took 126 people on a thrilling 4,400-mile journey into one of the last frontiers. The adventure was closely followed on the front pages of every major newspaper, riveting readers with im-ages of ambitious man against inscrutable nature. It even made for a best-selling book, as a gasping world learned the particulars 230 of Arctic ice.


"...Until this point in the voyage, most of the ice had been only a year or so old, and new ice is relatively soft. Now though - on the 17th day out - a choice had to be made. Smack in the ship's path was Bank's Island, some 200 miles across. The tougher route was north of it, through M'Clure Strait into the Beaufort Sea, then southeast to Alaska's northern coast. That way was the polar cap - old ice, thick, tough, treacherous, including broken pieces of glaciers trapped in the pack for perhaps a century. Worse yet, for the past week winds had been blowing the pack into M'Clure Strait, compacting and compressing it, forming pressure ridges 50 feet thick..."

### Popular Science, January 1970

RE: first-year ice contains salt, is white in color and somewhat flexible. If it survives summer, it re-freezes in winter, losing salt and becoming more like freshwater ice; thicker and stronger with a greenish tint. Multi-year ice has a bluish hue and a vicious hardness. Polar pack ice can exceed 3-meters thick and roams about in vast floating plains miles across. Crashing into each other, the floes form huge rubble hills and undersea ridges that can reach 30meters deep.

231



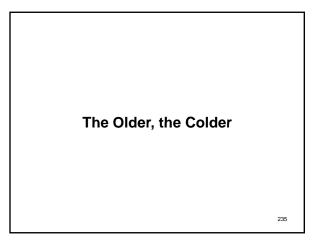




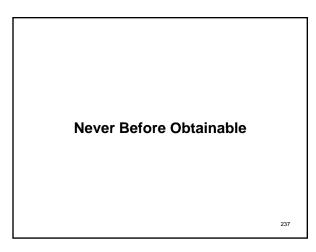
"...The southern route's ice, although thick, was new and soft. The smart thing, the economical thing, would be to head south. 'But this is a research trip,' said Captain Roger Steward as he checked ice reports. 'We're trying to find out what she can do. And that,' he said, pointing to a chart, 'Is where the ice is.' The decision: Northeast into the polar cap. We would start in the morning..." Popular Science, January 1970 Left: caption: "Bank's Island, North-

Territories - Topographical

236





"...Next morning, as the ship cautiously nosed into M'Clure Strait, Captain Steward set into action an involve survey system. Far ahead of the ship, 3,000 feet up, a Canadian DC-4 flew the route. Then it dropped exposed photo film onto the ice. The ship's helicopter picked it up and brought it aboard to be developed. Two main aerial survey devices were used: a laser unit and an infrared camera. The laser, aimed straight down, measured the profile or height of the ice to within a few inches. The infrared photos measured the amount of heat in the ice; the older the ice, the colder it is. Together, these readings indicated toughness..." Popular Science, January 1970





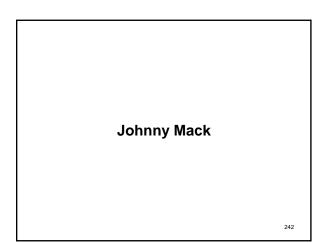
"....Meanwhile, a sophisticated navigation system was keeping track of the ship's speed and position in a region notorious for indistinct coastlines, over cast skies, useless compasses, and inaccurate charts. We use a method that produces navigational accuracies never before obtainable,' said Dr. Charles Baker, the Humble Oil scientist who developed it ... Popular Science, January 1970 238







Left: caption: "A technician checks some of the navigational equipment that will guide the SS Manhattan on its Northwest Passage voyage. Among the vast array of sophisticated equipment used in navigation will be special-purpose earth satellites placed in polar orbit under the U.S. Navy Navigation Satellite System program. Impulses from these satellites linked with those from sonar, accelerometer and gyro signals comprise the integrated system that will guide the ship."

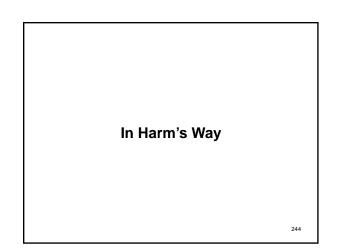




"...Meanwhile, a mile astern, the pudgy Canadian icebreaker John A. MacDonald followed in the Manhattan's wake like a cub trailing its mother. Unlike the Manhattan, 'Johnny Mack' shuddered and swayed and bumped and crunched just as you'd <u>expect</u> an icebreaker to do. She'll strike a 10-foot hunk of ice 50 feet across, rise up as though on an escalator, balance momentarily at the peak, then slide sidewise with a sickening roll, and charge on..." Popular Science, January 1970 Top: caption: "S.S. Manhattan and

<u>Top</u>: caption: "S.S. Manhattan and Canadian Ice Breaker John Mac-Donald" <u>Bottom</u>: caption: "CCGS John

Bottom: caption: "CCGS John A. MacDonald" 243






"...The big test lay just ahead. And the going was getting rough. Halfway through M'Clure Strait the mammoth ship slowed, sped up, slowed again. Then with a shudder it stopped, nose rammed against a pressure ridge 55 ft. thick. A picture of the hull being ripped apart crossed my mind..." Popular Science, January 1970 "...We bore down on a massive sheet of ice sixty feet thick and a mile across. The captain called for ten knots. The armored bow struck, and a plume of salt spray shot sixty feet into the air. Chunks of ice as big as bulls' heads soared in wide arcs like mortar shells. There was a deafening explosion as the great floe shattered; blocks the size of bungalows turned over and scraped along the ship with agonizing shrieks. Incredibly, the Manhattan trembled even less than a city sidewalk when a loaded truck passes..." RE: except from the account of National Geographic magazine's reporter aboard the SS Manhattan. Although half the voyage was through open water, most of the other half was spent breaking "rotten summer ice." However, there were enough moments of real difficulty for the ship to gather useful data.



"...Captain Steward, who was skippering an icebreaker for the first time, gave the order to go astern. The giant hesitated, then with immense labor eased her bulk backward - much to everyone's relief. Backing power is only about 60 percent of ahead power. She backed a thousand feet, then stopped. Ice floes had moved into her wake. Forward again. She struck the ridge at only two knots - there wasn't enough distance to build up more speed - but amazingly the ridge split. She was through..." Popular Science, January 1970


RE: to pass through heavy ice, an icebreaker rams, rides up and breaks through as the ship presses down (above L&R). Especially thick ice can stop a ship entirely, giving it two choices: heel and rock until working free, then back up, build up speed and try again or, like its wooden-hulled ancestors did; wait 247 until the wind changes and opens a space in the pack.



Between an Iceberg and a Hard Place

"...Suddenly she stopped again, this time halted by a steelhard polar ice 14 feet thick with a pressure ridge rising 20 feet above the surface. How far did it go? Guesses ranged from 30 to 50 feet. Again, the ship's momentum had not been great enough...The wind continued to press the ice against the Manhattan's sides. And there was no place for the slabs to go. They broke, then compressed against her. She backed again, about half her length, and slammed forward once more. For 12 hours she hacked and rammed, her turbines straining to drive her through..." Popular Science, January 1970

250



"...Finally, up on the bridge, Thomas C. Pullen, A Canadian expert in icebreaking and himself a ship's captain, radioed to the Johnny Mack: 'Would you mind nibbling at our quarters?' The little ship battered her way up alongside the huge Manhattan, breaking the ice there and easing the pressure on her sides. Then she re-broke the path astern of the ship. The Manhattan backed-up, got a running start, and crashed through. Later, divers found that one of Johnny Mack's propellers had been seriously damaged by her effort. Which means that the ships came darn close to getting stuck – maybe frozen there until summer..." Popular Science, January 1970



"....'We just don't have the power w need,' said expedition head Stanley Haas. Dutch ice-expert Bram Mook hoek commented: 'With much more power, along with certain hull modifications to reduce friction. I believe the ship could easily go anywhere in the world.' But on that first trip the power plant wasn't quite robust enough. Six times the ship got stuck, and each time the little Canadian icebreaker came to her rescue (later it was decided that when more Manhattan's are built, they will have considerably more power, and that icebreaker support - probably standby ships along the route - will be necessary)..."

Popular Science, January 1970 Left: caption: "The S.S. Manhattar breaks through Arctic ice floes 253 during her historic voyage"



"We couldn't have made the passage without the help of our icebreaker escorts, the U.S. Coast Guard's 'Wind' class vessels and particularly the Canadian John A. MacDonald. At times, when the ship was stuck in pressure ice, the only way to get out was to have them cut a path around her." Bill Gray, Esso's Arctic Project Mgr. Left: caption: "Northwind, ca. 1955,

Left: caption: "Northwind, ca. 1955, a good example of the Wind class before they were painted red and had their teeth removed"

254

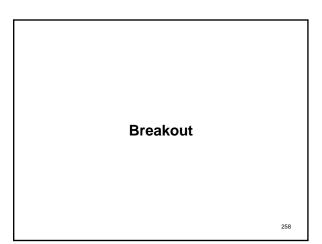
256



"Retreat, hell! We're not retreating, we're just advancing in a different direction!" General Oliver Smith, USMC RE: in November 1950, eight Chinese divisions engaged the 1st Marine Division and other U.N. forces. Surrounded at the Chosin Reservoir, Smith directed the breakout and subsequent 70-mile march to the seaport of Hungnam.

"...Finally, two days later, red-eyed and weary, Captain Steward decided to turn the ship around and head southwest. So, again with Johnny Mack's help, the mammoth Manhattan made a two-mile-wide U-turn and backtracked out of M'Clure Sound. Now, if she could only ram through the much narrower Prince of Wales Strait, she could sail the rest of the way through new, softer ice and open water along the Alaskan coast. Just as the ship had success in sight, an enormous pressure ridge - a 40-foot-thick slab surrounded by iron-tough ice a dozen feet thick - loomed ahead. And for the last time the ship shuddered to a stop, not quite able to push through..."

Popular Science, January 1970





"...Then T. Darrah Moore, a company representative, came up with the idea of temporarily shutting off all auxiliary machinery on board. This, he figured would put all the ship's power on the two propeller shafts. The ship backed half its length. Then the crew turned off non-essential lights, heating units, water-distillation plants. The extra steam to the turbines, they calculated later, added about 7,000 hp to the normal 43,000. It worked. She pushed through the last ice ridge and 10 minutes later broke into open water..." Popular Science, January 1970

259

"...The Northwest Passage's defenses - 800 miles of frozen sea - had been breached. Captain Steward celebrated by ordering champagne for all hands. The Manhattan put into Pt. Barrow on her 28th day out, then headed back over the same route. Four weeks of tests in Melville sound followed, and seven weeks later the conqueror of the Northwest Passage docked in New York."

Popular Science, January 1970 RE: the SS Manhattan returned to NYC on October 30<sup>th</sup> 1969, carrying only a symbolic barrel of oil. She retained her distinct prow and resumed reg-ular tanker service until 1987. On July 15<sup>th</sup> 1987, she was driven aground at Yosu, South Korea during the passage of typhoon *Thelma*. She was re-floated on July 27<sup>th</sup> 1987 and sold to Hong Kong interests then re-sold to Chinese breakers. She left Yosu in tow on September 1<sup>st</sup> 1987 and arrived at the breakers yard on September 1<sup>st</sup> 1987 and arrived at the breakers yard on September 6<sup>th</sup> 1987. The voyage of the SS Man-hattan, though plagued with difficulties, proved the possibility of moving oil year-round through the *Northwest Passage*.

260

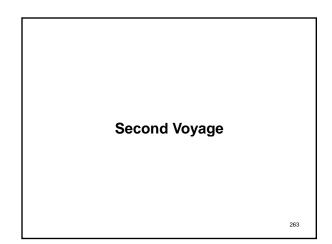
"The idea of using an icebreaking tanker to ship crude oil from Alaska's North Slope to the 'Lower 48' has been 'suspended' by the Humble Oil & Refining Co. In making the announcement, company officials said that a proposed trans-Alaska pipeline appears to be a more commercially feasible way to move the oil. Transportation has been the main stumbling block to the exploitation of the Alaska oil discovery made back in '68..." Popular Mechanics, January 1971


261



"...In 1969, the Manhattan, a 115,000-ton, icebreaking tanker, made an historic voyage through the Northwest Passage to the North Slope. Though battered, the big ship returned to an East Coast port with a symbolic barrel of oil. The experiment cost about \$30 million."

Popular Mechanics, January 1971 Left: official maiden voyage patch






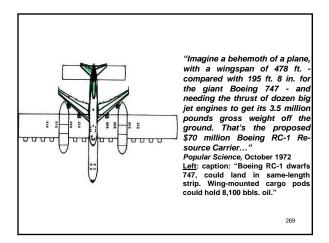
"As things worked out, the pipeline has proven to be a better solution economically, but not by much. Tankers would require such high power that they would have burned two to three percent of their cargo as fuel on the voyage; the pipeline consumes virtually none of its cargo, which becomes a big difference as the price of oil rises...The best thing about the experiment was that we showed conclusively that it would be tech-nically and economically feasible to do year-round marine transportation in tankers through the Northwest Passage. Commentators at the time, and even today, consider the experiment a failure. But it wasn't a failure at all The Manhattan was not intended to transport oil from the North Slope, nor to serve as a prototype tanker for that service. The whole experiment was one great, big model test. We needed to study the behavior of a ship that was perhaps 15 times bigger than any icebreaker ever built. And, as a big model test, it was a success. She did exactly what she was supposed to do."

### Bill Gray, Esso's Arctic Project Manager

RE: the reason the fleet Arctic tankers were never built was not experimental failure but, rather, the project's sponsors saw the Manhattan Experiment as a backup plan only, to be activated in the event TAPS was not approved/built. From an energy efficiency perspective, shipping by tanker is more efficient than TAPS. Transporting oil over the ocean has an estimated energy intensity between 60 and 100 BTU/ton-m, as compared to TAPS' 280 BTU/ton-m.









"...Nicknamed the 'Brute Lifter,' it would have 10 times the cargo-carrying capability of the 747F, which can handle greater loads than any other freighter now flying. The RC-1 would handle a payload of up to 2.3 million pounds (such as 8,100 barrels of oil) in its two wing-mounted detachable cargo pods..."

Popular Science, October 1972

RE: because of its large size and cargo carrying capacity, the aircraft was nicknamed the "Brute Lifter" and/or "Flying Pipeline." Each aircraft was expected to cost \$70 million (in 1972 USD).

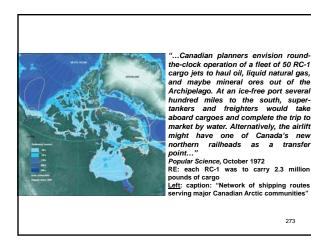
Above: caption: "An artist's conception of the Boeing RC-1 trans- 270 port aircraft"

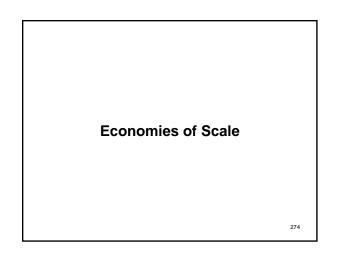
"...Boeing's 'Flying Pipeline' is one answer to the problem of how to get all that recently discovered oil and natural gas out of the Arctic and down to fuel-hungry markets. Working closely with Boeing on this concept is Canada's Great Plains Project, Prime Minister Trudeau's think tank for development of his nation's resource-rich Far North. One of Canada's more promising resource areas is the Arctic Archipelago. But running pipelines underwater among these frozen islands probably isn't feasible; and the hostile environment pretty much rules out surface transportation..."

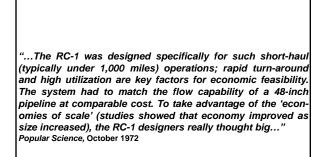
## Popular Science, October 1972

RE: the Boeing RC-1 (for "Resource Carrier") was a joint development project of Boeing and the *Great Plains Project*, a think tank created by the Canadian government under Prime Minister *Pierre Trudeau* to develop the vast country's Far North. Of particular interest was extracting oil, natural gas and mineral ores from the *Arctic Archipelago* (the building of pipelines and/or roads between these frozen islands to transport these natural resources to an ice-free port or rail head was deemed unfeasible). 271










275



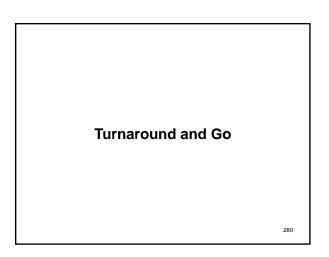
Popular Science, October 1972 <u>Above</u>: caption: "On November 2, 1947, eccentric airplane designer Howard Hughes performed the maiden flight of the Spruce Goose (a/k/a H-4 Hercules), the largest fixed-wing aircraft ever built"





"...Twelve Pratt & Whitney JT9D turbofans, similar to those of the 747, will push the RC-1 at a cruising speed of about 450 mph - fast enough for the short, 500-to-1000-mile hauls planned for this plane. By limiting the airspeed to Mach 0.65, the designers eliminated a sweptback wing and permitted a straight and relatively thick airfoil, rectangular in shape. This configuration is most efficient for supporting the loads of engines and cargo pods. Landing gear can be distributed laterally in a straight line..."

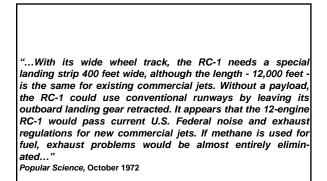
279



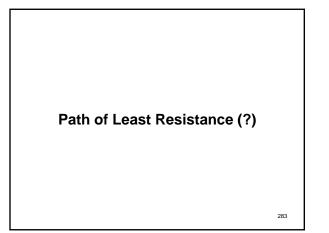
"...Adaptable to a wide variety of cargo, each of the two externally carried pods can hold over 500 tons of payload. They are designed to accommodate the cross-section of four standard eight-by-eight-foot cargo containers; each pod is 26 feet in diameter and 150 feet long (for comparison: the Boeing 707 fuselage is 12 ft. four in. wide and 145 ft. six in. long). These detachable cargo pods, handled at the system's terminals by special transporters on rails, could be removed and replaced in just minutes for the required rapid turnaround. Other cargo could be carried in the cavernous fuselage..."

Popular Science, October 1972

281



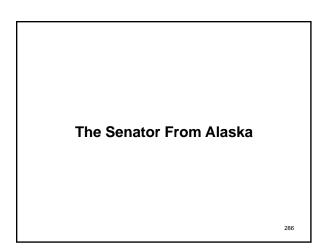
284



"...The 'Flying Pipeline' looks like a promising way of getting much-needed fossil fuels and other natural resources to market - with minimal ecological impact. In the Arctic, surface modes of moving resources have to fight hostile environment - and environmental activists - almost every inch of the way. Canadian government and industry officials are therefore giving Boeing's RC-1 genuinely serious consideration. With construction of the Trans-Alaska pipeline delayed for three years now, maybe their U.S. counterparts should, too." Popular Science, October 1972

Part 6

# **Touch the Earth Gently**



"It would be easy to brush off as biased anything an Alaskan had to say in favor of the trans-Alaskan pipeline proposal. There is no question that the development of the North Slope oil fields is important to the State, primarily in terms of economic development. In 1970 the oil industry contributed some \$50 million in payrolls to the Alaskan economy, and provided approximately 5,000 jobs. Beginning the pipeline next year should increase that substantially. The Interior Department estimates that by 1976, at the height of the pipeline construction period, the oil industry will generate some \$400 million in personal income and create something like 30,000 jobs..."

Mike Gravel (D) - U.S. Senator for Alaska (January 1973)

287


285



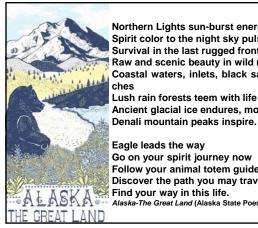
"...We need the jobs for Alaskans and we need the new Alaskans that the jobs will bring north. Alaska needs the jobs for a prosperous and stable economy in the state. As an Alaskan, these things might temper my judgment on the wisdom of a line carrying two million barrels of oil every day from Prudhoe Bay in the Arctic to Valdez on the Gulf of Alaska. But overriding my economic self-interest is my concern for the Alaska environment, a concern shared by all Alaskans..."

uary 1973) RE: Gravel – a graduate from of *Columbia University*, moved to Alaska in the late 1950s, becoming a real estate developer and entering politics. He served in the Alaska House of Representatives from 1963 to 1966 and was elected to the U.S. Senate in 1968. He played a crucial role in getting Congressional approval for TAPS and was re-elected to the Senate in <sub>288</sub> 1974. He served in the Senate until 1980.






nesting grounds each spring, or salmon making their yearly trip upriver could be insensitive to the beauty and delicate balance of nature in the 'Great Land.' I have always believed we possess the technological expertise and skill to build a safe pipeline ... 290 Mike Gravel (D) - U.S. Senator for Alaska (January 1973)

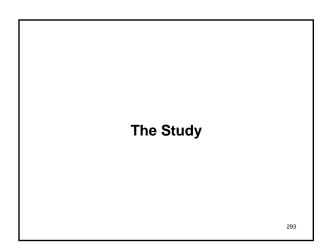


Northern Lights sun-burst energy Spirit color to the night sky pulsating Survival in the last rugged frontier Raw and scenic beauty in wild rivers, Coastal waters, inlets, black sand bea-

Ancient glacial ice endures, moves Denali mountain peaks inspire.


Go on your spirit journey now Follow your animal totem guide Discover the path you may travel Find your way in this life. Alaska-The Great Land (Alaska State Poem)





"...After carefully weighing the evidence of the Department of the Interior's six-volume study on the pipeline, I am certain of it. The study itself is the most extensive ever undertaken to determine the effect of man on nature. Its conclusions are that little, if any, lasting damage will be done to the environment. Moreover, it makes mandatory certain standards that contractors must follow. These standards guarantee environmental protection ... " Mike Gravel (D) - U.S. Senator for Alaska (January 1973)

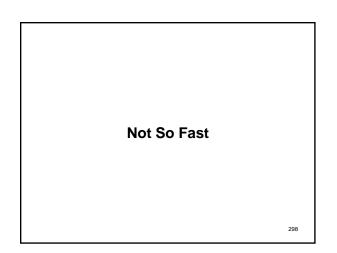
RE: the construction of TAPS would usher in many consequences - both good and bad. Millions of barrels of oil were made available for consumption at a time when they were desperately needed. Many believed, however, that this short-term gain could easily overshadow the environ-mental harm that could/would be caused by hundreds of miles of pipeline passing through a pristine, but harsh, wilderness. TAPS flows through natural biomes, upsets animal trails and/or migration routes and carries with it the potential of a catastrophic leak or spill that could, potentially destroy fragile habitats. 294





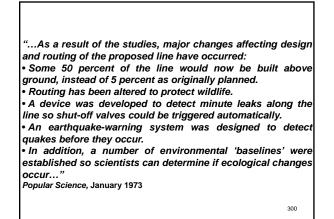
Furbearers were also shown to be mildly affected by TAPS. Trapping was a large portion of the area's economy and the scientists wanted to be certain that the obstructions would not upset the trade. The experiments concluded that the only negative influence was that in some places, the woodland ground cover was destroyed and did not grow back to the previous extent. However, the dens and lairs of the furbearing animals were only very mildly disturbed (since most of their locations did not conflict with the pipeline's route). Overall, the furbearers did not suffer significantly due to the presence of the pipeline - and neither would the trapping trade.

297

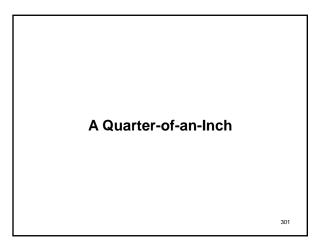


"...The impact studies were initiated after a 1970 injunction won by environmentalists blocked the project. The federal court ruled that the Department of the Interior, which had given the go-ahead for construction, had failed to demonstrate the pipeline's potential impact on the state's ecology..."

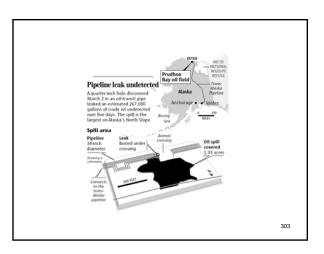
Popular Science, January 1973



302



"A bubbling sound helped workers pinpoint a leak in a pipeline that allowed thousands of gallons of crude oil to spill onto the frozen tundra in Alaska's Prudhoe Bay...The breach was discovered at 1:40 a.m. Sunday inside a low-lying section of the 34-inch transit line, which leads to the trans-Alaska oil pipeline. The section where the leak occurred is covered by gravel to let caribou pass...The source of the leak was found after enough snow had been removed from the site. The spill, discovered Thursday by a BP operator, prompted the company to shut down the processing plant, depressurize the line and block off both ends, but workers Sunday found that oil is still dripping from the breach..." Associated Press, March 8<sup>th</sup> 2006



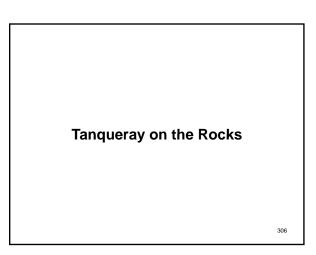


"...'It's like putting a straw in soft drink and a finger on the straw. The fluid stays in the straw,' said Matt Carr, onsite coordinator for federal Environmental Protection Agency. 'Of course it's not a perfect seal. There's a little bit of dripping, but it's not a huge active leak'...As of Sunday afternoon, crews had recovered 1,097 barrels - or more than 46,074 gallons - of crude and snowmelt.

snowmelt. Associated Press, March 8<sup>th</sup> 2006

304

"...The amount spilled is far greater than BP and government officials are saying, according to oil industry critic Chuck Hamel. Hamel, of Alexandria, Va., said he learned from onsite personnel that the spill volume is closer to 798,000 gallons, which would make it the second largest oil spill in Alaska, second only to the 1989 Exxon Valdez spill of eleven million gallons in Prince William Sound..." Associated Press, March 8<sup>th</sup> 2006

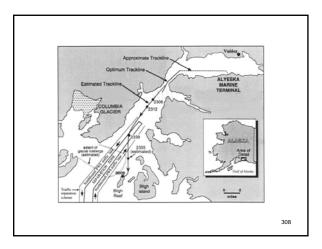





"Forget the drunken skipper fable. As to Captain Joe Hazelwood, he was below decks, sleeping off his bender. At the helm, the third mate never would have collided with Bligh Reef had he looked at his RAYCAS radar. But the radar was not turned on. In fact, the tanker's radar was left broken and disabled for more than a year before the disaster, and Exxon management knew it. It was, in Exxon's view, just too expensive to fix and operate."

307


Greg Palast, Reporter (2008) Left: caption: "Map showing spread of oil from Exxon Valdez accident" Right: caption: "Exxon Valdez spilling oil into the waters of Prince William Sound. She is leaking oil and about to face a storm."



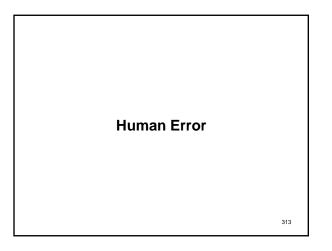




Left: the 1989 Exxon Valdez oil spill is the most well-known TAPS-associated natural disaster. The oil tanker ran into a reef in *Prince William Sound* and spilled over 250K barrels of oil. This single accident accounts for over 75% of all oil spilled by TAPS. The spill was not the fault of the pipeline but, rather, of a negligent captain who ran his tanker aground. In fact, four our out of the top five oil spills by TAPS are spills from oil tankers. The disaster resulted in the International Maritime Organization introducing comprehensive marine pollution prevention rules (MARPOL) through various convent-ions. The rules were ratified by member countries and, under International Ship Management rules, the ships are being operated with a common obj-ective of: "Safer Ships and <sub>310</sub> Cleaner Oceans."

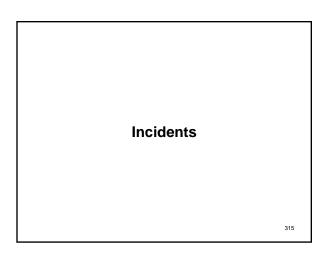


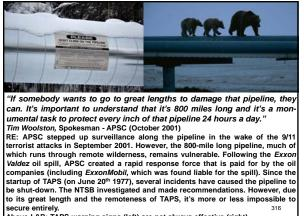





"Alaska oil pipeline workers failed to follow procedures they had practiced for 10 weeks, leading to an explosion and fire that shut the pipeline this month, House investigators reported Tuesday. The House Interior Committee investigators said the July 8th explosion that killed one worker was caused by allowing oil to go through a pumping unit that was being repaired at the time. The oil rushed through an unsecured hatch into a pump building, where it ignited, the investigators said. The Interior Department had found earlier that human error caused the incident near Fairbanks and that the pipeline was not damaged. The department allowed the oil flow through the 798-mile pipeline to resume Monday...Repairs to the pump station will cost \$20 million to \$50 million and take six months to a year...The investigators said the incident could have been avoided if pipeline workers had followed the required maintenance procedures. But they recommended that electric sensors be installed to indicate automatically to personnel when repairs are being done...According to the report, the controller in Valdez heard the super visor say, 'We have a fire. We've had a hell of an explosion.' Within eight minutes the flow of oil through the pipeline was stopped...."

Harald Journal, July 20<sup>th</sup> 1977 Herald Journal, July 20<sup>th</sup> 1977 RE: an explosion on July 8<sup>th</sup> 1977 at *Pump Station 8* (PS8) killed one worker, injured five others and destroyed the pump station. An investigative committee determined the cause was workers not following the proper procedures, causing crude oil to flow into a 314 pump under repair, at the time.





Above L&R: TAPS warning signs (left) are not always effective (right)







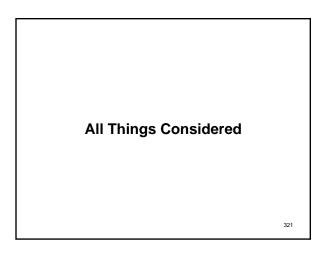
Officear

"Our priority is that no oil migrates from the site to the Tolovana River a mile away"

Brad Hahn, Alaska Department of Environmental Conservation

RE: A helicopter spotted the leak close to the pipeline's midpoint, about 50 miles north of Fairbanks. The oil covered two acres of ground in an area of tundra and spruce. As part of the clean-up effort, crews dug ditches and deep holes to capture the oil, which was then vacuumed into tanker trucks and transferred to storage tanks (approximately 80K gallons were collected). In the aftermath, APSC officials stated that people had shot at the pipeline more than 50 times 319 previously, but never caused enough damage to produce a spill.

All of the "Top-Ten" worst oil leaks from TAPS took place before 1990. After the Exxon Valdez disaster, governmental regulations were in creased out of environmental concern. The qualifications for oil tanker navigators were raised and escort vessels are now required to guide the tankers in Prince William Sound. The alarm system on the pipeline itself has been modernized to detect leaks quickly. The line volume balance system measures the total oil that goes into the pipe versus the total oil coming out of the pipe to determine if there are small, slow leaks within the pipe. A transient volume balance system was added in 1998 and uses complex computer models to determine the theoretical pressure at differ ent places in the pipe and compares it to the actual readings. One of the biggest concerns when the pipeline was built was the advancement of glaciers (no glaciers along the TAPS corridor have advanced since the pipeline was completed). However, there is concern as to whether or not their melting due to global climate change could/would cause the ground to soften and create problems for the integrity of the pipeline. Of course the risk of sabotage due to terrorism is an on-going concern as well. All told, TAPS has proven to be a model for sustainable development - designed with economic efficiency as well as environmental impacts in mind. 320

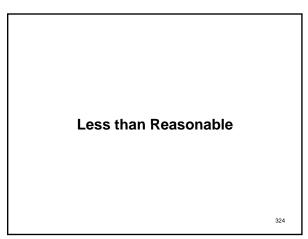


"...Provision is made for pollution control in all forms. The pipeline contractor will have to provide buffer strips one-half mile wide from wildlife areas, parks, historic sites, national landmarks, recreation areas. Fish and wildlife protection is contractually covered, and the restoration of any disturbed areas is required. The pipeline itself will be designed to withstand anything but the most severe earthquake. And damage from such a catastrophe will be minimal, since the design requires remotely controlled shut-off valves at all pump stations. In areas of terrestrial instability, a network of ground motion detectors will be installed and coordinated with a fast moving shut-down system..."

Mike Gravel (D) - U.S. Senator for Alaska (January 1973)

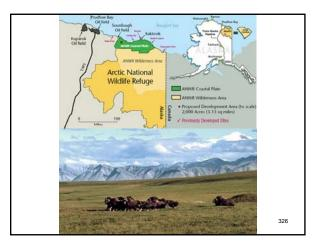
322

"...But there are other considerations as well. Our diminishing domestic supply of petroleum, and the uncertain future of our traditional domestic supplies, make it foolish to ignore the reserves estimated at between 10 and 16 billion barrels of oil on the North Slope ... ? Mike Gravel (D) - U.S. Senator for Alaska (January 1973) RE: although TAPS had some negative environmental effects, it was less "ecodisruptive" than the alternative method of transporting North Slope Alaskan oil by land (i.e. roads). If a system of roads were built to transport the oil, road pollutants would cause plants to be more susceptible to pest attacks. Nitrogen oxide, a common pollutant from road traffic, causes forest "dieback." A series of roads to Prudhoe Bay would also open the door for further resource extraction and development/exploitation. TAPS only transports oil. Consequently, it safeguards against the removal of metals, agricultural products and other natural resources that could be developed. The "Great Land" can be preserved because the oil is trans ported without transport roads thus, TAPS does not encourage and/or facilitate further extraction of other natural resources.



"...Finally, since time is of the essence, speculation as to the practicality of a trans-Canada line is less than reasonable. Not only has opposition been voiced by Canadian conservationists, but there are indications that it is not practical at this time. Atlantic-Richfield recently said that after researching the feasibility of such a project they did not consider it a 'viable alternative' to the trans-Alaska route, and announced their withdrawal from a group studying its potential. The proposed trans-Alaska pipeline will be the cheapest, fastest, and, most importantly, an ecologically safe way to exploit Alaska's wast petroleum reserves."

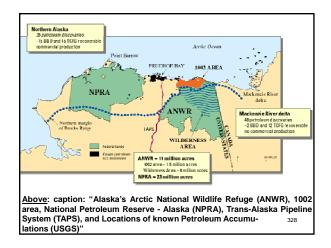
Way to exploit hasks as such periodian reserves. Mike Gravel (D) - U.S. Senator for Alaska (January 1973) RE: an alternative to TAPS lay to the east; through the *Trans-Canada Corridor*. Whether by rail or pipeline, this route would go through the heart of the <u>Arctic</u> Mational <u>Wildlife</u> <u>Refuge</u> (ANWR) – a key habitat for the endangered musk oxen population in Alaska (estimated at +/1K). This limited population requires help to survive. No doubt roads and/or rail lines through the natural habitat of migrating animals would have had negative consequences, to say the least (approximately 200 moose are killed by trains and over 700 are killed by road traffic annually). Interestingly, musk oxen have now been spotted well west of *Prudhoe Bay*, meaning they have been able to cross under TAPS (at established crossing points in the line) undisturbed.



"It's a defensive effort. It has been since 1980 and it will continue probably until such time as the industry either decides it's a losing proposition or technology comes along to take the pressure off going into the Arctic refuge. The state of Alaska has constantly tried to open the refuge and they've failed. We are bound and determined to maintain the status quo out there."

Jack Hession, Sierra Club's Alaska Representative

RE: there are few large-producing oil fields left to be exploited in the United States. USGS officials believe the best prospect lies 60 miles due east of *Prudhoe* Bay, in ANWR - a federally protected wilderness area. Speculation about the amount of oil in the ground varies considerably. Proponents say the site holds 16 billion barrels while opponents claim the number is closer to three billion barrels (U.S. Government officials estimate ten billion barrels). According to an *Energy Information Administration* (EIA) forecast, oil supplies flowing from the refuge (at peak production, in the year 2025) would reduce America's dependence on foreign oil from 70% to 66%. POTUS George W. Bush tried unsuccessfully (due to heavy lawmaker opposition) to commence drilling in ANWR on two occasion during his term/s in office. However, many Alaskans are in favor of drilling in ANWR considering the fact that since 1982, oil revenues have generated annual dividends for state residents.



"There are many Alaskans who were pleased with the decision made by the U.S. Court of Appeals in further delaying the construction of the pipeline...Senator Mike Gravel stretches the truth when he states '...the court case will be valuable in the long run, for it will put to rest, once and for all, the argument that the line will harm the environment.' This argument will never be put to rest because, if the line is built, there will be other damage; pipeline ruptures, faulty controls, and other human error that will cause accidents, ultimately hurting the environment."

Art Fox, Anchorage, Alaska (April 1973)



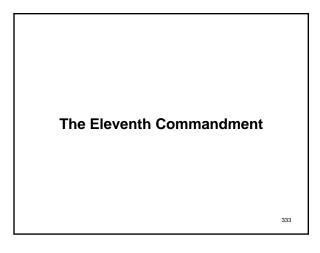
332

"I have written about 3,000 letters and articles opposing the Trans-Alaska pipeline, testified in Washington, and done a critical analysis of the final environmental-impact statement to the chairman of the Subcommittee on Public Lands. I still maintain that the Trans-Alaska pipeline will rival Vietnam and Watergate for the disillusionment it will cause the American people in the coming years. Let's face it, we opened another can of worms."

Kenneth Quade, Pembine, Wisconsin (July 1977)

331

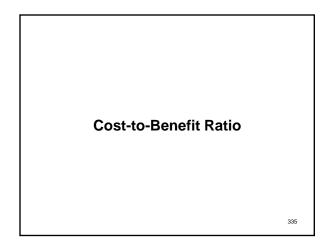
"I know you'd find lots of Alaskans who thought that that was the beginning of the state standing on its own feet and finding its destiny and being able to pay for its own future. I think you'd find an equal number who would think something very special was lost when Alaska put all its eggs in one basket." Howard Weaver, Anchorage Daily News reporter (1972-1976) RE: the building of TAPS provoked intense feelings among Alaskans. Most of the state's residents were either strongly for or strongly against the project, with few in between.





"It's the 11th Commandment. There were only 10. The 11th Commandment is, we've got to build that pipeline, and it was good. It's good for America. It's good for the companies. It's good for the people. It's done right." Walter J. Hickel (R), Governor of

Alaska (1966-1969) RE: at the forefront of pro-development forces was Governor *W.J. Hickel*, arguing that TAPS would bring Alaska much needed revenue to build proper roads, schools and provide descent health care, all of which were lacking in the 49th 334 State.



"There's no such thing as a free lunch. There are always some problems. There's always some price to pay for it. But the price was cheap and the benefit was great." Chancy Croft (D), Alaska State Senator

338



"The wealth generated by Prudhoe Bay and the other fields on the North Slope since 1977 is worth more than all the fish ever caught, all the furs ever trapped, all the trees chopped down; throw in all the copper, whalebone, natural gas, tin, silver, platinum, and anything else ever extracted from Alaska too. The balance sheet of Alaskan history is simple: One Prudhoe Bay is worth more in real dollars than everything that has been dug out, cut down, caught or killed in Alaska since the beginning of time." Terrence Cole, Alaska Historian

<section-header><section-header><section-header><section-header><section-header><section-header><section-header><section-header><section-header><section-header><section-header><page-footer><page-footer><page-footer>

"That thing cut through indigenous land a long ways. That can't help but have an impact directly on life, on hunting, on anything. Then on the other hand during those years we had a lot of poverty, you know, for Alaskan Native people in particular. All of this is a result - the pipeline is the final thing that happened. And so it's kind of like the final symbol. And that symbol itself, that tangible thing, that pipe that runs through the land is the thing that we have to learn to live with." Diane Benson, Tlingit (Native Alaskan Tribe)

RE: more than any other group, Alaska's native peoples stood to lose the most from TAPS. For years, they had tried unsuccessfully to make a claim to land that was in the hands of both the state and federal govern-ments. The discovery of oil in 1968 changed the dynamics of the situation in their favor. Yet, despite the money, land and political power gained, something precious to their ancient way of life was gone forever, and they knew it.

<image><image>

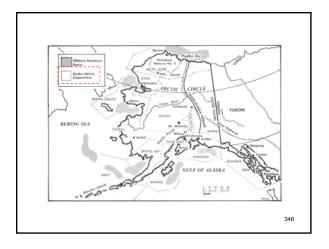
"We learn from Alaska that all Americans share in the ownership of its incomparable resources, its wildlife, its irreplaceable beauty, its wilderness. And that what happens in the future will depend on the American people as they raise their voices and express their interest in saving the best of Alaska for future generations, our grandchildren. We as American citizens are in control. We can dictate to our Congress, by expressing our views, becoming active in this controversy. This is our obligation as American citizens." Stewart Brandborg, Director - Wilderness Society RE: for many (especially environmentalists), Taps was symbolic of a lost wilderness. The damage was not only physical, but also affected the collective psyche of Americans. After all, Alaska was "The Last Frontier" the last great American wilderness. While unsuccessful in stopping the

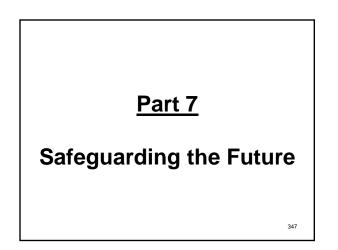
collective psyche of Americans. After all, Alaska was "The Last Frontier" the last great American wilderness. While unsuccessful in stopping the construction of TAPS, environmental activists did make oil company executives more environmentally conscious. Ultimately, what emerged was a safer, cleaner, more ecologically conscious TAPS. 342





"...Much of Alaska's 586,000 square miles of land also is undergoing change of ownership. When Alaska became a state in 1959, more than 99 per cent of the land was owned by the federal government. Today the government is in the midst of a complicated process of turning some land over to the residents of the state and setting aside other lands for preservation as national parks or monuments, national forests, wildlife refuges, scenic reserves or for other purposes. Under the Alaska Native Claims Settlement Act, passed by Congress five years ago, 40 million acres are to be turned over to the state's Eskimos, Aleuts and Indians; up to 80 million additional acres will be set aside in the national interest. This process is to be completed by December 1978, and a myriad of difficult questions remain to be decided..." CQ Press, December 17<sup>th</sup> 1976



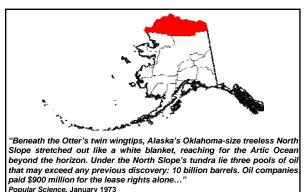




"On May 2, 1967, a DC-3 with half dozen of us on board flew through the mountains of the Brooks Range directly over Anaktuvuk Pass. As I looked over the long gradual ramp of the North Slope, where the continental divide slowly merges with the Artic Ocean, a vision hit me, or call it intuition. I saw an ocean of oil. 'There's 40 billion barrels of oil down there,' I said."

Walter J. Hickel (R), Governor of Alaska (1966-1969)

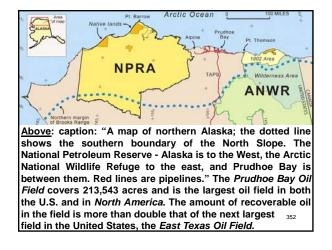
RE: in 1966 W.J. Hickel, a millionaire real estate developer and entrepreneur, ran for Governor of Alaska on the Republican ticket. Much to everyone's surprise, he won by a narrow margin of just eighty votes. A novice politician, in his inaugural speech he made it clear that one of his major priorities was to open the Arctic, believing it would help Alaska catch up economically with the "lower 48." Shortly after he was sworn in, Hickel approved the sale of oil leases on 37K acres of the *North Slope*, a decision that had been postponed by the previous governor because of protests from Alaskan Natives.



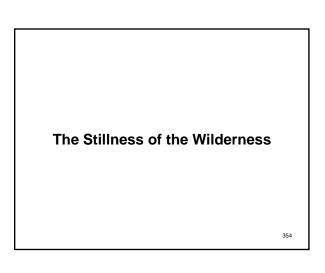
Popular Science, January 1973 RE: British Petroleum (BP) had come up empty-handed while exploring for oil on Alaska's North Slope (above, in red). Just when BP had been about to give up, Atlantic Richfield (ARCO) and Humble Oil (ESSO) tapped into a vast 350 oil field in the early Spring of 1968.

"All of sudden we were down, I'd say it was well over 8,000 feet. The geologists knew something was looking pretty good by what was coming up out of the hole. The bit was chewing its way down. They have a method of putting a valve on the wellhead and they're able to test the flow and pressure with this valve mechanism. When it came time for that point, everyone was excited. We just took a cat and ripped open a big pond area or pit. They called it a reserve pit and it was dug as deep as you can get in the permafrost. They pushed it out maybe a football width and length - a big square. So then they began testing that and, Io and behold, they started opening that valve and doing all the readings and there was just no end to it. That crude oil just billowed out into the reserve pit and filled it right up." Jerry Landgrebe, Oil Drill Operator (Prudhoe Bay, 1968)

RE: working twelve hours a day, sometimes sixteen, Landgrebe and his co-workers set the drill up on a platform (to prevent it from melting the permafrost) 351












"...I was flying the route of the proposed \$3 billion. 789mile trans-Alaska pipeline from the ice-free port of Valdez, the line's southern term inus, to Prudhoe Bay north of the Arctic Circle. In the stillness of wilderness Alaska, it was easy to understand the concern of environmentalists that pipeline development might permanently disrupt the ecology ... " Popular Science, January 1973 \_eft: Alaska's North Slope (Earth Image) 355



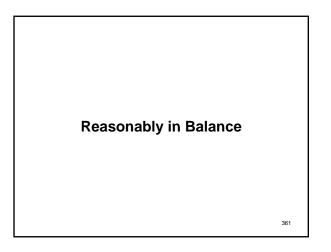





In November 1968, under Governor Hickel's direct orders, the State Department of Transportation began construction of a 400-mile winter road from Livengood (highlighted, top), 60 miles north of Fairbanks, north to Prudhoe Bay (work had to be halted in December when temperatures dropped to minus 63degrees F). In mid-January 1969, the temperatures rose to a balmy minus 50-degrees and work resumed. By the time the road was complete (in mid-March), Governor Hickel had left Alaska for Washington, D.C., to head the Department of the Interior under POTUS Richard M. Nixon. His successor, Governor Keith H. Miller, christened the road the "Walter J. Hickel Highway." Bottom: caption: "Winter Haul Road under construction, 358





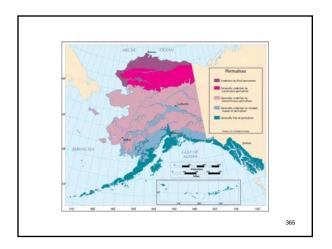





emerged above all others. Whatever the pros and cons of construction, Alaska has benefited greatly from the spin-off of more than 400 separate environmental impact studies generated by the oil discovery. Alaska is the first major test of a new doctrine: A project must be proved environmentally harmless, or at least its benefits and damage must be reasonably in balance, before a spade full of dirt is turned..." Popular Science, January 1973 Above: caption: "Colville River, Alaska"

We're Not in Kansas Anymore

"We had a group called Mile by Mile Design. There are a lot of pipelines where they do it typical. They say, okay, it's going to be buried six feet deep and you're going to go across Kansas and that's all you have to do. This thing (the pipeline) was being invented as you went along." Bill Howitt, Alyeska Engineer RE: Alaska is an enormous state with an incredible variety of terrain and weather. When Alyeska's engineers began designing TAPS, federal geologists and environmentalists noted that unique obstacles (including permafrost and earthquakes) would challenge the idea that the pipeline could be constructed underground in the usual, familiar way. By definition, permafrost is any rock or soil material that has remained below 32-degrees F continuously for two or more years. There are five different types of permafrost: cold, ice-rich, thaw-stable, thaw-unstable and warm permafrost. The two-year minimum stipulation is meant to exclude the overlying ground surface layer (which freezes every winter and thaws every summer). This layer is called either "active layer" or "seasonal frost." Problems that arise as a result of permafrost existence are Frost Heaving, Frost Jacking and Thaw Settlement. 364

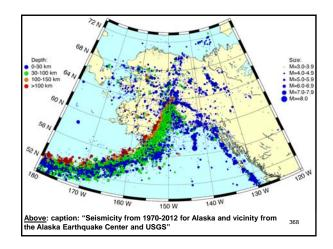







....Building a pipeline in the Arctic multiplies problems both technological and envir onmental, faced elsewhere. Between Prudhoe and Valdez, the route will cross streams that are spawning grounds for grayling and trout. Alaska, too, is seismically active; in the past 70 years, 23 major earthquakes have rattled the terrain over which the pipeline will pass. And Arctic ecology is delicate, especially in the vast areas of tundra, where the 1,800-feet-deep permafrost never thaws...

Popular Science, January 1973 Left: coption: "LIFE cover Alaska-earthquake, April 10,1964" <sup>367</sup>

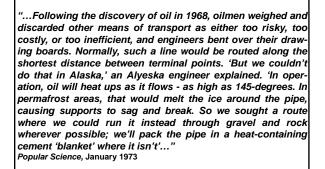









"...'The job would be rigorous even in a warm clim ate,' acknowledges E.L. Patton, president of the Alyeska Pipeline Service Co., a consortium of seven oil companies formed to design, build, and operate the project. 'In the hostile mountains and tundra, it's formidable. The line must cross three mountain ranges, including the 150-mile-wide Brooks Range, and 350 rivers and streams. It must account for gla ciers,' says Patton..." Popular Science, January 1973 Top: caption: "Brooks Range" Bottom: caption: "Area of the Arctic National Wildlife Refuge coastal plain, looking south toward the Brooks 371

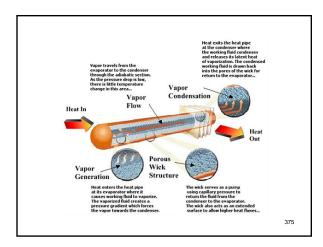




"...the heat pipe, a simple but spectacularly efficient heat exchanger that requires no external power and has no moving parts...The heat pipe isn't much to look at: a sealed tube, containing a working fluid and a wick that just sits there and moves heat. A pipe one inch in diameter and two feet long can transfer 12,500 BTUs an hour at 1,800-degrees F with only an 18-degree temperature drop from end to end. That's about 1,000 times the efficiency of a solid silver bar the same size. All you do is heat one end of the tube. The working fluid evaporates, absorbing large amounts of heat, and moves to the other end of the tube. There is condenses, giving up the heat and flowing back through the wick to start the cycle again..."

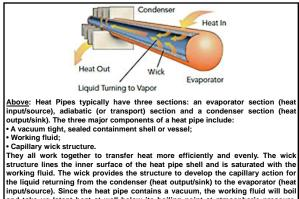
### Popular Science, June 1974

RE: heat pipes transfer heat from the heat source (evaporator) to the heat sink (condenser) over relatively long distances through the latent heat of vaporization of a working fluid 374



...Credit for inventing the heat pipe goes to Richard S. Glaugher, a General Motors engineer who developed the idea in the 1940s, used the device in a refrigerator, but that was about it. The heat pipe was, in effect, reinvented in the early 1960s by George M. Grover of the Los Alamos Scientific Laboratory...Despite early optimism about heat pipes, the 1960's are littered with the wreckage of corporate efforts to market the devices... Popular Science, June 1974





the liquid returning from the condenser (heat output/sink) to the evaporator (heat input/source). Since the heat pipe contains a vacuum, the working fluid will boil and take up latent heat at well below its boiling point at atmospheric pressure. Water, for instance, will boil at just above 273-degrees K (0-degrees C) 377 and start to effectively transfer latent heat at this low temperature.



"... One heat pipe application that should be highly visible in the next five years involves the Alaska pipeline. The Alyeska Pipeline Service Corp. plans to use a heat pipe every four to six feet along the 400mile length of the pipeline. These heat pipes, from 30 to 60 feet long, would go into piles sunk into the Alaskan perma frost. Their job would be to pull heat out of the permafrost to keep it from thawing ... Popular Science, June 1974

Left: caption: "Radiators atop heat pipes keep permafrost below the pipeline frozen." Be-cause much of TAPS was built above permafrost, each of the pipes holding up the raised sections of pipeline contained a sealed tube of ammonia. As the permafrost below the pipeline warms, the ammonia absorbs the heat and rises to a radiator on top of each stanchion The ammonia is cooled by the outside air condenses and falls back to the bottom of the tube, where the cycle 378 repeats.

"...Five companies are competing for production of anywhere between 80,000 and 120,000 heat pipes. Both in number and dollar value - Alyeska isn't saying, but it could be in the neighborhood of \$30 million - this would be as much heatpipe business as the industry has to date. It's probable that the contract will be split among several companies, giving heat pipes an enormous boost ... ' Popular Science, June 1974

379




"About 100,000 of these devices will go marching through Alaska soon. The are heat pipes...McDonnell Dougla Corp. will make two-and three-inch wide, 30- to 60-foot long pipes for the Trans-Alaska Pipeline...More than 400 miles of the near 800-mile hot oil line will be buried, where geologists have predicted the soil will remain stable even after it is thawed. The remaining sections must be elevated above gro nd, because there thawing would pro duce unstabilized conditions. But the pipeline supports, heated by the hot line, would thaw the surrounding ground unless protective measures are taken. So they will have heat pipes named Cryo-Anchors by McDonnel Louglas, buried inside them." Popular Science, October 1974 Left: caption: "The heat pipes, using an an-hydrous-ammonia process, will remove heat from the ground, transmit it upward to a radiator, and then disperse it into 380 the air."



"I first heard about this in August 1969. I met an old colleague, Irv Tailleur, and he said, Art, did you realize the Trans-Alaska people have put in a request to Secretary of the Interior Hickel to build a pipeline? The pipeline will be buried in a trench, mostly in permafrost.' And we looked at each other in sort of a manner of disbelief."

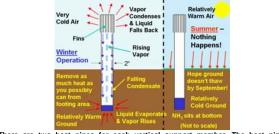
Art Lachenbruch, U.S. Geological Survey (USGC) RE: Lachenbruch, a geologist at the USGS in Menlo Park, CA, was an expert in permafrost; the rock-like layer of frozen soil just below the thin, insulated cover of soil and vegetation. In December 1970, he released a study in which he explained the damage a hot pipe would inflict upon the permafrost. At a temperature of 158 to 176-degrees F, the oil in the pipe would thaw a cylindrical area 20 to 30-feet in diameter within a decade The thawing would cause damage not only to the pipe, but also to the surrounding landscape. Lachenbruch voiced his concerns to his sup eriors, which led to the complete redesign of the pipeline.

382



"There are 78,000 VSMs (vertica support members) and every single one of those had a 24-inch hole drilled for it and every single one o hem had a qualified person ana lyzing what came out of the hole to determine what kind of VSM it should be. There was actually a field design manual that was based

on the soil." Bill Howitt, APSC Engineer Left: caption: "Crews on the trans-Alaska pipeline install pairs of vertical supports north of the Yukon River in this October 1975 photo'




There are two heat pipes for each vertical support member. The heat pipes (actually they're *Perkins Tubes* - a type of *Thermosyphon* since they use gravity rather than capillary action in a wick for the return flow of the condensate to the evaporator end) are designed so that during the winter they remove as much heat as possible from the area around the base of the VSMs. During the summer, the working fluid (anhydrous ammonia) sits idle at the bottom of the tube. Essentially the heat pipe acts as a thermal "diode," actively promoting heat transfer upward in the winter (left) and inhibiting downward heat transfer in the summer (right). The idea is to chill the permafrost so thoroughly during the winter 385





"...The pipe itself, now stored at Valdez and elsewhere, had to meet rigid specifications and then was tested to 125 per-cent of its maximum operating pressure..." Popular Science, January 1973 Above: caption: "Hot-oil pipeline had to avoid subterranean per-387

Above: caption: "Hot-oil pipeline had to avoid subterranean permafrost lenses that if melted could crack the pipeline"







Permafrost is any rock or soil material that has remained below 32 degrees F continuously for two or more years. The hot pipeline, if on the ground, could thaw unstable, poorly drained, fine-grained soils which usually contain large amounts of ice (especially when they're "warm permafrost," just below 32-degrees F). This melting could cause the pipeline structure to sink into the ground. Engineers also had to contend with "Frost-Heaving/Jacking" (when ice forms and pushes the ground surface upward) of the pipeline structure. The elevated system includes specially designed vertical supports, which are placed in drilled holes or driven from 15 to 70-feet into the ground. TAPS includes 78K of these supports, usually 18-inches in diameter and 60-feet apart. If the pipeline had to be buried in these areas to go under highways, provide animal crossings and/or to avoid possible avalanches, the line was insulated to protect the permafrost from the pipeline's heat. In warm permafrost and other areas where heat might cause thawing, the supports contain two, two-inch diameter "heat pipes" containing Anhydrous Ammonia. The ammonia vaporizes below ground, but rises and condenses above ground, removing ground heat whenever the ground temperature exceeds the temperature of the air. 391



With 75% of the 800-mile-long pipeline passing through permafrost terrain (above L&R), Alyeska's engineers came up with three principal redesign plans to fit the needs of each particular area. APSC buried 380 miles of the line. Four hundred and twenty miles would be elevated on supports or pilings. The soil on every inch of the pipeline would be tested to figure out which design worked best. Soil samples were taken from locations along the proposed route of the pipeline. Following are examples of the pipeline design to cope with these soil conditions.

### 1. Thaw-Stable Soil

This soil condition allows the pipeline to buried in the conventional manner, consisting of digging an 8-foot wide trench to a depth of 8-16-feet and infilling with layers of non-sharp fines, gravel and fine loam, buffer board packers being used as required.

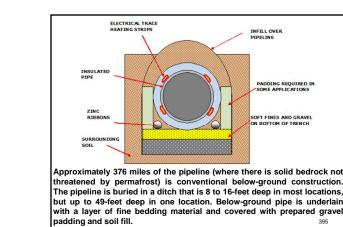
The pipes are laid on top of this with sacrificial zinc anode ribbons laid alongside them. As well as being an anticorrosive measure, these zinc ribbons also act as telluric current conductors, returning any electric current picked up back to earth.

393




Pipe could be buried in three types ground: permanently thawed soils, bedrock and some areas of permafrost which, when thawed, were considered unlikely to cause damage to the pipe. This permafrost was usually a mixture of sand gravel and ice. Although the method was conventional, the pipeline was not buried like other oil pipelines (like those in Texas) which are generally buried in a ditch at a uniform depth. Instead, in Alaska, depende ing on soil conditions, the APSC en gineers buried the pipes at depths of up to 16-feet. This method was used for 376 miles of the pipeline's total length.

394



Above: caption: "Section Through a Pipe Buried in Thaw-Stable Soil"



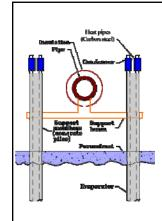
### 2. Thaw-Unstable Soil

If this permafrost is disturbed by heat subsidence will occur, so the insulated pipeline is installed well above the soil, on specially developed supports.

In hot permafrost areas where the heat may also cause subsidence and affect the pipe supports an additional method is employed to keep the permafrost from melting.

This consists of inserting two pipes into the permafrost containing a solution of anhydrous ammonia that vaporizes in the permafrost. The vapor rises up the pipes before condensing in a heat exchanger integral with the vertical support leg, maintaining the ground temperature below the air temperature.






Across 420 miles of the pipeline's route, where the permafrost was unstable and the pipe could not be buried, *Vertical Support Members* (H-shaped pilings) elevate the pipe several feet above the ground. The pipe is placed in a Tefloncoated steel shoe that sits on top of the crossbeam. This allows the pipe to slide laterally as it expands and contracts. In particularly sensitive areas (where the permafrost hovers just above the freezing temperature) a passive - these sites, each VSM was equipped with a pair of tubes that sit inside the VSM and descend into the ground. The tubes, filled with anhydrous ammonia to absorb the subterranean heat, releases it into the air and then circulates back into the ground.


Left: caption: "Application of heat pipes for permafrost stabilization of structural supports on the Trans-Alaskan pipeline" 398

<image><image><image><image><image><image><image><image><image><image><image><image><image><image><image><image><image><image><image><image>



Left: caption: "Fiberglass insulate ion is being wrapped around the pipeline to reduce heat loss." TAPS planners, realizing that the pipeline could not be buried in the perma-frost, built above ground. Support-ing the pipeline with refrigerated posts topped with aluminum rad iators, the posts conduct heat away from the soil preventing the icy soil from melting. If the icy soil melted, the pipe would sag, causing leak age. In winter, the soil around the pipe would freeze again. This free ze-thaw cycle could cause the pipe to move enough to resulting in serious damage. The pipeline is also wrapped in 10-centimeters of fiberglass insulation and an outer covering of sheet metal." 400







For four miles of the TAPS route, neither the conventional buried method nor the elevated one was possible. At these locations, pipe had to be buried in the permafrost to avoid interfering with a road/highway and/or animal migration routes, as well as a precaution against rockslides and/or avalanches (i.e. Atigun Pass in the Brooks Range). These stretches of pipe required their own refrigeration system. The pipe sits on two, six-inch coolant pipes. Refrigerated brine is circulated through these lines (powered by electric motors that are housed in a nearby building), which also contains a heat exchanger that removes the heat from the coolant to the outside air. The brine goes into the ground at 8 to 10-degrees 403 F and comes out at 18 to 21 degrees F



Glenn Highway, a major road artery for the state, the pipeline goes underground Here it is enclosed in material that is cooled by refrigerated pipes buried 404 along side it. Pumping stations nearby keep the refrigerant circulating





The 800-mile-long pipeline was fab ricated from heavy wall cold wea-ther steel pipe of 48" diameter in lengths of 40 and 60-feet, imported from Japan. As well as housing the pumps, the pump stations also have power generation units, delive ering from 1 to 4 MW of power to the system. The original design was for 12 pump stations, but only 11 were built, At start-up, 8 sta-tions were being used and this increased to 11 as production rose and "throughput" was able to be increased. However, over the years this has decreased to 4 stations (with 1 station on standby) each station having a pumping capacity ranging from 20 to 60K gpm at a pressure of just over 1,100 psi. Top: trainload of pipes for TAPS Bottom: trucks loaded with TAPS pipes (ca. 1971) 406

 Lengths
The pipeline was fabricated from special cold-weather steel pipe, in 40' and 60' lengths. Grades 1. API Grade X60:0.462 wall thickness. 2. API Grade X65: 0.562 wall thickness. 3. API Grade X70: 0.562 wall thickness. Insulation 1. Above Ground: 3.75" Refrigerated below ground:3.2"
 Under gravel or road: 2-4" Therm-O-Trol: Polyurethane foam produced by GEC is used on the pipeline. • Trace Heating to Maintain 180°F Skin trace heating strips are fixed to the outside of the pipe before insulation is applied. Thermal Expansion


As the pipeline expands and contracts; this is counteracted by laying the pipes in a zigzag pattern, the supports having sliding shoes to accommodate this movement. Intelligent Pigs

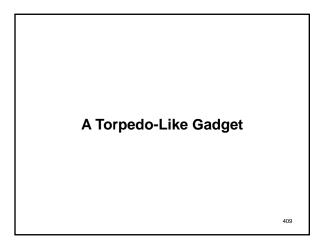
These are inserted to inspect the inside bore of the pipeline for corrosion, stress, or deformity. They are pushed along the pipeline by the pressure of the oil, transmitting their data back to the control room.

# Cleaning Pigs

Pipe Specification

These pigs are inserted periodically to clean the sludge and wax from the inside  $_{\rm 407}$  of the pipeline.







"...Alyeska engineers have also designed a novel device to test the inside of the pipe. Nicknamed 'The Pig,' it is a cylindrical, torpedo-like gadget fitted with electronic instruments. Before a drop of oil flows through the line, The Pig will wiggle its way 800 miles from the Arctic Ocean to Valdez in the south ... " Popular Science, January 1973 Left: caption: "Trans-Alaskan Pipe line scraper pig, designed to remove the waxy buildup from the side of the pipeline." "Pigging" is the process whereby oil and gas companies clean and/or inspect a pipeline via a probe that 410 travels robotically.








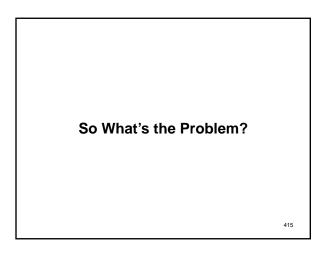
<u>Above</u>: caption: "A robotic crawler de-vice can negotiate a vertical pipeline section by pushing its caterpillar tracks against the pipeline walls, here in one of Alyeska's 36-inch lines"

Left: caption: "A crawler pig like this one reduces cost and risk during pipeline inspections." In the summer of 2014, a 200-pound (Russian-owned) robotic cra 200-point (Kussiah-owned) robotic cra-wler pig inspected around 850-feet of 36-inch buried TAPS piping at *Pump Station* 3 (PS3), providing a level of clarity that was previously unavailable. The success of that inspection resulted in re-duced risk and significant <sup>412</sup> cost savings for APSC.



"... 'Pigs' are standard equipment in pipeline operation, but their normal use is periodically to clean accumulations of scum from the pipe's interior. Alyeska's 'pig,' however, is considerably more sophisticated. Its sensors, for instance, will detect any weak joints or pipe sections and feed this data to a computer. Nonconforming pipe sections Popular Science, January 1973 413







"The declining flow of oil from Alaska's North Slope is creating anxiety among executives who run the trans-Alaska pipeline. Within a matter of years, they say, they will need to take costly steps to pre-serve the life of the 800-mile-long line. If they aren't successful, ice and wax could become a serious problem for the pipeline, increasing the risk of corrosion and spills Alyeska Pipeline Service Company's sense of urgency isn't because the North Slope is running out of oil The Slope's producing oil fields still contain enough oil to supply the pipeline for at least several more decades. Many other oil prospects on land and in the ocean remain un explored. So what's the problem?...' Juneau Empire.com, January 4<sup>th</sup> 2010 <u>Left</u>: caption: "800-mile-long TAPS, which transports crude oil from Prudhoe Bay to Valdez, AK, consists of 48-in. OD pipe, 0.462 and 0.562-in. W.T., of API 5L -60, X-65, and X-70 Grade

"The pipeline pretty much parallels what's called the Haul Road for 200 or 300 miles up the North Slope of Alaska. The North Slope is sort of a gentle slope like Kansas but it goes from sea level up to 5,000 feet in 150 miles. So you've got the oil a mile high and it wants to run down the hill. When the pig is there to inspect the pipeline, ideally it'd be going nice and slow and smoothly. But as it crests the hill and starts going downhill, it can get going pretty fast and the sensors can break or the wires can snap or the whole thing can heat up and melt. Then as the pipeline keeps going there are more pump stations pushing it up and over the Alaska Range and over the Chugach range. The steepest drop is down the Chugach Range, as it nears the final descent to Valdez and the port where the oil is put on boats and shipped to California and Washington. That part of the pipeline was the hardest to build. They were raising and lowering bulldozers using huge cables. It's very steep and much of that rock is pretty crumbly, so they buried it and encased it in concrete..."

417

"...In the 1980s, at peak oil flows, a barrel of oil made the trip from Prudhoe Bay to Valdez in four days. Now it takes 13 days. The slower flow causes the temperature of the hot oil to cool faster. At some point, the oil temperature will dip below the freezing point of water along certain segments, unless Alyeska reheats the oil inside the pipe. As it gets colder, ice and wax may coat the insides of the pipeline. The colder oil might also increase the risk of buried segments of the pipeline jacking up in the ground, company officials said. The problems have been building for decades and will only become more pressing as oil production declines further..." Juneau Empire.com, January 4th 2010

418

"...Since the peak day in 1988, the Alaskan oil fields have been producing about 5 percent less every year. Technology is getting better at sucking oil out of the ground but there's less oil to suck out. The problem is this: because there is less oil, as it flows across the state, it now cools. As it cools, it deposits wax on the side of pipeline wall, which makes inspecting hard. The water that's naturally in the oil drops out of solution and forms a little river on the bottom of the pipeline, which makes corrosion problems even greater than before. Below a certain level, things are going to be critical. The pipeline has come pretty close at least once to turning into what they call a giant popsicle (when the oil cools and gels). If that ever happens, it's the end of the pipeline that cost 10 billion dollars to build and many more hundreds of millions to maintain and repair it..."

Jonathan Waldman, Author (April 2015)

RE: the cost to build TAPS was actually \$7.7 billion (according to APSC), not \$10 billion 419



vices to scrape wax - a component of the oil - out of the pipe's interior every several weeks. Now it's every four to seven days..." Juneau Empire.com, January 4<sup>th</sup> 2010 420

<u>Above</u>: caption: "48-inch Trans-Alaska pipeline with pig on display"

"...While ice formation is not yet a problem in the trans-Alaska pipeline, it was the alleged cause of Prudhoe Bay's second-largest oil spill from a smaller pipeline a month ago. Alyeska officials said they don't know yet how soon they will need to make major upgrades to the trans-Alaska pipeline to deal with the colder oil temperature and how much it will cost. They hope to have some answers by the end of next year, when they conclude a \$10 million study of the problem..."

Juneau Empire.com, January 4th 2010

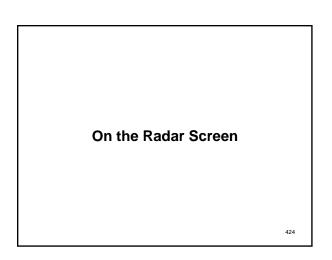
421



"...One thing they do know New oil production from un developed oil prospects in the Arctic will not come on line soon enough to sidestep the problem. A damaged trans-Alaska pipeline would be big trouble for the state The millions of barrels of oil that flow through it every week supply most of the tax revenue in the state's general fund and 10 percent of the country's oil production It would be devastating for Alaska's private sector, wh ich depends on the sustain ed flow of oil for thousands of jobs.... Juneau Empire.com, January 4th 2010 422

"...The health of the pipeline is also critical to BP, Conoco and Exxon, which pour their North Slope oil output into it. They've funded millions for corrosion-related repairs and other upgrades to the pipeline since it was built in the 1970s. They recently funded the \$10 million project to study the reduced oil flow problem..." Juneau Empire.com, January 4th 2010

423



"...Alyeska has talked to the Joint Pipeline Office, a government agency, since the early 1990s about how declining oil flow could affect the pipeline, said Jerry Brossia, the agency's top federal regulator. 'It's always been on the radar screen,' Brossia said. The Joint Pipeline Office is composed of a dozen state and federal agencies that regulate the trans-Alaska pipeline..."

Juneau Empire.com, January 4th 2010

425

"...Among Alyeska's earlier projects to adapt to declining oil flow was its \$500 million project, finished this year, to replace the pumps that move the oil to Valdez. That project was plagued with cost overruns and other mishaps. The new pumps are now configured to work when the pipeline is transporting as little as 300,000 barrels per day. This year, the pipeline moved roughly 700,000 barrels per day, one-third of its peak flow in the late 1980s. Alyeska officials said they can prevent reduced oil flow from harming the pipeline but they conceded their research is taking them into uncharted territory. 'There's very little information elsewhere in the world on running pipelines in the Arctic at low temperatures,' said Mike Joynor, an Alyeska vice president involved in the \$10 million study..."

Juneau Empire.com, January 4th 2010

"...The company's inquiries led to a series of experiments that began last summer at an Imperial Oil-owned laboratory in Sarnia, Ontario, just north of Detroit. Imperial is a Canadian company partly owned by ExxonMobil. Exxon has a 20.3 percent stake in the Trans Alaska Pipeline System, or TAPS. The tests in Ontario involve running a couple different blends of North Slope crude oil through a series of pipe loops. In one loop, researchers working for Alyeska test the impact of cooling temperatures on wax suspended in the oil. In another, they test ice formation. The pipeline company is also running tests on crude oil at its offices in Valdez and at the pipeline pump station near Delta, said Alyeska spokeswoman Michelle Egan. Cooler oil is already causing headaches for the company..."

Juneau Empire.com, January 4th 2010

427

"...Oil enters the pipeline at Prudhoe Bay at 110 degrees, but because it flows slower than in the past, the temperature drops quicker and remains below 70 degrees for much of its trip. When the oil temperature falls below 70, its wax content falls out. The wax will coat the pipe walls and hide corrosion if it isn't scraped out soon. Also, the wax can clog sensors on the large devices called smart pigs that shoot through the pipeline hunting for corrosion..." Juneau Empire.com, January 4th 2010

429

"...Alyeska got a wake-up call on wax in 2006, during the partial shutdown of the Prudhoe Bay field after a major oil spill. The sensors on a smart pig launched into the pipeline became clogged with wax and it failed to collect data. Since then, Alyeska has been sending scraper pigs, another bulletshaped device, down the pipe on a weekly basis. Alyeska officials believe they may see problems more worrisome than wax as soon as five years from now. They say that when the flow rate drops to only 500,000 barrels of oil a day, the oil temperature at certain points along the route north of Fairbanks could dip below 32 degrees. The small amount of water suspended in the oil could settle out and form ice crystals. Ice that coats pipe walls could create a hospitable spot for corrosion. Ice chunks that could form might batter pump-station equipment, regulators worry. Also, during a long pipeline shutdown, ice could plug sections of the line, making it difficult to restart the oil flow ... 430 Juneau Empire.com, January 4th 2010

Cool Oil, Big Problem

Another Problem

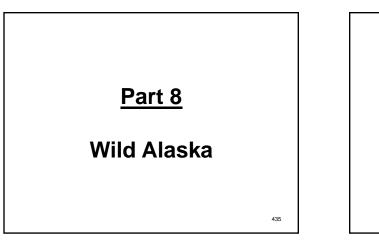
"...Another problem might appear 15 to 20 years from now when the pipeline is projected to be moving just 300,000 or 350,000 barrels per day. At that point, the oil would no longer heat the ground around the buried sections of the pipeline enough to prevent the pipe from jacking up during frost heaves. While that is not expected to be a problem along the entire 400 miles of buried pipe, it would create too much strain on the pipe in certain areas, according to the company. Alyeska officials said they are optimistic that all of the bad consequences of lower oil flows can be avoided..." Juneau Empire.com, January 4<sup>th</sup> 2010

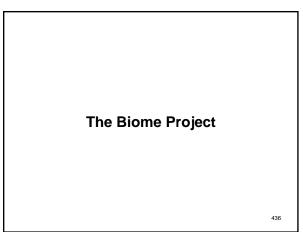
"...The company is considering fixes such as heating up the oil, adding chemicals to prevent water from freezing or wax from clogging the pipeline, and removing the water suspended in the oil before the oil enters the pipeline, Joynor said. The fixes will likely be costly, but they are 'at the heart of preserving the viability of TAPS,' he said. If the company wants to proceed with any of those changes, it would need to get approval from state and federal regulators at the Joint Pipeline Office..." Juneau Empire.com, January 4th 2010


433

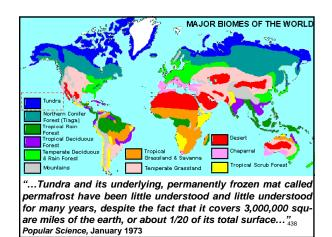


"It all comes down to oil production, which is why they want to drill offshore in Alaska and why the (Arctic National Wildlife Refuge) and petroleum reserves are so contentious. It's not like oil companies are hellbent on getting Alaskan oil; it's extremely difficult oil to get. But if there's a pipeline to get that oil out, now is the time to get that oil. Without the pipeline, there's no other way to get it..." Jonathan Waldman, Author (April 2015) Above: caption: "Alaskan Pipeline: Retired pig and pig in pipeline"



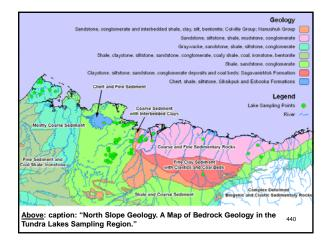


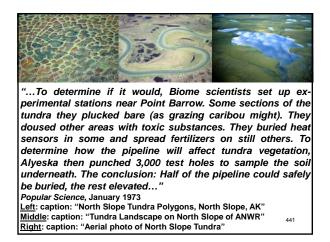





"...'North Slope Tundra,' a veteran Alaskan oil man told me, 'is like a blank piece of paper. What's written on it stays written. Destroyed, tundra takes up to 40 years to regenerate.' To illustrate, he described how a small ditch was cut not many years ago to drain a lake. 'Today that ditch is 150 feet wide - and still widening,' he said. Environmentalists feared that pipeline activity would disrupt tundra ecology beyond redemption..." Popular Science, January 1973

439










"...Because no one could predict which plants, if any, might be affected directly above the pipeline, a full-scale, 600-foot section was buried in permafrost at the University of Alaska's Fairbanks campus. Sensors fed into computers data on such areas as heat transfer and dissipation. Heated to 140 degrees, the test section accurately simulated the real pipeline. After two typical growing seasons and two severe winters, many plants have shown an ability to go dormant and revive..." Popular Science, January 1973

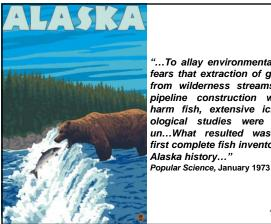






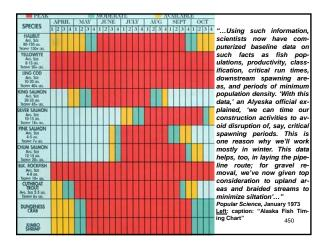
"...Simultaneously, Alyeska and cooperating groups launched a worldwide hunt for plants capable of prospering in the state's varied soils. Seeds from other Arctic regions - Siberia, Finland, Canada - were tested. These would be used in replanting areas bared by construction ... " Popular Science, January 1973



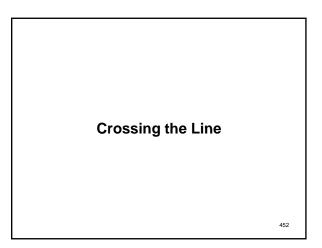



"... To allay environmentalist's fears that extraction of gravel from wilderness streams for pipeline construction would harm fish, extensive ichthyological studies were begun...What resulted was the first complete fish inventory in


449

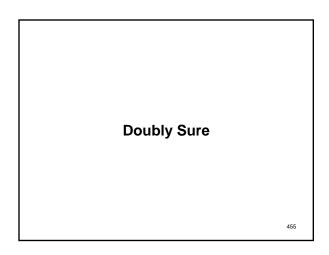





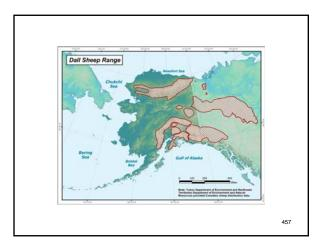








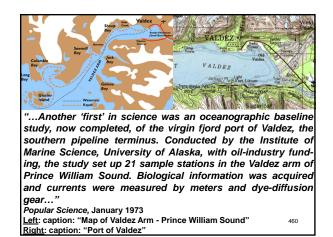










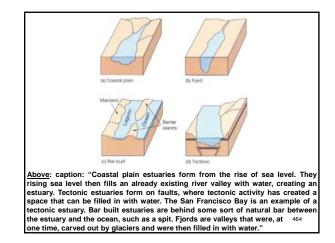


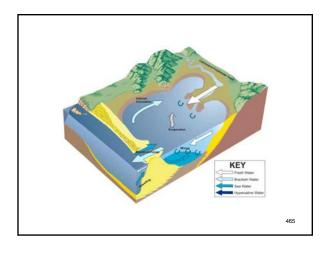


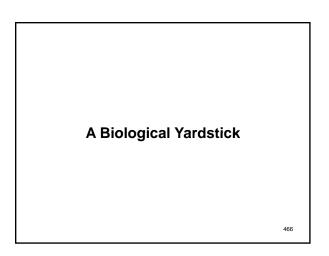








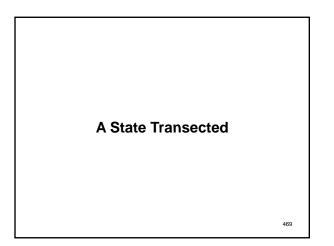


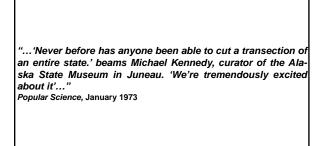




charged that an oil spill in the harbor would cause potential danger to marine life. Without the baselines data, biologists studying such a spill would have no Popular Science, January 1973



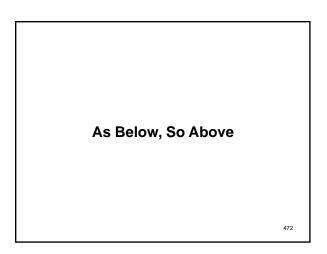








...In two years archaeologists have found 189 sites. The information is particularly significant because the Alaskan interior was a key entrance to the New World from Asia 50,000 to 60,000 years ago ... "

Popular Science, January 1973 <u>Above</u>: caption: "During the last Ice Age many thousands of years ago, the ocean level dropped to expose an un-glaciated, ancient land known as Beringia. Up to 1,000 miles wide, the grass-covered land mass 471 connected Asia to North America.








"...Some other results of the impact-study program..." Popular Science, January 1973 476

"...Seismologists determined that the pipeline route lies near four major fault zones and directly crosses a fifth, the Denali. Now, knowing this, Alyeska has agreed to establish an instrumented earthquake 'warning system' along the route. Based on data compiled by the U.S. National Center for Earthquake Research, Alyeska will install creep meters and seismometers at given intervals. These, seismologists say, are useful in detecting minor tremblors which often precede major shakes. If such a major quake seems imminent, the oil flow will be shut down immediately..." Popular Science, January 1973

RE: where the Denait Fault crosses TAPS, dislocation occurred along a series of "en echelon" fissures as a result of the M7.9 Denail Fault Earthquake which occurred on November 3<sup>rd</sup> 2002. One of these en echelon breaks intersected the end of one of the Teflon surfaced skids (sleepers) that supports the pipe in the fault zone, displacing it about a meter but not damaging the pipe. Strong shaking and movement of the pipe resulted in damage to eight horizontal support members, and nine anchored supports near the fault crossing. These affects were not critical to the integrity of the pipeline, which performed well during the event.






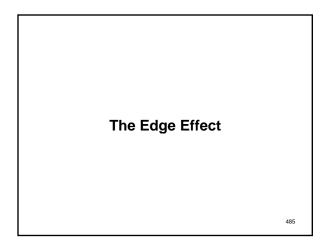












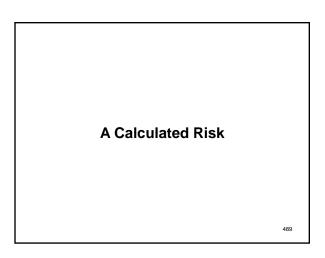



"...where you should look for animals on the tundra is where the mountains cast shadow lines. The animals can hide in the shadow, but they hunt and forage near the light and warmth. That's why raptors hang out at the margins where forests abut fields, all part of the 'edge effect,' that tendency for increased biodiversity at the boundary lines..."

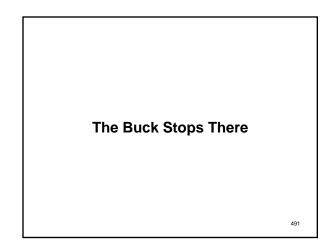
Orion Magazine Left: caption: "An Arctic Fox on the hunt blends-in with its surroundings"



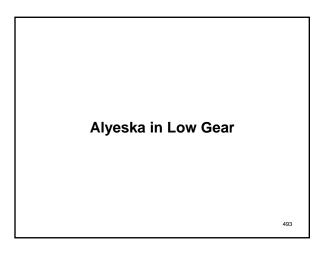
"...Not all the studies, of course, were financed by oil interests, and not all directly involved the pipeline. 'But the oilboom spin-off,' an Anchorage business man told me,' sure helped us learn a lot more about ourselves, and about our state..." Popular Science, January 1973








"...Last August, after the impact study had been submitted by the Interior Department, federal judge George Hart lifted the injunction blocking construction. Apparently expecting an appeal by environmentalists, however, he said he could 'confidently anticipate the final decision rests with the Supreme Court'..." Popular Science, January 1973

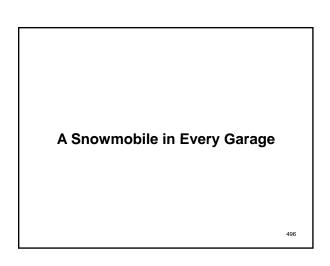




"The biggest thing was the logistics. Getting all that stuff and the materials and the ability to sustain 10,000 people working in a place where no one has worked before. And there was no infrastructure - that was the big deal."

Bill Howitt, APSC Engineer

RE: in October 1977, TAPS was fully staffed with 28,062 workers and contractors. In the three years it took to build the pipeline, more than 70K people were employed in one way or another. Organizing the work force, providing equipment, transportation etc. and providing food and shelter for all these people one of the most difficult tasks for APSC. Many workers lived in camps set-up along the pipeline route. The pipeline camps ranged from 250-person sites at the pump stations to the 3,500-person terminal camp at Valdez. What most remember about the camps was the abundance of food (all-you-could-eat), party atmosphere and the alcohol and drugs (the camps were basically self-governing, without any type of law enforcement). Among the workers, the joke was that you could tell what union someone belonged to by their "drug-of-choice" (i.e. Operating Engineers preferred alcohol, Teamsters favored cocaine and Laborers chose marijuana).



"Suddenly people started coming in to town. It happened kind of rapidly when it took off. Because I don't think anybody really believed this monstrous project was going to impact us. I mean, maybe the politicians did, but I think the average guy was just kind of going, 'Oh sure, we've heard this before,' because this has always been a boom or bust town. And suddenly, there it was. It was like a circus every night. People coming in to town with \$3,000, \$4,000, \$5,000 cash in their pockets. Suddenly women that we'd never seen before were appearing from places like Florida and New York. It was like night and day."

J.B. Carnahan, Fairbanks (AK) Police Officer

RE: by 1976, Fairbanks had doubled in size; to 40K people. Rents quadrupled. Many who had no connection to the local unions had to wait months to get a job (often requiring a pay-off to a union official).

497



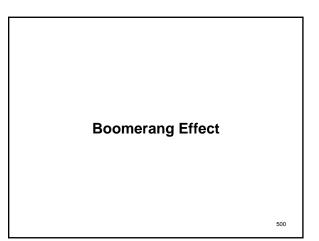
When TAPS was in its startup/mobilization stages, Fairbanks was a slee town in Alaska's interior (it had only two policemen). Suddenly, it became a boomtown akin to Alaska's "Gold Rush" days. Fairbanks was now filled with lots of people with lots of cash to burn. People were arriving from the lower 48 states, driving up through Canada on the *Alaska* (a/k/a "ALCAN") Highway. Welders and truckers came from Oklahoma and Texas. Secretaries teachers, cooks (along with prostitutes and their pimps) came looking for opportunities - and found them. From as far a-field as South America and Ireland, men (and women) came seek ing something they couldn't find at home. Most for money, others for the adventure of starting a new life in ar untamed wilderness Top: caption: "Pipeline worker with weekly paycheck


paycheck"
<u>Bottom</u>: caption: "Pipeline workers 498
on a bus"\_\_\_\_\_

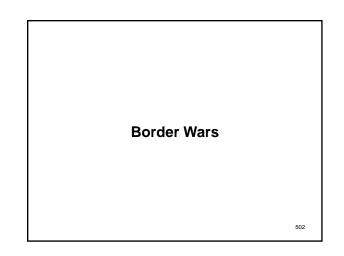
"In many ways, the pipeline is like an iceberg. What you see with your eyes is only a fraction of what is really there. The real threat to the Alaskan wilderness and lifestyle is the part of the pipeline you cannot see: the money, the people and, most of all, the boom-town mentality that has permeated Alaskan society - a warm, modern house, a steady job and two snowmobiles in every garage."


Ron Rau, TAPS Workman and Freelance Writer (1976)

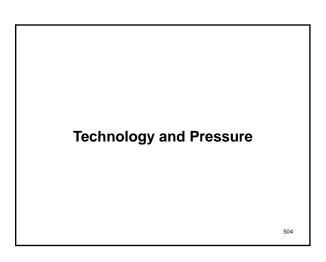
RE: the most visible effects of the pipeline were social and economic. The project, at its peak, created jobs for 21K workers, most of whom came in from outside the state. Thousands more flocked to Alaska hoping to find high-paying jobs on the pipeline but often ended up broke and stranded. The population of Fairbanks - the main staging area for the project, increased by more than 25%, while that of Valdez more than quadrupled.











"...Whatever further delays might occur, however, it has been suggested that the outcome already has been a victory for the environmentalists. It was Dr. Schindler, Navy Arctic lab director and a veteran biologist, who perhaps summed it up best. 'What we've gained from the impact study has been massive,' he told me. 'I have many reservations about the pipeline, but industry technology - and environmental pressure - has overcome many hazards that loomed at first' ... ' Popular Science, January 1973

505

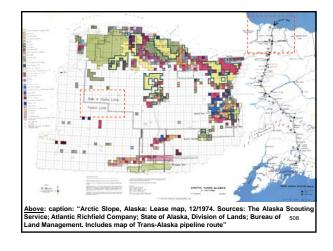


EXTRA "....Considering the vast spinoff of scientific and technical know-how generated by Alaska's oil boom, it would seem the 49th state can only come out a winner."

Historic Vote Ends signed the papers to make Alaska the 6 Days Of Debate 49th State" (a 49th star was added to the American flag and when Hawaii became a state in August 1959, the 50th star was

506

When President Eisenhower signed the Statehood Act (making Alaska the 49th State of the Union, in January 1959), the legal power of Alaskans to control their own destiny expanded exponentially. Prior to statehood, the influence of the Federal Government had been disproportionately great. Between 1902 and 1926 the Federal Government had set aside 54 million acres as national parks and wildlife refuges. All the rest was potentially subject to Native title. However, Congress had never made any treaties with Alaska's Native Americans. The Statehood Act granted Alaskans 103 million acres (out of 375 million acres) of land. Even with statehood, the Federal Government's influence would remain significant. Not surprising considering the fact that most employment/income (civil and military) of its residents was derived through the Federal Government. 507







"Suddenly in the 1960s, you saw this powerful convergence of forces that all had to do with land, the state's ability to select up to 103 million acres of land under the Statehood Act, the discovery of oil, powerful economic forces at work to bring the oil to market. And it became clear to the Native Alaska community that if it were going to have any chance at all of settling their claims to land in Alaska that community had to get active, and get active very quickly."

Byron Mallott, Native Leader - First Alaska Institute

RE: by December 1966, native leaders formed the Alaska Federation of Natives, the first statewide organization to advocate for a native land claims settlement. In some of the early discussions, the Federal Government offered less than \$100 million and no land. In 1968, with the discovery of oil on state-owned land in the Arctic Circle, native leaders felt it was now or never to make a settlement. Suddenly, the stakes were a lot higher.

511

"It was all about the economic value of oil and they needed to remove this potential roadblock"

Byron Mallott, Native Leader - First Alaska Institute

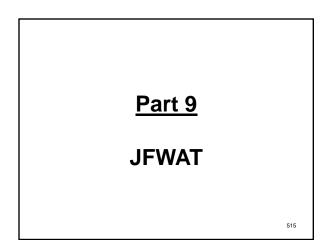
RE: on March 9<sup>th</sup> 1970, five native villages filed suit against both the oil companies and the *U.S. Department of Interior*, which was poised to grant a construction permit to APSC. Of the two suits, one was against Interior Secretary *Walter J. Hickel* (former Alaska Governor) to stop the building until natives along the pipeline gave consent. The second suit, filed in State Court, claimed that oil companies had failed to honor a contract to hire native contractors and workers for the pipeline project. On April 3<sup>rd</sup> 1971, Federal District Court Judge *George L. Hart* issued a preliminary injunction to stop the DOI from permitting construction of a road that would cross land claimed by the sixty-six residents of Stevens Village near the *Yukon River*. It was a major blow for APSC, but a significant victory and a landmark case for Alaskan native Americans. The State and Federal Government/s would have to settle land claims with Alaskan natives if they wanted to make TAPS a reality. For several months, the two sides worked diligently on a deal that would be acceptable to all concerned parties.


"It was certainly a unique deal. There's no question that the Alaska Native Claims Settlement Act at the time was just unprecedented"

Byron Mallott, Native Leader - First Alaska Institute RE: in the end, the dispute was resolved and on December 18<sup>th</sup> 1971, POTUS Richard M. Nixon signed into law the Alaska Native Land Claim


POTUS Richard M. Nixon signed into law the Alaska Native Land Claim Settlement Act. The law gave Alaska natives 44 million acres of land and \$962.5 million (half of the money was to be paid from royalties from oil production).

513





In 1974 the Joint State/Fede Fish and Wildlife Advisory Tean (JFWAT) was organized to mon itor the construction of the Trans Alaska Pipeline System (TAPS) JFWAT was disbanded in Dec ember, 1977 after TAPS const ruction and maior restoration act ivities were completed. During this period (1975 to 1977), JFWAT conducted a terrestrial habitat evaluation to determine the im pacts of TAPS construction or terrestrial wildlife habitats. Most of the basic data for this evaluation was obtained prior to JFWAT's disbandment. Final data compilation and data analysis were completed in 1978 after the author returned to regular duties with the U.S. Fish and Wildlife Service (FWS). 516



In 1968 oil was discovered at Prudhoe Bay on Alaska's Arctic Coastal Plain. The following year several oil companies applied for state permits and a Bureau of Land Management (BLM) right-of-way permit to construct a pipeline across state and federal lands in Alaska. The federal government was temporarily stopped from issuing the permit due to legal suits filed by national environmental organizations. Litigation evolved around the requirements of the National Environmental Policy Act of 1969 and the Mineral Leasing Act of 1920. A final environmental impact statement was issued by the Secretary of Interior in March, 1972 (U.S. Dept. Int. 1972). In November, 1973, Congress passed Public Law 93-153 (Trans-Alaska Pipeline Authorization Act) which, among other things, amended the Mineral Leasing Act so that a BLM permit could then be issued for pipeline construction which required an increased right-of-way width.

520

In early 1974, a consortium of seven major oil companies (Amerada Hess Corp., ARCO Pipeline Co., Exxon Pipeline Co., Mobil Alaska Pipeline Co., Phillips Petroleum Co., Sohio Pipeline Co., and Union Alaska Pipeline Co.) signed agreements and grants of right-of-way with both the United States of America (U.S. Dept. Int. 1974) and the State of Alaska. With the major legal requirements resolved, the aforementioned companies designated Alyeska Pipeline Service Company (APSC) to function as the Permittee for construction, operation, maintenance, and termination of the Trans-Alaska Pipeline System (TAPS). APSC thus became the oil industry's agent responsible for ensuring that the provisions (e.g. environmental and technical stipulations) contained in the federal and state agreements also were mandated. For example, the Permittee through its Quality Assurance Program was to ensure that impacts to fish and wildlife resources were minimized during the construction, operation, maintenance, and termination of the TAPS (U.S. Dept. Int. 1974).

Background

521

519

In Section 13 of the Agreement and Grant of Right-of-Way for Trans-Alaska Pipeline between the federal government and the Permittees (U.S. Dept. Int. 1974), a requirement was set forth such that the Permittees:

"(2) shall rehabilitate (including but not limited to, revegetation, restocking fish or other wildlife populations and re-establishing their habitats), to the written satisfaction of the Authorized Officer, any natural resource that shall be seriously damaged or destroyed, if the immediate cause of the damage or destruction arises out of, is connected with, or results from, the construction, operation, maintenance or termination of all or any part of the Pipeline System."

The above requirements may appear stringent; however, it should be remembered that the TAPS project was controversial and unprecedented in Alaska's arctic and sub-arctic environments. There was, and continues to be, a great potential for serious and long-term environmental damage.

Prior to TAPS, the concepts of mitigation (i.e. lessening impacts) and compensation (i.e. replacing or reestablishing) of altered and destroyed fish and wildlife habitats had been established nationwide. These principles have been applied to federally funded and permitted waterrelated development projects. In the past decade, the American public has demanded that fish and wildlife values receive adequate protection when threatened by major development projects.

523

The terms and conditions of the state and federal right-of-way agreements (e.g. environmental and technical stipulations) provided the mechanisms to protect public fish and wildlife resources. Enforcement of the stipulations was the primary vehicle for ensuring that unnecessary and avoidable adverse impacts were minimized during construction. However, regardless of the degree of environmental stipulation compliance by APSC, it was inevitable that unavoidable and, in many instances, irreparable damages would occur to fish and wildlife habitats.

524

Construction of the TAPS started in the spring of 1974. The Joint State/Federal Fish and Wildlife Advisory Team (JFWAT) was organized during this same time period, under the authority of Section II, Paragraph 6 of the Cooperative Agreement between the United States Department of the Interior and the State of Alaska regarding the proposed trans-Alaska Pipeline (U.S. Dept. Int. 1974). JFWAT was not fully staffed for field monitoring until late fall 1974. The purpose of JFWAT was to function as a single interagency team of professional biologists who would provide for the protection of fish and wildlife resources by cooperative effort over the length of the pipeline on both state and federal lands. Biologists from the Alaska Department of Fish and Game (ADF&G), BLM, National Marine Fisheries Service (NMFS), and U.S. Fish and Wildlife Service (FWS) participated in this joint effort.

525

JFWAT functioned as a line component of both the federal government's Alaska Pipeline Office (APO) and the State Pipeline Coordinator's Office (SPCO) and coordinated many of the pipeline-related statutory and regulatory responsibilities of the cooperating resource agencies. The primary objective of JFWAT was to ensure that the construction and future operation of the TAPS caused only minimal adverse impacts, both short and long-term, to fish and wildlife populations and their habitats.

526


APO and SPCO were responsible for enforcing the right-of-way agreements and stipulations on federal and state lands. JFWAT recommendations and field advices were given to the appropriate offices and field representatives of APO and SPCO and pertained to the following items: (1) design review of technical documents, change orders, contingency plans, and permit applications submitted by APSC;

(2) the Permittee's compliance with environmental stipulations

during the construction phase of the project, and;

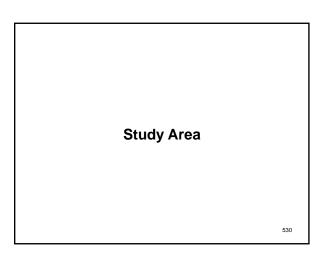
(3) determination if as-built structures for fish and wildlife protection and utilization were constructed according to approved designs and specifications.


527



## www.PDHcenter.com

The objectives of JFWAT's terrestrial habitat evaluation were: (1) identify and evaluate the major wildlife habitats along the TAPS; (2) determine quantitative and qualitative impacts of TAPS construction on terrestrial wildlife habitats; (3) provide baseline information for future evaluations of long-term habitat alterations caused by developments associated with the TAPS; (4) provide information and recommendations applicable to future construction projects in sub-arctic and arctic environments.








Top: caption: "Plate 27. Pump Station 1 built in wet-meadow tundra (HQ) about four miles south of Prudhoe Bay in A.S. 138, Section 6. View is northwest. A lake of approximately 140 surface acres in size was drained so that this pump station could be constructed. July, 1977." Bottom: caption: "Plate 23. The Valdez Terminal, constructed in coastal forest (MQ)

ructed in coastal forest (MQ) and shrub thickets (HMQ), adjacent to Valdez Arm in Prince William Sound. Oil storage tanks can be seen on the uplands with loading docks for the oil tankers extending into saltwater. June, 1976." 532



The study area did not include the Prudhoe Bay oil and gas fields and related developments. A few TAPS-related developments were located outside the study area as determined by the availability of aerial imagery. These included a portion of Galbraith Camp (Alignment Sheet [A.S.] 114) and its associated access road, material site (M.S.) 114A-2, Isabel Camp (A.S. 34), and the 56 mile-long TAPS road (now called the Yukon Highway).

The TAPS traverses eight of twelve physiographic provinces of Alaska. The Brooks Range, the Alaska Range, and the Chugach Mountains are crossed. The TAPS north of the Brooks Range lies in the zone of continuous permafrost. From the south slope of the Brooks Range through the interior of Alaska, the TAPS is in an area of discontinuous permafrost. Sub-surface ice bodies and ice-rich soils are widely distributed in these northern and interior regions. After crossing the Chugach Mountains through Thompson Pass, permafrost in the study area is sporadic or nonexistent (Wahrhaftig 1965). Over 600 streams are affected by the TAPS with nearly 400 documented as fish streams. Some major drainage systems crossed by the oil pipeline are the Sagavanirktok, Yukon, Tanana, Gulkana, Tonsina, and Lowe Rivers. Multiple crossings occur in several rivers (e.g. Sagavanirktok, Atigun, Dietrich, Middle Fork Koyukuk, Little Tonsina, and Tsina). Ponds and lakes are prevalent in many portions of the study area. The TAPS spans a wide range of climatic conditions. Average annual precipitation ranges from less than eight (8) inches on the Arctic Coastal Plain to 12-16 inches in the interior to greater than 60 inches in the coastal area of Valdez. Mean annual temperatures vary from 10°F north of the Brooks Range, 25°F in the interior, and 34°F in the southern portion. The entire TAPS is subject to periodic seismic activity with the greatest potential for earthquake-induced damages to occur in the interior and southern regions. The oil pipeline crosses the Denali Fault (A.S. 38) south of Lower Miller Creek in the Alaska Range.

536

Much of the study area (e.g. Brooks and Alaska Ranges and the Chugach Mountains) was glaciated during the late Pleistocene epoch (Wahrhaftig 1965). Today only a few small segments of the study area have glaciers which are in relatively close proximity to the TAPS. Most noteworthy are the Black Rapids Glacier in the Alaska Range (A.S. 39) and Worthington Glacier in the Chugach Mountains (A.S. 6). The oil pipeline passes within 700 yards of the latter.

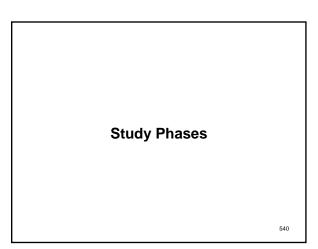
537

535

A large portion of the study area was relatively un-developed before construction of the TAPS. Although road-less prior to 1974, the study area north of the Yukon River through the Brooks Range had experienced very limited exploitation and development...a small gold-mining settlement in the Brooks Range, still exists from the early 1900's. The largest communities intersected by the oil pipeline are Fairbanks, Delta Junction, and Glennallen. The pipeline terminal is located across Valdez Arm from the town of Valdez. The Richardson Highway parallels the TAPS from Valdez to Fairbanks.

538

Vegetation in the study area changes considerably from north to south. The area north of the Brooks Range is tundra. The northernmost stand of trees in the study area is white spruce (Picea glauca) and is located south of the Continental Divide in the Brooks Range (A.S. 108). Boreal forests exist from the south slope of the Brooks Range through the interior. Coastal forests occur south of Thompson Pass in the Chugach Mountains (A.S. 5). Tree line generally occurs from 2,000 to 3,000 feet elevation. Alpine areas are present in all previously mentioned mountain ranges. Wetlands and shrub communities are found throughout the study area.




Two study phases were conducted simultaneously in this evaluation. The "quantitative" phase concerned identification and delineation of wildlife habitats on pre-construction aerial photographs so that TAPS construction-related impacts could be quantified from post construction imagery. The "qualitative" phase involved an assessment of each habitat type in relation to its ability to provide the life-support requirements for selected wildlife families and species. Prior to the initiation of either phase, it was necessary to develop a habitat classification system based on vegetation parameters. Minor refinements of the classification system were made during the early stages of the quantitative phase to compensate for variations in image quality.


541


# **Habitat Classification** 542


Time and manpower constraints associated with this evaluation neces sitated the formulation of a habitat classification system which would be comprehensive in terms of applicability to the study area as well as expedient relative to implementation. A broad classification system was developed consisting of twelve basic types.

Coastal Forest (01) In relation to the TAPS, this habitat type occurs only in those southernmost areas directly affected by maritime influences. The landscape is characterized by steep rough terrain, narrow valleys, and glacial outwash streams.



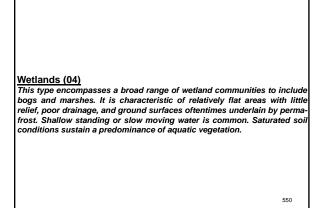










<u>Above</u>: caption: "Plate 3. Spruce Woodland; a few miles north of Dietrich Camp (A.S. 104) in the Brooks Range. Note two sleeping grizzly bears (Ursus arctos) in center of photo." 549








and old avalanche tracks, and in recently burned areas. The thickets are often extremely dense and species composition ranges from pure to mixed stands of tall shrubs with dense understories of low shrubs, herbs, mosses, and lichens.











<u>Above</u>: caption: "Plate 6. Riparian Willow; bordering Fish Creek (A.S. 33), a major tributary to the Gulkana River between Paxon and Summit Lakes in 555 the Alaska Range."




Subalpine is often found as a narrow band between some of the previously described habitat types and alpine tundra. Under those circumstances, it was not considered as a separate habitat type in this evaluation. Where subalpine exists as a major and relatively wide transition zone, it was recognized as a distinct habitat type. Subalpine commonly occurs on dry uplands adjacent to or just above treeline.


556




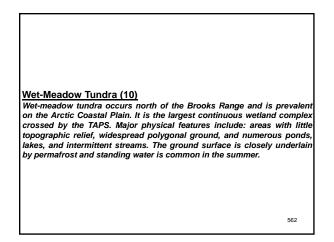


dry-land sedges, and lichens present.












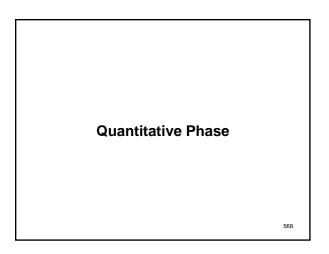













#### Post-construction Imagery

In order to compare pre- and post-construction imagery, panchromatic black and white negatives (scale 1:36000), taken aerially in June and July 1976, were enlarged approximately six times using a commercial enlarger. By using a pre-construction image of the same area as an enlarging guide, post-construction imagery of the same scale was produced. This was done to allow the direct comparison of pre-construction habitat type overlays with enlarged post-construction imagery. Post-construction imagery of the TAPS consisted of 362 panchromatic black and white photographic enlargements with an approximate scale of 1:6000.

569

### Areal Calculation of Construction-Related Impacts

Following identification of construction-related impacts on post construction imagery, the pre-construction habitat type overlays, having the same scale as the post-construction imagery, were aligned with the appropriate post-construction image. In this manner, the pre-construction overlays revealed the habitat types prior to TAPS construction. Having identified the type of construction impact, the limits of that impact, and the habitat types altered, an electronic planimeter/calculator with a variable scale function was used to calculate the areal extent of construction impacts.



Biological Parameters For each selected wildlife species, a detailed literature review was conducted to compile available data concerning habitat requirements and preferences. The information was categorized by three basic biological parameters (food, cover, and reproduction) and analyzed for each wildlife species. A fourth parameter, migration/movement, was included initially, but was dropped from the evaluation due to insufficient information in the literature relative to habitat types.

Findings 574

573

#### Habitat Typing

As a result of cover typing the study area on pre-construction aerial photographs, a mosaic of habitat types was produced which is equivalent to approximately 2,150 square miles. This area is equal to approximately 1.37 million acres (an area slightly larger than the State of Delaware).

575


#### Construction-Related Impacts

As previously noted, summary sheets of TAPS construction-related im-pacts on terrestrial wildlife habitats are contained in Appendix II. The impacts are recorded by pipeline construction section (Figure 2) and land ownership. It should be re-emphasized that a conservative approach was used in determining TAPS impacts. Also, construction of the TAPS was not complete at the time (July, 1976) the "post-construction" photographs were taken. The author estimates that approximately 95% of the surface disturbances associated with TAPS construction occurred prior to July, 1976. A few of the twelve pump stations (Plates 27 & 28) had not been constructed or were partially constructed (e.g. Pump Stations 2 and 7) Numerous spur dikes (Plates 24 & 29) were not constructed, particularly in Sections 5 and 6. A few material sites (Plates 29 - 34) were expanded after the photography date. The facilities at the Valdez Terminal (Plate 23) were not complete. The Haul Road (Plates 15, 16 & 21) access roads (Plates 21, 32, & 34), work pad (Plates 17-21 & 24)and camps (Plates 25 & 26) had been constructed.




Left: caption: "Plate 28. Pump Station 9 which was construct ed in spruce-deciduous wood land (HMQ) and spruce wood land (LMQ) in A.S. 44, Section 2. View is east. The work pad ioins the north and south sides of the site (about 43 acres). June, 1977."

Bottom: caption: "Plate 24. Spur dike construction (dozer on 'nose' of dike) and river crossing staging area on the Hammond River, A.S. 101, Section 5. The pipeline crosses the Middle Fork Koyukuk River in the upper right corner of the photo. View is north. Haul Road is to the west of the pipeline. June, 1976." 577




Top: caption: "Plate 29. M.S. 101-1 located in and adjacent to the MiddleFork Koyukuk River in A.S 101, Section 5. The southern por tion of the site has clear ponded water while the northern aliquot (right side of photo at end of (right side of prioric at end of access road) is nearly all sub-merged by flowing water. The work pad intersects armored sput dikes. June 1976." Bottom: caption: "Plate 30. M.S 106-2 located in the Dietrich River floodplain, A.S. 106, Section 5. This material site destroyed pri-marily riparian willow (HMQ). It was mined deep on the south end to provide overwintering habitat for fish. Open trench for below ground pipe and the Haul Road



Top: caption: "Plate 31. M.S 112-3.1 and a disposal area built in tussock tundra (MQ) and alpine tundra (LMQ) on the north side of the Brooks Range, A.S. 112, Section 5. View is north. An access road leads to site. Work pad lies between the Atigun River and the Haul Road in photo background. June, 1976."

Bottom: caption: "Plate 32 M.S. 108-2 located primarily in subalpine (MQ) habitat, A.S. 108. Section 5. An access road from the Haul Road was constructed through shrub thicket (HMQ) and spruce woodland (LMQ). View is west. June, 1976.' 579




Top: caption: "Plate 33. M.S 105-1 adjacent to Snowder Creek, A.S. 105, Section 5 This upland site was located in spruce woodland (LMQ) View is north. The work pad forms the eastern border of this material site. June, 1976." <u>Bottom:</u> caption: "Plate 34. Material site located in the floodplain of the Sagavanirktok River, Section 6. View is west toward the pipeline and Haul Road. Note access road to site. Riparian willow (HMQ) and unvegetated flood-plain (LQ) habitats were most aff ected by this mining oper ation. Over 5,200 surface ac res were mined in the Sag avanirktok floodplain. 580 July, 1977.'




<u>Top</u>: caption: "Plate 17. A section of work pad and completed below-ground pipeline through coastal fores (MQ) in A.S. 2. Section 1. The line is buried on the righ side with the driving surface on the left. June 1977." Bottom: caption: "Plate 18. A section of above-ground (el-evated) pipeline constructed

in spruce-deciduous wood land (HMQ) in A.S. 21, Se ction 1. A staging area on the south bank of the Tazlina River can be seen in the center of the photo. Note the thermal radiators used to dissipate heat atop the vertical support members (VSM's). The 48 inch pipe is encased in a galvanized cov ering and attached to steel, sliding 'shoes' which rest upon cross members. June, 1977." 581



Top: caption: "Plate 19. Worl pad and elevated pipeline built through wetlands (HQ) in A.S 103, Section 5. View is north. Cross-drainage is from east to west; note ponding on right side of pad. June, 1977." Bottom: caption: "Plate 20. section of work pad through wet-meadow tundra (HQ) in A.S. 137, Section 6. View is north. The fuel gasline can be seen on the west side of the pad with the 48" pipeline on the right side. Both segments of pipe are resting on wooden cribs prior to installation. Note ponding on west side of pad throughout photo. June. 1976." 582





Top: caption: "Plate 25. Five-mile Camp built in spruce-deciduous woodland (HMQ) approximately five miles north of the Yukon River in Section 4. Elevated pipeline, the Haul Road, and the camp airstrip can be seen near the top of the photo. June, 1977."

Bottom: catter, 1977. Bottom: caption: "Plate 26. Chandalar Camp built in subalpine (MQ) and riparian willow (HMQ) habitats, A.S. 109, Section 5. View is north toward the Continental Divide in the Brooks Range. Access roads from the Haul Road can be seen coming down to the work pad in the North Fork of the Chandalar River. The camp airstrip is located between the work pad and M.S. 109-3 (right side of photo). June, 1976." 584

#### Impacts By Land Ownership

Approximately two-thirds of the lands crossed by TAPS were federally owned. Slightly less than one-third were state lands, and the remaining lands were privately owned. Federal Lands

Of all habitat types on federal lands in Section 1, spruce-deciduous woodland (HMQ) received the largest impact. Unvegetated floodplain (LQ) and spruce woodland (LMQ) were the most affected habitat types in Section 2. Spruce-deciduous woodland (HMQ) received over 50% of the total impacts in Section 3. The greatest impacts in Section 4 were to spruce woodland (LMQ) and spruce-deciduous woodland (HMQ). The most significant quantitative habitat loss (905 acres) for riparian willow (HMQ) occurred in Section 5, and 2,276 acres of tussock tundra were destroyed in Section 6. A total of 1,269 acres of wetlands (HQ) and 170 acres of wet-meadow tundra (HQ) were damaged by TAPS construction on federal lands.

586

### State Lands

The greatest impacts (combined 63%) of TAPS construction on state lands were to unvegetated floodplain (LQ) and wet-meadow tundra (HQ). There were no state lands in Section 5 and the minor impacts (5 acres) shown for Section 4 reflect that this section was nearly all federal land. Section 6 accounted for over 59% of the total impacts of TAPS on state lands. In Section 1, coastal forest (MQ) was affected more than any other habitat type with 409 acres removed. The impacts in Section 2 were relatively evenly distributed. Spruce-deciduous woodland (HMQ) and spruce woodland (LMQ) bore the greatest losses in Section 3.

587

585

#### Private Lands

The most significant impacts of TAPS construction on private lands occurred at the Valdez Terminal where 129 acres of coastal forest (LMQ) and 517 acres of shrub thicket (HMQ) were lost. Although TAPS impacts on freshwater and marine environments were not evaluated in this study, approximately 80 acres of intertidal marine habitats were filled at the Valdez Terminal site. Thus, the total impact of the Valdez Terminal was about 726 acres, as of July, 1976. Shrub thicket (HMQ) received the greatest impacts on private lands. Impacts on spruce-deciduous woodland (HMQ) totaled 408 acres with the majority of these losses occurring in Sections 2 and 3.

#### Summary

A summary of the overall habitat losses by land ownership is shown in Table 4. Agricultural land (LQ) was more adversely affected by TAPS on private lands (28 acres) than on either state or federal lands. Coastal forest (LMQ), wet-meadow tundra (HQ), and unvegetated floodplain (LQ) incurred their greatest losses on state lands. Seventy-eight percent of the impacts on spruce-deciduous woodland occurred on federal lands. Losses of riparian willow (HMQ) and tussock tundra (MQ) on federal lands amounted to 86.7% and 99.5%, respectively, of the total impact on these habitat types. Overall, federal lands had 66.7% of the total TAPS impacts with 28.9% of the impacts on state lands and 4.4% on private lands.

589

Habitat Type	Federal Lands	State lands	Private Lands	Subtotal
Coastal Forest (NQ)	-0-	409	177	586
Spruce-Deciduous Woodland (HMQ)	4957	958	408	6333
Spruce Woodland (LMQ)	3580	547	82	4209
Watlands (90)	1269	334	29	1632
Shrub Thicket (HHQ)	387	484	592	1463
Riparian Willow (SMQ)	21.05	320	-0-	2425
Subalgine (MQ)	1465	251	-0-	1716
Alpine Tundra (LMQ)	293	40	-0-	333
Dussock Tundra (MQ)	2720	14	1	2735
Vet-Meadow Tundra (HQ)	170	1352	-0-	1522
Unvegetated Floodplain (10)	3982	4376	58	8416
Agricultural Land (LQ)	1	4	_28	33
Subtotal	20939	9089	1375	Total 31403
Subtotal	20939	9089	1375	

590


#### Impacts By Construction Section

The approximate linear distance of each TAPS construction section is as follows: Section 1 - 150 miles, Section 2 - 150 miles, Section 3 - 142 miles, Section 4 - 138 miles, Section 5 - 75 miles, and Section 6 - 145 miles. In reviewing TAPS impacts by construction section, it is important to remember the length of the sections relative to the quantitative impacts. It also is beneficial to keep in mind the distribution of habitat types as previously discussed. The largest area of disturbance occurred in Section 6 (Table 5) with the loss of 10,900 acres of terrestrial wildlife habitat. This is equivalent to 34.7% of the total TAPS impact to terrestrial habitats. When comparing the linear extent of the construction sections to the amount of lost habitats, Sections 1 and 3 had the least quantitative impacts. It is important to note that these two sections had the most developed facilities prior to the TAPS. The total number of surface acres damaged for each habitat type relative to the percent of total impact is shown in Table 6. Unvegetated floodplain (LQ) received the greatest overall impacts, followed by spruce-deciduous woodland (HMQ) and spruce woodland (LMQ). Agricultural land (LQ) and alpine tundra were the least affected habitat types. 591

			Const	ruction Ser	tion			
Habitat Type	<u></u>	_1_	_2	3	4	,3	6	Subtota
Constal Forest (HQ)	129	457	-					586
Spruce-Deciduous Woodland		1875	687	1670	1637	464		6333
(HMQ) Spruce Woodland (LMQ)		210	1082	718	1793	416		4209
Wetlands (EQ)		225	246	334	425	231	171	1632
Shrub Thicket (HMQ) -	517	437	192	11.0	133	62	12	1463
Riparian Willow (HMQ)		-0-	195	-0-	82	905	1243	242.5
Subalpina (HQ)	-0-	-0-	841	15	711	149	-0-	1716
Alpine Tundra (1200)	-0-	40	-0-	+0+	23	246	24	333
Tuesech Tundre (192)				100	206	239	22.90	2735
Wet-Headow Tundra (HQ)						-	1522	1.522
Unvegetated Floodplain (LQ)		313	1545	71	76	773	5638	8416
Agricultural Land (LQ)		_4	_1	28				33
Subtotal	646	3561	4789	2946	5076	3485	10900	<u>Total</u> 31403
*Terminal								
<u>bove</u> : caption: o Terrestrial Hal				•	own ir	n acre	es)	592

Habitat Type	Impacts (Acres)	Percent of Total Inpact
Coastal Forest (NQ)	586	1.9
Spruce-Deciduous Woodland (HNQ)	6333	20.2
Sprune Woodland (LMQ)	4209	13.4
Watlands (HQ)	1632	5,2
Shrub Thicket (HMQ)	1463	4.7
Riparian Willow (HNQ)	2425	7.7
Subalpine (MQ)	1716	5.5
Alpine Tundra (LMQ)	333	1.0
Tussock Tundra (HQ)	2735	8.7
Wat-Maadow Tundra (HQ)	1522	4.8
Unvegstated Floodplain (LQ)	8416	26.8
Agricultural Lend (LQ)	33	_0.1
Total	31403	100.0

<u>Above</u>: caption: "Table 6. Summary of Impacts on Terrestrial Habitat Types."



-0 <u>-0-</u>	<u>1</u> -0-	2	3	<u> </u>	5	6	Subtotal
	-0-						
		-0-	-0-	1432	841	1478	3751
-0-	1899	2160	1774	1731	1097	1949	10610
-0-	144	111	24.5	276	76	344	1196
-0-	181	124	75	134	83	148	745
-0-	80	154	89	41	-0-	121	485
-0-	746	1575	552	1159	1268	6528	11828
-0-	276	239	97	32	4	49	697
-0-	47	136	-0-	27	23	1.6	247
646	188	292	114	244	93	267	1844
646	3561	4789	2946	5076	3485	10900	Total 31403
areas, guid	ebanke, ut	identified	impacted	areas, and	the Valde	sz Terminal	facilities
s 15. 16	6. & 17	) was	constr	ucted	in Se	ctions 4	4.5.an
	-0- -0- -0- <u>616</u> 616	-0- 181 -0- 80 -0- 746 -0- 276 -0- 47 <u>646 288</u> 646 3561 *******, guidebanks, un	-0- 181 124 -0- 80 154 -0- 746 1575 -0- 276 239 -0- 67 134 <u>646 188 292</u> 646 3561 4789 rreas, guidebanks, unidentified <b>5 15, 16, &amp; 17) was</b> 6	-0- 163 234 75 -0- 80 154 89 -0- 746 1575 352 -0- 276 239 97 -0- 47 134 -0- 646 3561 4789 2946 rreas, guidebacks, unidentified impacted 5 15, 16, & 17) was constr	-0- 181 124 75 134 -0- 80 154 89 41 -0- 746 1575 522 1139 -0- 276 239 97 32 -0- 47 134 -0- 27 646 188 292 114 244 646 3561 4789 2946 5076 rrees, guidebanks, unidentified impacted areas, and 5 15, 16, & 17) was constructed	-0- 181 124 75 134 83 -0- 80 134 89 41 -0- -0- 746 1373 532 1139 1264 -0- 276 239 97 332 4 -0- 47 134 -0- 27 23 646 188 <u>.972 110</u> 244 <u>93</u> 646 3561 4789 2946 3076 3485 rreas, guidebunks, unidentified fepatied areas, and the Valde 5 15, 16, & 17) was constructed in Sec	-0-         181         124         75         134         83         148           -0-         80         134         89         41         -0-         121           -0-         746         1575         552         1159         1266         6528           -0-         726         239         97         32         4         49           -0-         47         134         -0-         27         23         16           646         188         292         116         264         92         267


			Construc	tion Secti	lon		
Construction Activity	_ <u>T^</u>	_1	2	3	_4	_5	_6
iaul Road	0.0	0.0	0.0	0.0	28.2	24.1	13.6
Jork Pad	D.D	53.3	45.1	60,2	34.1	31.5	17.9
Access Roads	0.0	4.0	2.3	8.3	3.5	2.2	3.2
lezps	0.0	5.1	2.6	2.6	2.7	2.4	1.4
Pump Stations	0.0	2.2	3.2	3.0	0.8	0.0	1.1
Interial Sices	0.0	21.0	32.9	18.7	22.8	36.4	59.9
isposal Sites	0.0	7.8	5.0	9.3	0.6	0,1	0.4
pur Dikes	0.0	1.3	2.8	0.0	0.5	0.6	0.1
Hiscellaneous**	100.0	5.3	6.1	3.9	4.8	2.7	2.4
Total.	100.0	100.0	100.0	100.0	100.0	100.0	100.0
Terminal							
*Includes sirfields, stag facilities located on up	ing sreas, gui landa.	iebanks, u	nidentifie	d impacted	areas, a	nd the Va	ldes Termin

Construction Activity	Impacts (Acres)	Percent of Total Inpact
aul Road (H.R.)	3751	11.9
ork Pad (W.P.)	10610	33.8
ccess Roads (A.R.)	1196	3.8
unpa	745	2.4
omp Stations (P.S.)	485	1.5
aterial Sites (M.S.)	11828	37.7
ispesal Sites (D.S.)	697	2.2
pur Dikes (S.D.)	247	0.8
iscellaneous# (Misc.)	_1866	
Total	31403	100.0
Includes sirfields, staging sres facilities located on uplands.	a, guidebanks, unidentified impacted	ereas, and the Valder Terminal
oove: caption: "Ta	able 9. Summary of	Construction-Relat
pacts."		

				Const	ruction A	ctivity				
Habitat Type	<u>H.R.</u>	W.P.	A.R.	Carps	P.5.	×.s.	D.5	5.D.	Mise.	Subtot
Coastal Forest (MQ)		271	19	40		71	55	1	129	586
Spruce-Deciduous Woodland	481	2896	31.6	269	231	1653	207	25	255	6333
(10NQ) Spruce Woodland (LNQ)	746	2220	211	57	61	491	167	45	211	4209
Getlands (EQ)	257	958	94	36	3	63	58	6	157	1632
Shrub Thicker (ENQ)	92	379	42	37	12	251	58	26	566	1463
Riparian Willow (HNQ)	208	745	84	41	16	1154	24	24	129	2425
Subalpine (192)	215	854	92	68	36	318	77	26	30	1716
Alpine Tundra (LMQ)	146	116	4	3	-0-	48	5	8.	7	333
fussock Tundra (NQ)	1047	626	135	79	62	523	16	1	46	2735
Vet-Meadow Tundra (HQ)	507	778	87	49	55	4	17	1	24	1522
Invegetated Floodplain (LQ)	52	559	112	66	9	7227	13	88	290	8416
Agricultural Land (LQ)		8	0-	-0-	0-	25	0_		0	33
Subtotal	3751	10610	1196	745	485	11828	697	247	1864	Total 31403
The overall in to the twelve of the constru in Table 9. Above: caption:	hab uctio	itat ty on ac	/pes tivitie	are s s foll	how low t	n in 1 the al	able bbrev	10. 1 viatio	The n ns de	ame


An analysis was conducted of the habitat evaluation findings and the land requirement estimates contained in the final environmental impact statement (FEIS) for the TAPS. The FEIS estimated that 61.3 square miles or about 39,232 surface acres would be directly involved in the construction of TAPS (U.S. Dept. Int. 1972). About 43.4 square miles (27,776 acres) were considered to be permanent or long-term impacts. The remaining 17.9 square miles (11,450 acres) were categorized as temporary impacts. The FEIS estimated that approximately 67.5 million cubic yards of gravel would be needed to construct the TAPS including the Haul Road. Each pump station would require approximately 50 surface acres and the Valdez Terminal would destroy about 910 acres. Gravel and quarry sites were estimated to total 5,760 acres. By extrapolating the quantitative data in Table 9, comparisons were made between the FEIS estimates and JFWAT's findings concerning surface impacts by the various construction activities (Table 11). An extrapolation of JFWAT's findings was necessary because the findings do not reflect the total "as-built" impacts due to incomplete post-construction imagery, or certain construction imagery). The "difference" column represents the numerical difference in acres between the FEIS estimates and JFWAT's findings.

Construction Activity	FEIS Estimates	JFWAT Findings*	Difference
Haul Road	8780**	- 4000***	-4780
Work Fad	14065	10800	=3265
Access Roads	2770	1250	-1520
Campa	1190	800	-390
Pump Stations	703	610	-93
Material Sites	5760	12200	+6440
Disposal Sites		715	+715
Spur Dikes	-	400	+400
Valdez Terminal	910	825	-85
Niscellaneous	5037****	1900	-3137
Totals	39215	33500*	-5715
*Indicates extrapolation of	data from Table 9.		
**Based on the 200 foot rig of direct surface impacts	st-of-way parmanently dedice	ited for the Haul Road; d	ces not reflect estimates
***Direct surface impacts wi about 88 feat.	Lthin the 200 foot right-of-	way. Average width of H	aul Road disturbance is
sasaIncludes temporary and p	permanent airfields, communi	cation sites, and materi	al storage sites.
arious wildlife specie Plate 22).	es have been ob	served feeding	in revegetated area
ove: caption: "Table 1 JFWAT Findings (impa		FEIS Estimated 1	APS Impacts 600



Left: caption: "Plate 22. Bull moose (Alces alces) feeding on revegetated grasses growing on a small spoil area adjacent to the Haul Road in A.S. 105, Section 5. View is south, down the Dietrich River Valley in the Brooks Range Moose, grizzlies and black bears, and caribou were often seen feeding on successfully revegetated areas. Sep. 1976.

601



JFWAT's terrestrial habitat evaluation dealt strictly with the physical impacts of TAPS construction on terrestrial wildlife habitats. This included those areas destroyed by permanent facilities as well as temporary use areas where surface disturbances occurred. No attempt was made to evaluate effects of pipeline construction on wildlife populations or behavior. Some examples of adverse effects of TAPS construction not covered in this evaluation include:

(1) noise, (2) dust,

(3) harassment of wildlife (especially grizzly bears, Dall sheep, moose, and caribou) by aircraft and vehicles,

(4) blasting,

- (5) animal feeding (particularly bears, wolves, and foxes),
   (6) attraction of wildlife to camp refuse areas,
- (7) interruptions in normal migration and movement patterns,
- (8) illegal hunting, and
- (9) other human disturbances.

The impacts on wildlife habitats resulting from construction-related fuel spills, crude oil spills (Plate 13), man-caused thermal erosion (Plate 14) snow pads, and winter trails were not evaluated. 603



Top: caption: "Plate 13. Crude oi spill on wet-meadow tundra (HQ) in A.S. 133, Section 6. Sorbent and containment booms are in place around the spill area. The fenced structure (left portion of he pad) is Valve No. 7 which was the source of the spill. View is east toward the Sagavanirktok River. August, 1978." Bottom: caption: "Plate 14. Re-sults of thermal erosion downslope of a Haul Road culver (station Nos. 2307 & 92) in A.S 103, Section 5. Material eroded directly into a side channel of the Middle Fork Koyukuk River. This type of erosion occurred at sev eral locations in A.S. 102, 103 and 105. June, 1976." 604

Construction camps ranged in size from about 25 acres to 50 acres. Camp airstrips and associated facilities varied in size from about 10 to 75 acres Pump stations required between 38 and 55 acres per site. The Haul Road was built in the northern sections for three main purposes:

As previously shown, construction of the Haul Road caused some of the most significant adverse impacts to high, high-medium, and medium quality wildlife habitats (Table 10). Continuing secondary impacts to wildlife habitats associated with the Haul Road include drainage alterations aufeis, erosion, and fuel spills.

605

Future construction projects which require large amounts of gravel can be expected to cause significant widespread damages to terrestrial wildlife habitats which are part of major river floodplains, particularly in arctic regions. Secondary impacts resulting from hydrologic changes also can be anticipated. These state ments are based on the following:

(1) either the gravel sources are located primarily in floodplain areas, or

(2) the gravel sources are easily obtainable in the floodplain areas and approving officials concur with their exploitation in lieu of alternative sources.

Borrow materials (i.e. gravel, shotrock, etc.) from nearly 300 material sites were used to construct the Haul Road, work pad, access roads, spur dikes, camp pads and other features of the TAPS. Burger and Swenson (1977) reported that app roximately 61 million cubic yards of material had been extracted for TAPS const ruction purposes as of February, 1976. This information, coupled with the know ledge that approximately 11,828 acres of terrestrial habitat were altered to obtain this quantity of material, clearly indicates that siting of material sites is critical in minimizing unnecessary adverse impacts to wildlife habitats. This is especially important when material sites are used during construction and throughout the operation phase of a project. Numerous TAPS material sites will be used during the operational phase for maintenance activities (e.g. Haul Road, work pad, and spur dikes).

<sup>(1)</sup> provide ground access for the logistical support of TAPS construction north of the Yukon River,

<sup>(2)</sup> provide easy access to the oil pipeline and related facilities during the operation and maintenance phase of the TAPS, and

<sup>(3)</sup> provide an overland transportation corridor to the Prudhoe Bay oil and gas fields and for future developments.

Proposed access routes were evaluated first for actual need and proximity to adjacent access roads. Following justification of a particular access road, its proposed alignment was scrutinized with respect to potential adverse environmental impacts and possible difficulties from a construction standpoint. In several instances, proposed access roads were moved to alternate locations or shifts made in the original alignments to avoid unnecessary loss of higher quality wildlife habitats.

Both industry and government used the inter-disciplinary approach dur

ing the planning phase of the TAPS. This approach also was used to

varying degrees during TAPS construction. There was, however, little biological input into the alignment planning and construction of the Haul Road. TAPS impacts on wildlife habitats were quantitatively less than the

(1) government design review and field monitoring of TAPS construction

(2) a generally comprehensive and enforceable set of stipulations designed

FEIS predictions because of two basic reasons:

on an inter-agency/inter-disciplinary basis, and;

to ensure pipeline integrity and protect environmental values

607

Adverse impacts on wildlife habitats undoubtedly would have been greater had there not been government surveillance and enforcement of environmental and technical stipulations for construction and operation of the TAPS. There were many instances, during the construction of TAPS, where construction philosophies did not coincide with the best means for ensuring environmental protection. For example, most contractors wanted a normal work pad width for convenience at a small stream crossing rather than a "necked down" pad which would have decreased the destruction of riparian vegetation and minimize instream disturbances. Many contractors would have preferred to place overburden spoil from a newly opened floodplain material site into an adjacent wetland, stream channel, or floodplain rather than take the spoils to a mined-out, upland material site for disposal. The fact that sufficient erosion controls were not implemented, in many instances, until the summer of 1977 clearly indicates that environmental protection was oftentimes precluded by construction schedules.

Factors which play significant roles in the selection of material site lo

cations are the availability of borrow materials that meet construction

specifications, economics, potential difficulties associated with mining the materials, and environmental consequences. If severe impacts to wild-

life habitats are to be minimized in future projects, it is imperative that

proposed material site locations be evaluated by a process similar to that

discussed above for roads and other project-related facilities.

610

The TAPS is an unprecedented "working model" of the environmental successes and failures of a major construction project in subarctic and arctic environments. Knowledge gained from TAPS is applicable to virtually all types of future construction projects. As time progresses, the long-term impacts and cumulative ramifications of TAPS on wildlife resources will become more apparent. Government and industry both have the responsibility and opportunity to work together to ensure that the expanding TAPS information base is used to benefit public wildlife resources which are threatened by the TAPS' operation phase, as well as future developments in the State of Alaska.

611

609

**Recommendations** 

JFWAT's terrestrial habitat evaluation resulted in numerous recommen dations, some are applicable to the TAPS' operational phase and others to future development projects in Alaska. Recommendations are sep-arated into four categories.

613

- ndations possibly the most crucial for protecting wildlife
- threatened by major projects: (a) During all phases of project development, an inter-age cy/inter-disciplinary appro must be used to evaluate the potential adverse impacts of all project features on wildlift habitats. Examples of projects are: new facilities in the Prudhoe Bay oil and gas fields, oi development in the Kuparuk region, Susitna Hydroelectric Project, and the propose
- Alaskan qas pipeline. (b) Govern nent agencies must ensure that comprehensive terrestrial (and aquatic) habita
- (b) Government agencies must ensure that comprehensive terrestrial (and aquatic) habitat evaluations of proposed project areas are conducted to identify wildlife (and fish) habitats in terms of quantity and quality.
   (c) Emphasis must be placed on these evaluations during the preliminary planning and design stages prior to the construction phase.
   (d) Results of inter-disciplinary evaluations must be incorporated into project designs to ensure the protection of wildlife habitats.
   (e) Regardless of the habitat type, unnecessary and avoidable

- acts must be eliminated. (f) When adverse impacts are unavoidable, the least enviro tallv dar

(g) Mitigative measures must be applied consistently throughout project developmen (e.g. alignment shifts, minimum pad widths, use of environmentally acceptable existing facilities, adequate cross drainage, proper waste disposal, and rehabilitation/restoration o disturbed cross). disturbed areas).

(h) The project sponsor(s) should be required to adequately compensate for all significan unmitigated losses of public wildlife resources as determined by government resource aencies 614

2. Recommendations for the TAPS' operational phase:

(a) Periodic government surveillance of TAPS and stipulation enforcement mus continue to ensure the protection of project-affected wildlife resources. (b) APSC's oil spill contingency plans, equipment, and procedures must b

periodically reviewed and updated. (c) APSC should continue to implement rehabilitation and restoration me until natural vegetation communities have clearly reestablished on previously disturbed areas. Special attention should be given to restoring riparian willow

(HMQ) and shrub thickets (HMQ), especially in Sections 5 and 6. (d) Government resource agencies, in cooperation with APSC, should continue studies of the TAPS' revegetation program to determine what measures and procedures were successful for different site conditions. A detailed analysis of habitat regeneration should be conducted every fifth year (at a minimum) during the operation phase. This will assist in determining whether or not adequate rehabilitation is taking place.

(e) Resource agencies must work with the Alaska Department of Transportation (ADOT) and APSC to identify locations along the Haul Road and work pad where drainage alterations, caused by gravel pads, are affecting adversely terrestrial wildlife habitats (e.g. thermal erosion, aufeis, pending, and downslope dewatering of wetland communities). It is the responsibility of the land managing agencies to ensure that corrective actions for minimizing further damages are impl mented in a timelv manner. 615

#### (f) Resource agencies must conduct site-specific evaluations of the effects of gravel pads on wetlands (HQ), wet-meadow tundra (HQ), and associated biota. This is particularly important in areas of the Arctic Coastal Plain where oil and gas developments have increased significantlv in the last five years.

(g) Abandoned access roads, camp pads, and airstrips should be used whenever technically feasible, as material sources for maintenance oper ations in lieu of expanding or initiating new operational material sites.

(h) Once operational material sites are depleted, they must be rehab ilitated immediately. Revegetation measures must be applied by the end of the next growing season following the last use of the sites.

(i) If habitats damaged by TAPS construction and operation do not eestablish or major spills of crude oil severely affect wildlife habitats compensation measures must be required of APSC to offset serious losses of wildlife resources

616

#### 3. Recommendations for future oil and gas pipelines: (a) See 1 (a-h) above.

(b) Existing facilities, unless they have been found to be environ-mentally unsound, should be used to the greatest extent possible in lieu of damaging additional wildlife habitats. These decisions must be based on an inter-disciplinary review of potential adverse effects of existing and proposed facilities.

(c) The potential for cumulative adverse impacts (e.g. effects of two parallel pipelines on caribou migrations, multiple drainage alterations etc.) must be analyzed and appropriate actions taken to ensure that these impacts are minimized.

(d) The use of snow pads for construction of pipelines and resulting impacts on terrestrial wildlife habitats should be further researched. (e) An inter-agency/inter-disciplinary surveillance organization must be

implemented to review project designs, monitor project construction, and enforce environmental and technical stipulations so that impacts to wild life habitats can be minimized throughout the project.

617

endations for future, non-pipeline, development projects including roads, w elated projects, and mining:

(a) See 1 (a-h) above.
(b) Conduct terrestrial and aquatic habitat evaluations in preliminary planning stages fo Il sites being considered, including alternatives.
(c) Analyze proposed road alignments, material sites, and other development activities

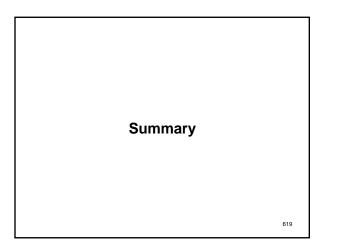
(c) Analyze propose road anyments, material sites, and other development advine during planning, construction, and operation phases to identify temporary and permanen commitments of terrestrial wildlife habitats. (d) Ensure that mitigative measures for unavoidable adverse impacts are incorporate

to project designs and implemented during the construction, operation, and termination hospect consistent and implemented units the periodically monitored during operations is that unforeseen environmental impacts (e.g. drainage alterations and subsequent advers effects on vegetation) can be corrected in a timely manner without unnecessary habita losses for the project duration.

(e) Temporary-use facilities (e.g. construction camps, airfields, equipment storage areas must be placed in environmentally sound locations which can be easily rehabilitated a completion of use. Recognize that temporary use of a habitat does not necessarily mea-temporary disturbance. Some habitats are difficult, if not impossible, to restore (e.g. alpine temporary disturbance).

(i) Restoration and revegetation measures may not be effective.
 (i) Restoration and revegetation measures must be applied to disturbed areas construction or use of those areas is completed.

(g) Prior to construction, project sponsors should be required to post bonds which include assessments for potential damages to public wildlife resources. Funds for re-establishing wildlife habitats (both quantity and quality) also should be included. 518 618



A classification system composed of twelve habitat types was used to cover type the 2,150 square mile study area. Habitat quality was determined by evaluating the food, cover, and reproduction requirements of 24 representative wildlife families with respect to each habitat type. An LSD multiple range test was used to rank order the habitat types into five qualitative groups ranging from high to low quality habitats.

Construction of the 800-mile TAPS resulted in the loss of approximately 31,403 acres of terrestrial wildlife habitat. Impacts by land ownership were: 66.7% (20,939 acres) on federal lands, 28.9% (9,089 acres) on state lands, 4.4% (1,375 acres) on private lands. These overall percentages are not surprising since federal lands were involved for about two-thirds of the TAPS with slightly less than one-third of the distance being state lands.

621

Evaluation of the six construction sections indicated that the greatest quantitative impacts occurred in Section 6 with 10,900 acres of terrestrial habitats adversely affected by pipeline construction. This is about 34.7% of the total TAPS impact. Sections 1 and 3 had the least quantitative impacts (3,561 and 2,946 acres, respectively) which were expected since the southern sections had some developed facilities prior to TAPS construction.

622

Coastal forest was damaged (and occurs) only in Section 1 and at the Valdez Terminal. Spruce-deciduous woodland and spruce woodland were lost in all sections, except Section 6 where forest habitats do not exist. Alteration of wetlands, shrub thicket, riparian willow, and unvegetated floodplains occurred in all construction sections. Subalpine habitats were adversely affected in Sections 2 through 5 and alpine tundra was removed in Sections 1, and 4 through 6. Tussock tundra was lost in Sections 4 through 6 and wet-meadow tundra was removed in Sections.

623

The two habitat types receiving the greatest overall impacts were unvegetated floodplain and spruce-deciduous woodland. The least affected type was agricultural land. The work pad, Haul Road, and access roads contributed the greatest impacts to high quality wildlife habitats. These impacts were both direct (destruction by gravel pads) and secondary (e.g. ponding and dewatering downslope). Material sites damaged more terrestrial wildlife habitats (11,828 acres) than any other construction activity. The work pad caused the second greatest habitat loss (10,610 acres) with the Haul Road third in impacts (3,751 acres).

An extrapolation of JFWAT's quantitative findings to encompass all construction impacts resulted in an estimated 33,500 acres of terrestrial habitat damaged by the TAPS. This is 935 acres less than the FEIS prediction (not including the entire 200 foot Haul Road right-of-way) concerning the land requirements of TAPS. Government monitoring and enforcement by inter-agency/inter-disciplinary organizations and a comprehensive set of stipulations are probable reasons the quantitative impacts of TAPS were less than the FEIS predictions.

625

Recommendations for lessening impacts on terrestrial wildlife habitats are made that address the operational phase of TAPS and provide guidance for future development projects. Detailed inter-disciplinary reviews should be made of all proposed project features directly affecting land surfaces (e.g. roads, pipelines, other transportation alignments, material sites, construction camps, and other related facilities). During the early planning stages of a major project, habitat evaluations of alternative sites should be conducted to obtain an overall understanding of the quantity and quality of threatened wildlife resources. The least environmentally damaging alternative should be selected and appropriate mitigation and compensation measures incorporated into project designs.

626

Appendix I: Glossary

<u>Above-ground pipeline</u>: segments of the 48 inch oil pipeline constructed above the surface of the ground on vertical support members; also called elevated pipeline.

<u>Access road</u>: secondary roads constructed from main highways and the Haul Road to the TAPS' right-of-way and associated facilities (e.g. the work pad, camps, airstrips, pump stations, material sites, and disposal sites).

<u>Alignment sheet (A.S.)</u>: APSC divided the TAPS' corridor into segments or alignment sheets which were used as "blueprints" for site-specific locations and construction information. There were 138 consecutively numbered alignment sheets starting with A.S. 1 at the Valdez Terminal and ending with A.S. 138 at Pump Station 1 near Prudhoe Bay. There were two supplemental sheets (25A and 53A). Each alignment sheet covered an area about 5.75 miles long.

<u>Barge ramps</u>: areas cleared on the banks of the Yukon River to provide docking and working space for operation of a ferry system. This system was used for TAPS' logistical support prior to the completion of the Yukon River Bridge.

628

Below-ground pipeline: segments of the 48 inch pipeline buried below the ground surface. Below-ground pipeline was constructed normally in thaw stable soils. Camps: facilities used during TAPS construction for housing personnel, equipment storage and maintenance, and administrative activities.

<u>Camps</u>: facilities used during TAPS construction for housing personnel, equipment storage and maintenance, and administrative activities.

<u>Disposal sites</u>: areas used for disposal of waste materials (i.e. overburden from material sites, ditch spoils, solid waste, etc.) during TAPS construction.

Exploratory test pits: small, localized areas which were excavated to verify the presence or extent of gravel materials.

Explosives storage facilities: sites used for the safe storage of explosive materials. Material sites: areas from which various materials (e.g. gravels, riprap) were extracted for use in constructing the TAPS and Haul Road. Pipe storage vards: cleared areas (usually portions of abandoned material

sites) utilized for storage of 48 inch pipe in 40 and 80 foot sections, miscellaneous construction materials, and equipment.

Pump station: a facility constructed for housing mechanical pumps and related machinery used in pumping crude oil through the 48 inch pipeline. There are twelve pump stations in the TAPS. <u>Right-of-way clearing</u>: areas cleared of vegetation in preparation for construction activities; some cleared areas were not used due to incorrect alignment surveying or realignments. Siltation control facilities: water-control structures (i.e. settling basins)

<u>Siltation control facilities</u>: water-control structures (i.e. settling basins) built to reduce downstream siltation resulting from various construction activities.

<u>Spur dikes</u>: a river-training structure, built of gravel materials and armored with riprap, used for floodplain protection of the pipeline during severe flooding and scouring conditions.


<u>Thermal erosion</u>: erosion principally caused by a temperature increase in the thermal regime and subsequent thawing in permafrost areas. Removal of the insulating vegetation mat is a common catalyst.

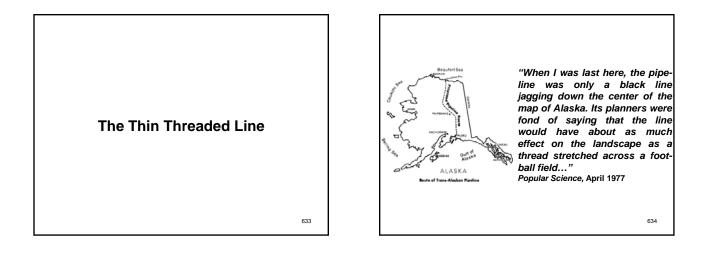
<u>Staging areas</u>: sites adjacent to rivers where additional clearing was conducted (wider than the normal work pad) to provide more working room for equipment, construction materials, and spoils during rivercrossing pipeline construction.

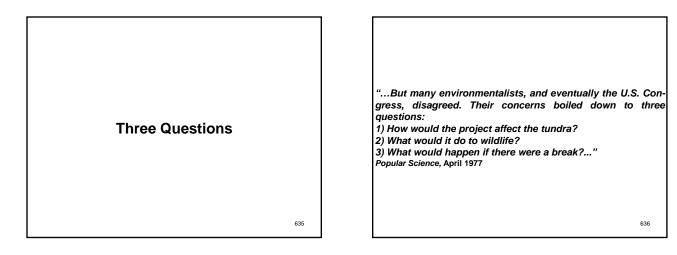
<u>Unidentified impacts</u>: areas unquestionably impacted by TAPS construction, but lacking information as to the exact cause. <u>Valdez Terminal</u>: TAPS facilities located on Valdez Arm which receive


<u>Valdez Terminal</u>: TAPS facilities located on Valdez Arm which receiv crude oil from the trans-Alaska oil pipeline, provide temporary oil storage, and transfer oil to delivery tanker vessels. <sup>630</sup>

# www.PDHcenter.com









"...Answers were elusive then, but they're becoming clear now that the line is nearly finished (as of January, the project was 92 percent complete and expected to be operating by mid-year). The answers are important; the lessons they provide will be applied to future pipelines and other Arctic projects..." Popular Science, April 1977

638




"...Everybody knows the basic facts about the 800-mile-long pipeline, built to transport oil from immense reserves at the edge of the Arctic Ocean to ships on Alaska's southern coast. The project is history's biggest undertaking by private enterprise. It might also be the world's most significant environmental experiment. Yet the first impression when you see the pipe is - 'Big Deal.' It's a fat sewer pipe yet to be buried. But then you hear the figures, and you begin to grasp the magnitude of the project:

The pipeline will carry 1.2 million barrels of crude a day;
The project is about 10 times as costly as any private construction job in technological history. Inflation, engineering problems, pressure from environmentalists, and mismanagement have shoved the tab from an estimated \$900 million to a total of about \$8 billion;

 The line dives under and leaps across rivers and streams nearly 900 times, jockeys over three major mountain ranges and innumerable gorges, and is subjected to temperatures that can drop to minus 70degrees F..."
 Popular Science, April 1977

640





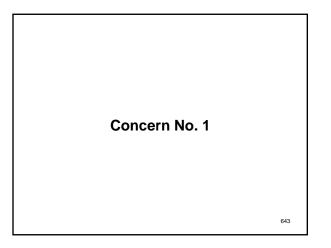
"...For about half its distance, the ground underneath is permanently frozen. It's this area that most worries environmentalists..." Popular Science, April 1977

RE: melting permafrost in Alaska is a major concern for the stability of the support platforms in where TAPS is elevated in permafrost areas. Melting permafrost can cause sinking of the support pipes, making it necessary to replace many of the supports with even deeper support columns (the cost of replacing just one set of supports was estimated to be about \$85K). One suggested, cost-

effective alternative is to use snow-making machines. These machines would use existing permafrost melt water (which forms into thousands of heat-absorbing ponds through-out the permafrost area). The snow machines would drain the heatabsorbing ponds while, at the same time, place a reflective white layer of snow over the pipeline's supports, negating the need for their costly and disructive replacement.

disruptive replacement. <u>Top:</u> caption: "Before Snow Machine Treatment" <u>Bottom:</u> caption: "After Snow Machine Treatment" 642

646



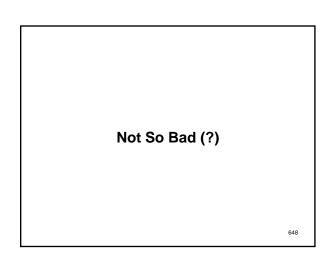
"...Fly over the frozen North Slope, where the earth tips gently towards the Arctic Ocean. Below is a desert; precipitation is only seven inches a year. And except for a thin surface layer, it's permafrost, made up of frozen rock or muddy ice, reaching down in places to thousands of feet. On the surface lies the tundra - an insulating tangle of mosses, grasses, tiny bushes, five-inch willow trees - life that has struggle years to get a toehold. When the tundra is disturbed, the balance shifts. A truck crossing apparently solid soil in summer can indent the earth a few inches each year, until erosion sweeps away the soil. Today, tracks from World War Il trucks are permanent gorges..." Popular Science, April 1977





muddy scars widen to the size of football fields"







"...That kind of thing is <u>not</u> happening at Prudhoe Bay Oil Field, population 5,000, two hundred miles above the Arctic Circle. A gigantic complex is being built there - yet the oil field, flat as Kansas, looks like a treeless park - clean, neat, tidy ...

Popular Science, April 1977 <u>Above</u>: caption: "Sprawling Prudhoe Bay oil fields." Six thousand people work in the oil field zone. Most work two week shifts, twelve hours per day, after which they are flown back to their hometowns for two weeks off. They live in 649 APSC "Mancamps," where all meals are provided free-of-charge




Left: caption: "The North Slope oil fields are spread out across a forty-mile-wide zone along the coast of the Arctic Ocean, between the largely untapped National Petroleum Reserve, to the west, and the Arctic National Wildlife Refuge, to the east. The hundreds of production wells and processing facilities on the slope are connected to one another by elevated pipelines. Wastewater and gas are injected into the ground, pumped away, or burned. The oil is processed at oil company facilities all over the Slope." <u>Right</u>: caption: "The purified petroleum converges on Pump Station 1, the

beginning of the Trans-Alaska Pipeline, seen here emerging from underground on the edge of the pump station, and heading south. The Alaskan pipeline is the only way for the oil from the fields of the North Slope to get out, to market. The pipeline is what makes these fields viable. The oil flows at around four miles per hour, taking about a week to travel from Pump 1 to Valdez




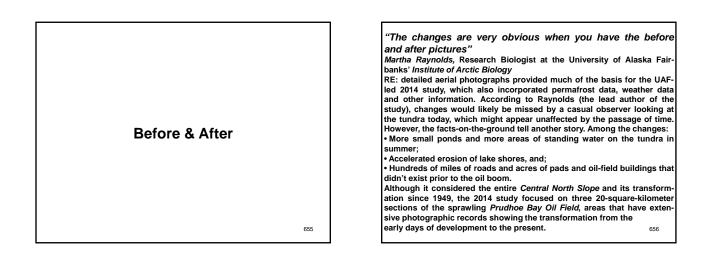
Top: caption: "A segment of the 800mile Trans-Alaska pipeline at a pump station north of Fairbanks"

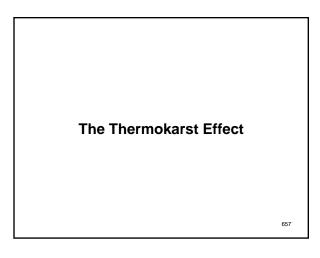
Bottom: caption: "The Trans-Alaska Pipeline is a four-foot-wide, 800.32-milelong pipe." To move the oil, eleven pump stations (four pumps per station) were built along the route. Each is a self-contained small industrial town Due to a decrease in the volume of oil shipped, and changes in efficiency on the pumps, only seven of the pump stations are currently pumping (the others are on standby). Oil flow peaked in 1988, when 744,107,855 barrels of oil moved through the pipe (at a rate that exceeded two million barrels per day). Now, with reduced production, around 710,000 barrels per day flow through the pipe, about 17% of U.S. crude oil production (ca. 2013)



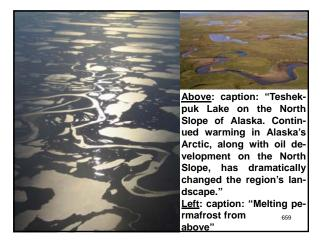




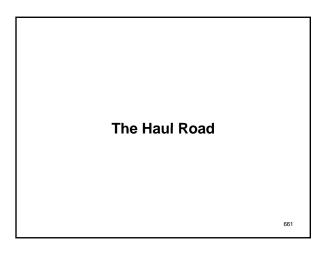




According to the 2014 study, in those areas, 34% of the territory has been physically changed (as of 2010) by oil-field infrastructure that sprouted up since the start of development. That includes land directly covered by roads, well pads, airstrips, pipelines, processing facilities and other manmade structures necessary for producing oil. It also includes the areas nearby that are affected by oil facilities (i.e. sites along roads where water puddles or floods and where vehicle-kicked dust settles). Away from TAPS infrastructure, in the natural landscape, there have also been some significant changes, according to UAF scientists. Of that land, 19% exhibited what the UAF scientists call "expansion of thermokarst features" (between 1990 and 2001, a time of unprecedented warming). These *ther-mokarst features* emerge when permafrost ice thaws, causing land to settle, sink or otherwise change and sometimes fill with water. The thermokarst effects - most dramatic in the past two decades, have brought about accelerated erosion and changes in vegetation, as well as dimpling and relief changes to a previously flatter landscape, resulting in farreaching effects, the study stated. Another conclusion of the study was that ice-rich permafrost, such as that at *Prudhoe Bay*, is more vulnerable to change, while drier permafrost is more resilient.



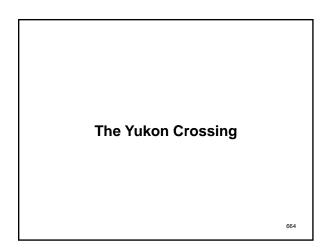
"Based on the mapped information and current air and permafrost temperature trends, starting in 1990 we are witnessing landscape changes that will have major implications for much of the Arctic Coastal Plain" Global Change Biology - UAF Institute of Arctic Biology (Joint Study) RE: in 2003, scientists from the National Research Council (NRC) con cluded that even though the Arctic climate was likely to continue warm ing, with impacts to Arctic sea ice and ecosystems, the North Slope's permafrost was cold and strong enough to withstand expected increases in ambient air temperature. The later UAF-led study found otherwise Warming air temperature and the influences of oil-field infrastructure have been strong enough forces to speed thawing and change surface char acteristics, according to the study. The NRC study cited permanent roads as among the most significant oil-infrastructure features impacting the North Slope environment due to the way they disturb the natural hydrology of the tundra. The NRC study also cited road dust created by summer vehicle traffic as a chronic environmental problem. The UAF-led study made similar conclusions (light road dust can sprinkle nutrients onto nearby ground, encouraging some types of plants to grow and changing the overall vegetation mix, negatively impacting 660 lichen and mosses).





e Sno-Freighter were needed to take supplies north of the Yukon River





"...If the pipeline and its corridor constitute the line that splits Alaska into east and west, then the Yukon River is the line that splits the state at right angles to the pipeline. The Yukon is a 2,000-mile-long behemoth that flows for 600 miles in the Yukon before crossing the border into Alaska where it flows for another 1,400. It drains 330,000 square miles, and its basin takes up a third of the state. North of the river the state is almost completely roadless, except for the Dalton Highway, which crosses the Yukon at the E.L. Patton Bridge at Yukon Crossing .... " Orion Magazine

665



In February 1975, as the ice bridge and snow road were carrying tracked vehicles north, Alyeska awarded a contract to design the construction and maintenance road. Michael Baker, Jr., Inc., a Pennsylvania firm, was awarded the contract. To cross the Yukon River, the Alaska Department of Transportation designed a bridge and paid two-thirds of its cost and the remaining third was paid by APSC (the bridge was built by Manson-Osberg-Ghemm). On April 5th 1975, the contracts to build the road were awarded. Above: caption: "The Yukon River Bridge, officially known as the 666

E.L. Patton Bridge, is a girder bridge spanning the Yukon River"



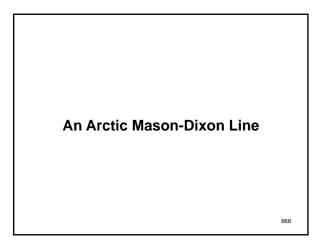
.The bridge is half a mile long, a steel structure with wooden planking, and it slopes downward several degrees, which causes no end of consternation for truck drivers when it ices up. The pipeline is carried along-side it in a wire cage. We stopped in the middle. It was a clear an intersection of nature and culture as can be imagined. No subsidiary roads exist on the sides, nor do any other structures bridge the river; there's just the two mighty lines, one natural and one built, intersecting at right angles..."

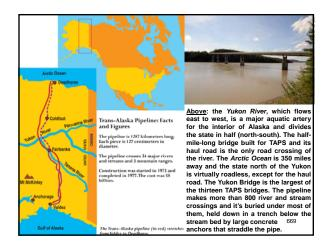
 Duff, intersecting a right angles...

 Orion Magazine


 Left: caption: "In this image provided by Alyeska Pipeline Service Company, sections of 48-inch diameter pipe are lowered onto a pipeway along the side of a bridge across the Yukon River in August 1976"


 Right: caption: "The Yukon River bridge, looking north, carries both Dalton High-way traffic and the trans-Alaska oil pipeline.











"...Back then, when a road was constructed in a permafrost region, standard practice was simply to gouge away the tundra until frozen ground was reached. When it melted, you moved over a few yards and scraped again. But during the pipeline construction, hardly a bulldozer blade touched the tundra. Instead, gravel, gathered from dry river beds and glacial moraines, was simply piled up to make a work pad about five feet above the tundra. When gravel became scarce, a gravel and polystyrene-foam 'sandwich' was used..."

RE: construction of the *Dalton Highway* commenced on April 29<sup>th</sup> 1975 and, at the peak of the effort, APSC and their four subcontractors had more than 3,400 workers deployed from the *Yukon River* to *Prudhoe Bay.* A massive airlift of +700 flights per day (170K total) was necessary to supply the road construction effort. The road was finished on September 29<sup>th</sup> 1975. It had taken just 154 days to build the 360-mile-long gravel road. Final grading had to be done and more than 20 small permanent bridges were yet to be built, but by November 1975, the road was open to traffic (crossing the Yukon River on another ice bridge). In total, the new Dalton Highway cost \$185 million to build.



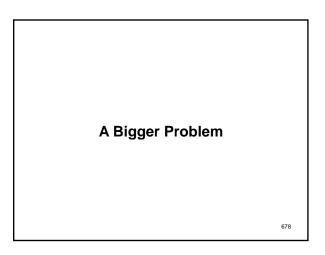
The Haul Road (now known as the Dalton Highway) follows the pipeline along its northern half. It was the first part of the pipeline to be built (in 1974) as it enabled materials and equipment to be moved north from the Yukon River, 358 miles from the top of the pipeline route in the oil fields of Prudhoe Bay. Originally, it was intended to be a private industrial road (in order to get Congressional approval to construct TAPS). However, it opened to the public in 1995, and is now Alaska State Highway 11 (AK 11), though it still remains mostly unpaved.



Above: caption: "The Trans-Alaska pipeline snakes it way to the North Slope next to the Dalton Highway north of Fairbanks, Alaska" 675







...A Bigger problem along the route is erosion control, because:

1) not enough is known about permafrost, and; 2) enforcement is lax.

'The state of the art was never equal to the project,' said former pipeline monitoring engineer Gil Zemansky, 32, one morning across his kitchen table in Fairbanks. 'We lacked real knowledge of Arctic conditions. We had to get it by trial and error'...'

Popular Science, April 1977

679



"... 'The monitoring rep orts', he added, 'show that the erosion control problem developed simply because of Alyeska's lack of concern; there's more interest in getting the job done quickly than right'..."

Popular Science, April 1977 Left: caption: "The Dalton Highway eroding because of the Sag River overflow near Prudhoe Bay"

680

"Supplies are once again being shipped to Alaska's oil-producing North Slop after spring flooding forced 18 continuous days of impassable conditions on the Dalton Highway...The Dalton Highway is a 414-mile, mostly gravel road termin-ating in the industrial district of Deadhorse. The thoroughfare is essential for industry but is also important for tour companies and popular among sightseers and adventurers...Road work will continue throughout the summer as part of a \$27 million construction project awarded in January and expanded after the flooding. The project will raise the road's grade three to seven feet and add culverts between mileposts 392 and 414...Problems have plagued the Dalton High way since late March, when more than 2 feet of ice and water overflowed from the Sagavanirktok River. The highway, often called the Haul Road, was closed roughly one week, an unprecedented closure due to unprecedented flooding...The road reopened, but DOT knew spring thaw could again derail deliveres. Record-breaking temperatures in Barrow and much higher-than-average temperatures in the Brooks Range, which helps feed the river with snowmelt, rapidly melted ice built up on the road and caused the river to surge. More than 2 feet of water was flowing across the highway at times, causing severe erosion and tearing up tundra down to the permafrost. Crews were unable to begin repairs until waters receded, which finally happened on May 28. At various times high water stranded truckers, forced evacuation of worker camps, required sandbags and berms to protect Deadhorse Airport and briefly shut down a private road to Kuparuk Oli Field - the second largest field in the U.S..." 681 iner.com, June 5th 2015






Above L&R: caption: "A detour on the Dalton Highway on Alaska's North Slope avoids a section of the highway

Slope avoids a section of the highway heavily damaged by floodwaters. The highway opened Friday morning after an 18-day closure." Left: caption: "Photo shows trucks moving along the reopened Dalton Highway outside of Deadhorse, AK. The only road available for hauling supplies to Alaska's North Slope oi fields has reopened following unpre-cedented flooding that intermittently cedented flooding that intermitt closed portions of it for more 682 than two months " than two months




"...Chuck Champion, pipeline coordinator for the State of Alaska, agrees: 'Probably the most troublesome area has been that of revegetation and restoration.' He pauses and sighs. 'Our effectiveness has not been what we hoped.' 'Just a couple of weeks ago, down below an active work pad, I saw a couple of stream courses that looked like chocolate milkshakes,' adds Champion's deputy, Cy Price. 'We said to Alyeska's man down there, 'Whoa-up; implement proper erosion control methods.' And he said, 'I won't unless you shut me down.' 'So we accommodated him' ... " Popular Science, April 1977





"...What happens when a pipeline crosses a caribou-migration route or a salmon spawning stream? Until recently, nobody knew; the pipeline made such questions vital..." Popular Science, April 1977 Above: caption: "A caribou stands beside a pipeline at one of the

oil fields on Alaska's North Slope"



"The first pipe went in and there were dignitaries all around and everybody clapped and kind of walked away and they were almost gone when the concrete weight slipped off and she came up"

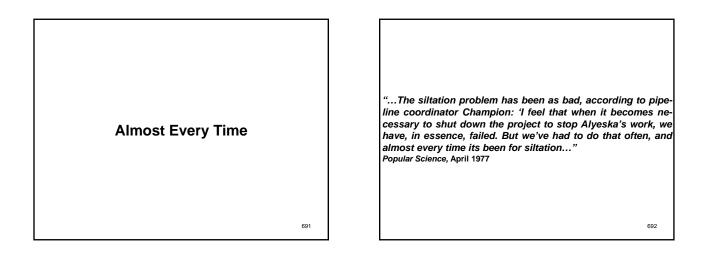
Bill Howitt, APSC Engineer

RE: an empty pipe is buoyant thus, it had to be weighed down with a 7Kpound concrete "horseshoe." If it wasn't done right, the pipe would come floating to the surface. That's exactly what happened on the very first day pipe was laid in the *Tonsina River*.

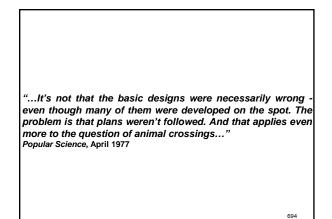
689


"We counted until we got to 800 and called it that" Ralph Jackson, SOHIO Engineer

RE: besides the *Tonsina River*, APSC's engineers counted 34 rivers and 800 streams crossed. In some cases, the pipe was buried underneath the body of water, but in most cases it was elevated. In all, fourteen major bridges were built. Most bridge construction took place in the winter (to minimize disruption of migrating fish).









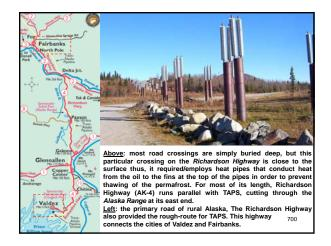








everybody agreed to the specifications, including Dr. David Klein, caribou expert at the University of Alaska, Fairbanks: 'As the pipeline is now designed, it's good for animal passages as we know it'..." Popular Science, April 1977 Above: caption: "TAPS - buried pipeline for animal crossing"

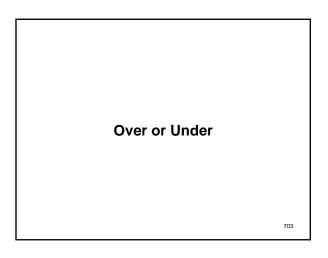








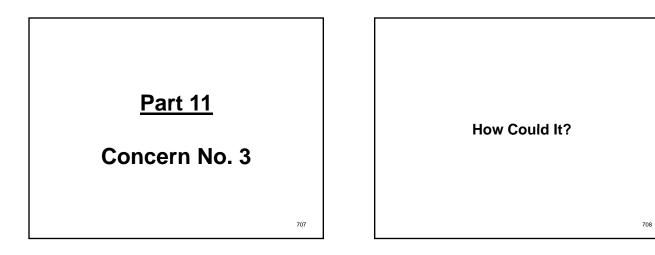
Popular Science, April 1977 Above: caption: "Animal crossing approaching Prudhoe Bay"





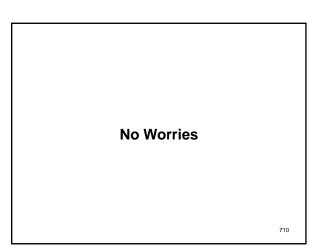






"...If for some reason the pipe should burst, environmentalists envision the Alaskan landscape flooded with tens of thousands of barrels of crude oil. How could it break? One big worry is earthquakes. The line runs across a whole series of faults, one of which is the Denali, source of the disastrous 1964 earthquake. In the past 70 years, 23 violent earthquakes have rocked the pipe route..." Popular Science, April 1977

709



"...The builders, however, are not worried. 'When that big earthquake comes,' says Alyeska chairman Edward L. Patton, in his droll style, 'the pipeline is the only thing that will hold the state together'..."

Popular Science, April 1977 RE: TAPS was designed to withstand earthquakes within a range of 5.5 to 8.5 on the *Richter Scale* (varying according to estimated earthquake


8.5 on the *Richter Scale* (varying according to estimated earniquake probability at points along its path). At the site believed to have the highest risk (where the pipeline crosses the *Denali Fault Zone*), the pipe is on lowered risers that rest on elongated skids, allowing for up to 20-feet of lateral, and 5-feet of vertical movement (a two-part system of "shoes" and "anchors" hold the pipeline in-place at weak areas, such as faults, allowing it to move enough so that it does not fall off its supports if/when the ground moves). In November, 2002, a M7.9 quake occurred along the *Denali Fault*, its epicenter fifty miles west of the pipeline. The pipeline moved 7-feet laterally and 2.5-feet vertically. Some of the support members of the pipeline were damaged, but no oil was spilled. The epicenter of the largest earthquake in American history (which occurred in March 1964) was near Valdez; TAPS' southern terminus, measuring 9.2 on the Richter Scale. 7<sup>11</sup>




As in the Denali area. For one thing, most of the above-ground section zigzag, both to allow for temperature-related expansion and contraction and for slippage in earthquakes. When the line is filled with oil, the heat generated by pumping and friction of oil movement can raise pipe temperature to 145-degrees F. The temperature of any pipe in winter, however, may sink to minus 70-degrees F. A straight line would pull apart under these strains, but the pipeline's flexible, zigzag line will only straighten a little, sliding sideways up to 12 feet on Tefloncoated pipe supports..."


 Popular Science, April 1977

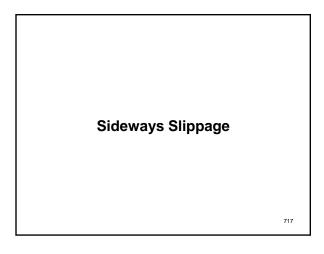
 Above: caption: "View of the Trans-Alaska pipeline running over a mountain. The zigzag pattern must be used to allow for expansion and contraction."
 712

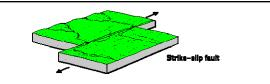













"They started designing this pipeline in 1969. Personal computers didn't exist. You almost didn't have scientific calculators. It was slide rules and pieces of paper back then, but these guys were really pushing the frontiers of a lot of stuff including seismic design."

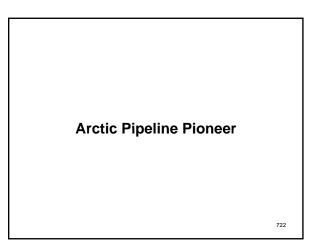
Bill Howitt, APSC Engineer RE: when plans for TAPS were first drawn up, it was inevitable that the pipeline would have to cross the *Denali Fault*. The *Denali Fault* is one of the largest "Strike-slip" faults (above) in the world, equal in size to California's *San Andreas Fault*. Strike-slip faults produce earthquakes when tectonic plates on either side of the fault move horizontally against one another. Since the pipeline had to be elevated (above ground) as it traversed the fault (because of permafrost), Alyeska's engineers came up with an innovative plan.

<u>Above</u>: caption: "The movement along a strike-slip fault is approximately paralle to the strike of the fault, meaning the rocks move past each other horiz-718 ontally."



Above: as the elevated pipeline approaches the Denall Fault, it comes off its Vertical Support Members (VSMs), the H-shaped pilings that hold the pipe above ground in the permatfors zone. The pipe is placed in a steel shoe, which sits to not of a low-to-the-ground in the permatfors zone. The pipe is placed in a steel shoe, which sits to not of a low-to-the-ground in the permatfors zone. The pipe is placed in a steel shoe, which sits to not of a low-to-the-ground in the permatfors zone. The pipe is placed in a steel shoe, which sits not of a low-to-the-ground in the permatfors zone. The pipe is placed the zeros the beam. At the Denali Fault, the pipe can slide zeros the beam. At the Denali Fault, the pipe can slide zeros the tertically.





### James A. Maple P.E. Arctic Pipeline Pioneer 1937 - 2001

Dr. Maple was a structural engineer and principal designer of the trans-Alaska pipeline. He holds three patents for his development of innovative pipe supports that enabled the warm oil pipeline to safely traverse areas of permafrost. He pioneered the use of sophisticated structural analysis for pipelines, now used on arctic pipelines worldwide. A graduate of Purdue University, he was a major contributor not only during design and construction but also continued to provide engineering expertise for the pipeline until his death in 2001.

In recognition of his contributions to the engineering of arctic pipelines, Dr. Maple was awarded the prestigious Harold R. Peyton Award for Cold Regions Engineering by the American Society of Civil Engineers in 2001. The award was named by Dr. Peyton, another key pipeline designer, who unfortunately died just before the pipeline was commissioned in 1977.

Dedicated August 1, 2002 in commemoration of the 25th anniversary of the opening of the Trans-Alaska Pipeline. 723






Born in Rushville, Indiana, on April 22<sup>nd</sup> 1937, *James A. Maple* was the oldest of seven children. He was a major contributor to the engineering design of TAPS, receiving three patents for his development of innovative support systems that enabled the *Trans-Alaska Pipeline* to cross unstable perma-frost zones. In 1992, he retired (with the rank of Commander, Naval Reserve) from the *U.S. Navy Civil Engineering Corps.* He died on August 13<sup>th</sup> 2001.

Above L&R: James A. Maple Memorial (left) at the Trans-Alaska 725 Pipeline Visitor Center (right) in Fox, Alaska (just north of Fairbanks).





"...The pipe itself seems designed to withstand almost anything but an armor-piercing bullet at a one-foot range. 'But the gunman would be boiled in oil,' points out champion. 'The trajectory of the oil would be the trajectory of the bullet, and at a thousand pounds a square inch, that's that.' *Popular Science*, April 1977 RE: on October 4<sup>th</sup> 2001, at the exact mid-point (Mile 400), a hunter named Daniel Lewis shot the pipeline while on a drunken ATV trip with his brother. The hole produced by his 0.338 caliber rifle caused a jet of oil to spray 75-feet out and nearly 300K gallons of oil were spilled onto the

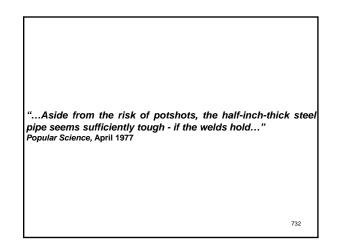
Indiscape. The pipeline has been struck by bullets several times. Usually, the half-inch-thick steel just indents. Acts of sabotage have also occurred. The largest single spill from the pipeline was in February 1978, when a bomb blast made a one-inch hole that resulted in 670K gallons spilled. The person/s responsible were never identified. As a result of this incident, Alaska Senator *Ted Stevens* successfully lobbied to have destructive acts against TAPS prosecuted as a federal offense.


728





If the Welds Hold





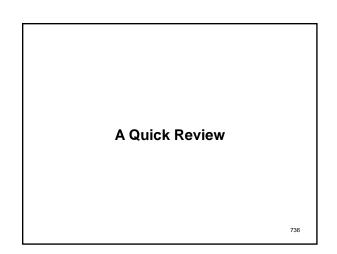
"...The local papers headlined the story the day I arrived. Thousands of sections along the Alaska Pipeline may have been badly welded. <u>May</u> have been. Nobody was sure, because the inspection reports seemed to have been faked. Everybody was concerned: Alyeska Pipeline Service Co., the corporation in charge of building the line; government monitors; and environmentalists...For weeks after my visit to Alaska, newspapers headlined the complicated weld situation..."

Popular Science, April 1977

RE: welders were the highest paid of all TAPS workers, with a normal rate of \$18.25 per hour. To be hired, welders had to go through an intensive certification process that involved a series of test welds. If a welder failed any of the test welds, they were not hired and were not allowed to test again for several weeks.

734

At nearly 800 miles long, TAPS has been described as one of the most historic welding and construction projects in history. For three years, tens of thousands of welders and other workmen (i.e. teamsters, operating engineers, laborers etc.) braved the harsh climate and terrain of the Alaskan wilderness to join (by field welding) the 40-foot sections of 48-inch diameter pipe. Construction of TAPS began in 1975, a time where construction was in a slump throughout the U.S. as a result of the recession caused by the energy crisis. Because of this, the project attracted workers from all around the country. Due to of the immensity and importance of TAPS, the hiring process was very intense and carefully scrutinized. The first step of pipeline construction involved clearing the 800-mile path laid out by surveyors. Workers slowly trudged their way through forest, brush and obstacles using chainsaws and bulldozers. Once the path was cleared and aproved by surveyors and engineers, holes were drilled and filled with gravel and water. These served as the foundations for the *Vertical Support Members* that held up the pipeline (using semicircular supports). The VSMs were carried by crane in 40 or 80-foit segments, lowered into the holes and then welded together. Quality control engineers inspected the welds using X-ray. With several VSMs already in place, workers officially laid the first portion of TAPS on March 27th 1975. Several 40-foot segments were placed atop the supports, welded together and coated in concrete. So began the two-year long process of welding on the pipeline. Putribure versions of the pipeline. Putribure version so feavy wall steel pipe would require more than 108K perfect and often difficult "girth" welds by a small army of America's premier welders.



"...Here's a quick review of the weld-inspection program Alyeska has instituted: A welding team working on a joint, followed by a radiograph team trained to take and interpret metallurgical X-rays. Then came repairmen to re-weld if necessary. Finally, a follow-up gamma-ray check was made. There was a hitch. Even with 20-hour workdays, the inspectors were lagging behind, and repair teams were falling even further behind (rejected welds sometimes reached 80 percent; 15 is about normal for pipelines). Meanwhile construction crews, who wanted to bury pipe quickly, put the pressure on..."

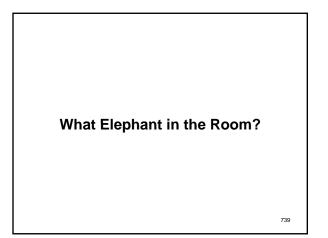
Popular Science, April 1977

RE: TAPS was unique among pipeline projects in that it required all welds of the main pipeline to be verified by X-ray. It was a time-consuming process and the quality-control procedures continually lagged behind the welders.

737

"...Someone from Alyeska's front office thought the crews might be too anxious, and to check, began to compare the welds with their X-rays. They didn't always jibe. It seemed that some flawed pipes were buried anyway, and a great number of pipe sections were buried without having been checked at all, with phony X-rays slipped into the record..." Popular Science, April 1977

RE: to meet the unprecedented challenge of building an 800-mile long, 48inch O.D. pipeline over some of the most forbidding and environmentally sensitive terrain in the world, a consortium of, initially, Atlantic Richfield (ARCO), Humble Oil (Esso) and British Petroleum (BP) formed the <u>Alyeska</u> <u>Pipeline Services Company</u> (APSC) to build TAPS. As the weather warmed and work resumed on the main pipeline, APSC administrators were distracted by a controversy concerning pipeline welds that had been done the previous year.



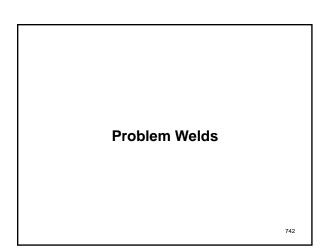
"...Though the findings were supposed to be confidential, word leaked out. Alyeska put on a corporate smile and stated things weren't really that bad, that probably nothing was faked after all..." Popular Science, April 1977



"...Then in June, a technician named Peter Kelley told a congressional subcommittee that he and his fellow workers had faked numerous X-rays on the order of a superior..." Popular Science, April 1977 RE: in September 1975, a former employee of Ketchbaw Industries filed suit against the company, alleging that he had been laid-off because he would not participate in a conspiracy to falsify quality control X-rays of pipeline welds

Left: caption: "Welders working on a

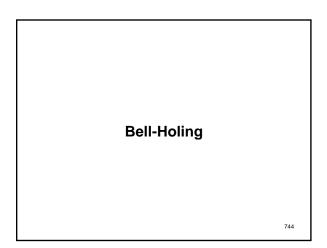
741



"...Alyeska decided to audit all welds made to date, and by May, 1976, had checked 30,800 of them at a cost of \$4.5 million. Findings: 3,955 'problem welds,' 517 of which showed 'uncorrected errors,' and at least 475 radiographs either missing or faked (X-rays were matched by computer to catch duplicates)..."

Popular Science, April 1977

RE: at the end of 1975, APSC terminated Ketchbaw's contract and assumed responsibility for analyzing weld X-rays itself. However, the controversy continued as Kelley's lawsuit moved forward. A Ketchbaw manager was found dead (of cyanide poisoning) and photographs of welds were stolen from a pump station construction camp. APSC began a review of all 30,800 welds that had been completed in 1975 and submitted its report to the *Department of the Interior* in April 1976. In May 1976, APSC submitted its technical analysis and a report on repair work underway. The review produced a list of 3,955 questionable welds for 1975. APSC reported that about half were too minor to affect the running of the pipeline, but questions remained concerning +1K welds that were suspicious. Re-examining the welds would be extremely difficult, since those sections of pipeline were sealed (very often, buried under-743 ground).



"...How to check the welds? One way: 'Bell-hole' the joints. Melt the ice with jets of steam, dig down around them, inspect the welds, perhaps make replacements - a minimum of \$9,000 for each pipe joint in flat ground, according to Alyeska's Patton..."

Popular Science, April 1977

RE: by July 1976, Congress began holding hearings into the welding problems. POTUS *Gerald Ford* sent a team to Alaska to oversee and examine APSC's work. At the recommendation of this team and to avoid further investigations, APSC began repairing the welds on its own.

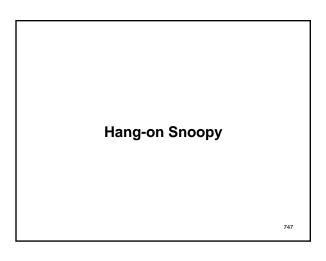
745





"...Bell-holing was begun, and now, long northern sections of the route look, from a plane, like a bombing run, with huge chunks of permatrost blasted out and insulation blowing across the tundra. The big problem with bellholing: In the process of digging, the pipe may be damaged..." Popular Science, April 1977

Above & Left: caption: "Workers test the 746 Trans-Alaska Pipeline, Happy Valley, Alaska"



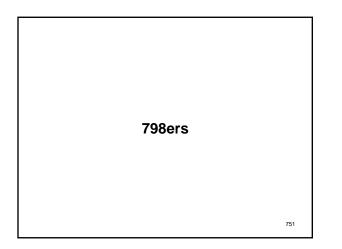
Proof of the integrity of questionable welds were evaluated by a unique solution in Section Five (north of the Brooks Range). On either side of the Sagavanirktok River, the above ground pipeline was cut-open and 48-inch fans installed to circulate air. Then a team of twelve men and inspectors (riding on wheeled sleds pulled by a modified John Deere lawnmower) entered the pipe. Welds were counted during the passage. After arriving at the questionable weld under the Sagavanirktok River, an ultrasound was taken on the inside of the pipe. Then, the team exited the pipe on the opposite side and the ultrasound was taken back to camp for evaluation. APSC estimated the total cost of redoing the defective welds to be \$55 million.

<u>Above</u>: caption: "Snoopy travers on rollers inside the empty pipe, allowing its operator to make internal weld repairs and inspections. Welding and exhaust fumes are vented behind the diesel-powered, gyroscope-stabilized vehicle. Once oil begins to flow, a sensor-equipped device will be regularly 748 pumped through the pipe to check for flaws."

Completely Innocuous


"...By November 1976, Alyeska had repaired all but 34 of the questionable welds - even though two independent British testing organizations had reported that many of the welds contained only 'completely innocuous' minor irregularities. Based on this report, Alyeska asked the Department of Transportation to exempt 612 welds from repair. In the final ruling, only three of the welds were exempted; 21 others would have been left alone had Alyeska not exposed their joints..." Popular Science, April 1977

RE: by September 1976, more than 3K of the questionable welds had been redone or certified as safe (APSC asked for waivers on the remaining 612 welds and more hearings resulted). By the end of November 1976, only 34 welds were still at issue. The leader of Ford's team ordered 31 of the welds to be dug up and redone. Waivers were granted for only three welds, all of which were buried 17-feet under the *Koyukuk River*, south of the *Brooks Range*.



"Take your typical 798 pipeline welder and feed him a few drinks, and he'll probably tell you that he's God's greatest gift to welding" Local 798 Welder

RE: members of the *Plumbers and Steamfitters Union* performed all welding that was <u>not</u> a part of the pipeline, including pump stations, feeder pipelines and work at the *Valdez Marine Terminal*. The welders who worked on the pipeline itself came from *Pipeliners Local 798* out of Tulsa, Oklahoma, which specialized in providing welders for large-scale pipeline projects. Most 798ers were characterized by a heavy Southern accent, cowboy boots and distinctive welder's hats. They were the only workmen allowed to weld the 48-inch pipe of the main pipeline. Typically, outside observers characterized them as arrogant "rednecks." This superior attitude generated anger and resentment among other pipeline workers, often causing large-scale brawls. Too often, Alaska State Troopers had to be flown to pipeline camps in order to break up small riots. Toward the end of the pipeline project, a series of bumper stickers was produced with the slogan: "Happiness is 10,000 Okies going south with a Texan under each arm." 752



Pipeliners Local 798 out of Tulsa was founded in 1949 to oversee welding on cross-country pipeline construction in the U.S. and to serve as a clearinghouse for union welders specializing in pipeline construction. Welding on pipeline construction is considered by some to be something between an art form and an endurance run. It's both physically and mentally demanding, requiring an uncommon level of commitment and skill. Simply put, there's no margin for error when it comes to connecting pipe sections to be lowered into the ground, covered with earth and pumped full of highly pressurized and corrosive crude oil. Faulty welds will come back to haunt as "containment failures" - a pleasant term for the costly, messy and environmentally damaging leaks in a pipeline. This was particularly important in the remote, pristine and unique landscape of Alaska. The obvious choice for putting together the more than 100K sections of pipe was the 798ers; a group of journeymen welders who had spent decades refining and perfecting their skills as America's premier industrial welders.

754





"Every weld was challenging in one way or another. The cold was always a big factor. The pipe sections had to be heated up in order to get a good weld. The lineup clamps would freeze to the inside wall of the pipe and we'd have to thaw them loose. The wind, the terrain, blizzards, everyday was a challenge. But the Alaskan landscape was wild and beautiful. Everyday we got up and went to work in the most wild, beautiful and often dangerous place anywhere in the world. It was a once in a lifetime experience."

Kevin Leeper, Local 798er <u>Above</u>: caption: "Workers Align Trans-AK Pipeline for Welding AR AK 756 <u>Atigun</u> Pass IPEL Site" Throughout the TAPS project, there prevailed an essential "whatever it takes" attitude among the workforce. Whenever an impediment presented itself, the same attitude that had overcome environmental threats, the preservation of wildlife, organizational challenges, managing the ever escalating cost and more, the answer was always the same: *Do whatever it takes*. It was an attitude not lost on the +2K welders who were contracted through Tulsa-based *Pipeliners Local Union 798* to participate in what would prove, for most, to be the greatest challenge of both their life and career.

757



wind and other harsh weather conditions (it also provided the lighting they needed to work through the night). Similar to the VSMs, pipeline welds were also inspected using X-ray. Inspectors traveled alongside the welding crews in vans where X-ray film was automatically processed and inspected. Left: caption: "A weld shack is moved toward a pipe joint during construction of the Gulf Coast Project pipeline in Atoka, Oklahoma" <u>Right:</u> caption: "Quality control workers would indicate when a 758 weld was X-rayed by writing on the support member"

Welds on the pipeline were originally expected to meet an average impact value of 20 ft-lbs. and, at a minimum, 15 ft-lbs. The joints were made using submerged arc welding and a wire that contained 3% nickel. About 80K-lbs. of such wire were used throughout the entirety of the TAPS project. Midway through the construction process, the *U.S. Department of the Interior* and a pipeline coordinating group representing the *State of Alaska* instituted more stringent requirements for weld toughness. Instead of the conventional electrode that was originally being used for the majority of field welds, new requirements necessitated a higher quality electrode (using an E8010-G filler metal) which had to be flown in from Germany). It was an electrode that most welders on the project had never used before.

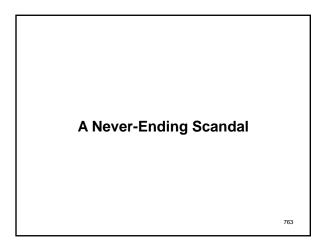
"When I say Alaska was wild in those days, I mean it was wild. In those days the whole population of Alaska was probably 200,000. The pay was very good, the hours very long, the accommodations were adequate, the work was challenging, but everyone had that can-do attitude. We just keep at it and got it done."

Danny Hendricks, Local 798er

RE: as 798er legend goes, in the last days of construction, the last 1Kfeet of pipe to be welded scaled a steep, jagged rock cliff at *Thompson's Pass.* It looked impossible and very dangerous. Nobody seemed very interested in climbing up a shear cliff with thousands of pounds of steel pipe swinging on a cable in a brutally cold wind with a steep drop thrown in for good measure. Not until *Junior Leslie* volunteered to "give it a shot." He'd come to Alaska to weld together a pipeline and the job wasn't quite finished - and he aimed to finish it (and, at the same time, restore Local 798's good name in the wake of the welding scandal). Inspired, other 798ers risked life and limb to join him on the last leg of TAPS.







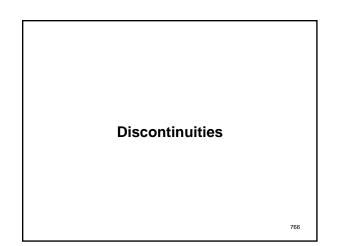


<u>Above</u>: caption: "Pipes waiting to be used in the Alaskan pipeline are stacked, crusted with snow and half buried in drifts, April 12, 1974, Prudhoe Bay, Alaska 764



....The Railroad's Valdez fac ility was also active in the hinty was also active in the handling of pipeline freight with over 1,300 carloads of 80-foot-long 48-inch diameter pipe being moved from Valdez to Fairbanks via Whittier. This was a unique movement that the pipe was loaded on rail cars in Valdez, which were then loaded on rail barges and towed 90 miles across the waters of Prince William Sound and off-loaded at the Railroad's Whittier dock facility for final movement to Fairbanks..."

Re: excerpt from Alaska Railroad - 1976 Annual Report Left: caption: "Eighty-foot sect-ions of pipe for oil pipeline are loaded on railroad flat cars at Valdez for rail barge mov Whittier and then rail 765 to Fairbanks.




In addition to producing high quality radiographs, radiographers must also be skilled in *radiographic interpretation*. Interpretation of radio-graphs takes place in three basic steps:

1) detection; 2) interpretation, and;

3) evaluation.

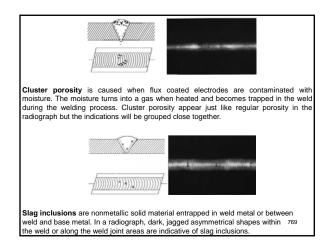
All of these steps make use of the radiographer's visual acuity (the ability to resolve a spatial pattern in an image). The ability of an individual to detect discontinuities in radiography is also affected by the lighting condition in the place of viewing and the experience level for recognizing various features in the image. Discontinuities are interruptions in the typical structure of a material. These interruptions may occur in the base metal, weld material or "heat affected" zones. Discontinuities, which do not meet the requirements of the codes or specifications used to invoke and control an inspection, are referred to as "defects." The following discontinuities are typical of all types of welding.

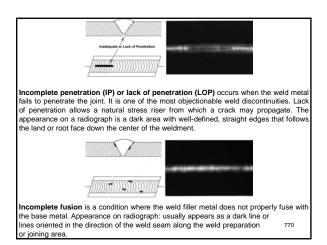
767

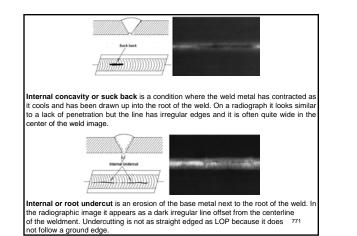


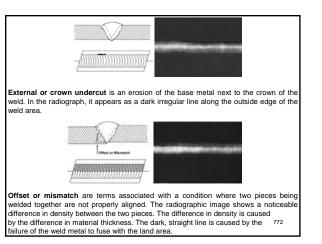
erial and it will have a higher radiographic density than the surrounding area


# www.PDHcenter.com

















"...Still more problems: Inspectors are beginning to find pipe that was damaged while being buried, bent egg-shaped while being installed, or crushed by ice, equipment or backfill..."

Popular Science, April 1977 <u>Left</u>: caption: "Pipeline gouged and dented during excavation"

775

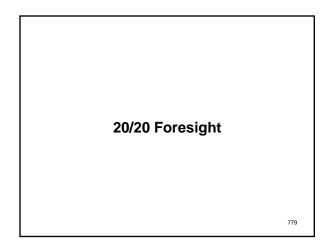





"....And what happened in mid-summer is the topper: a section of pipe exploded. Alyeska is required to test the whole pipeline hydrostatically; water is pumped into the pipe under pressure to check the welds. Rather routine. But this time, when the pressure gauge reached 187 psi, the buried pipe bulged, burst, flung earth skyward, and split down the middle, peeling back like a banana skin..." Popular Science, April 1977

Left: example of a 777 burst underground pipeline "...Alyeska explains that the gauges were clogged, that the pipe actually blew when pressure hit 1,560 psi. Independent metallurgists agree. The maximum oil pressure expected: 1,180 psi. Alyeska also notes that, even at these high pressures, there were no weld failures..." Popular Science, April 1977

778






Alaska oil pipeline in Valdez, Alaska"

"...If the computer detects something strange, an alarm will sound and an operator can then shut down any of the nine pump stations and 62 remote block valves, effectively isolating the problem area. Stations can be closed down in six minutes, remote valves in four, the whole line in ten. Along the route, 80 check valves automatically guard against backflow. When a leak is identified, the computer will print out a preplanned contingency outline, complete with crew and equipment identification..." Popular Science, April 1977

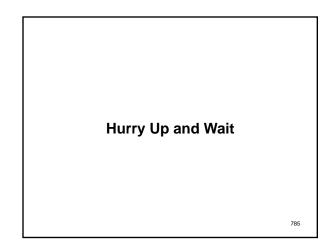
## 781

"...Total drainage will be limited to 'about 10,500 barrels on the average, with a maximum spill (which could occur at only one spot on the line) of 64,000 barrels,' states an Alyeska document. That's only for a 'significant' leak, however. Dingell's subcommittee was told that leaks up to 500 barrels a day could continue indefinitely without detection..." Popular Science, April 1977

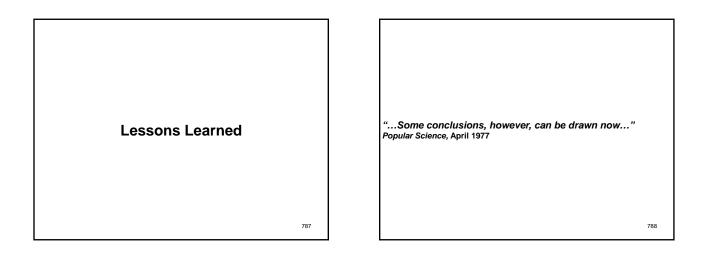
783



Worst Case Scenarios



"...But at least the big ones will be caught. And that's about as much as anyone could expect, admit most observers. The prevailing opinion among experts is that the pipeline has been <u>designed</u> well (much of it redesigned while a-building), even though huge questions remain as to how well the plans have been carried out. 'And for that answer we'll just have to wait,' says Governor Jay Hammond..." Popular Science, April 1977 Left: caption: "Jay Hammond was Alaska governor during construction of trans-Alaska oil pipeline (in background) and the 1970s debate on a gas pipeline"

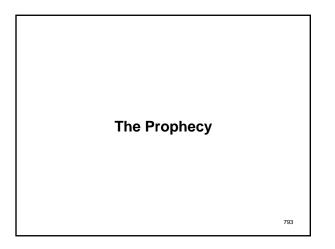


791

"...Inspection programs must be beefed up on any future project. To have only six FWAT inspectors to cover 800 miles, for example, is absurd..." Popular Science, April 1977 "...Public environmentalists, especially in the beginning, were of immense help. Thornton Bradshaw, president of Atlantic-Richfield, admits that 'environmentalists blocked us for very good reasons...We didn't know how to make an environmentally safe line. They helped us'..." Popular Science, April 1977

"...The 1977 deadline is too soon, construction too fast. Problems, as one congressional report states, stem from Alyeska's desire to 'complete a four-year project in threeyears'..." Popular Science, April 1977 "...The overall planning is good - even though much was developed as the pipe was installed. One fact-finding committee sent to Alaska by President Ford stated that the pipeline 'amounts to a monumental testament to American workmanship, not the monumental screw-up that's being charged.' At any rate, similar future private projects must have as much, if not more, scrutiny..." Popular Science, April 1977

792



"...All in all, the worries prevalent five years ago have been largely tranquilized. But in my travels across the state I found a new one starting to grow. Champion puts it this way: 'You know what I worry about? The tankers in Valdez harbor. The technological safeguards built into the tanker system don't approach the pipeline's. There's a tremendous amount of human error possible, and problems from a tanker spill, which I predict, will be of a magnitude greater than the worst case we might expect from the pipeline. And almost no one, really, seems to have too great a concern."" Popular Science, April 1977




Left: caption: "An oil skimming operation works in a heavy oil slick near Latouche Island in the southwest end of Prince William Sound on April 1, 1989"

Right: caption: "Three tugboats (right) push the oil tanker Exxon San Francisco (center) into place beside the crippled tanker Exxon Valdez (left) in Prince William Sound on March 30, 1989 to begin off-loading the remainder of crude oil in Valdez" 795




Top: caption: "Thick crude oil washed that up on the cobble beach of Evans Island sticks to the boots and pants of a local fisherman in Prince William Sound, Alaska on April 11, 1989" Bottom: caption: "An oil cleanup worker walks through the oily surf at Naked Island on Prince William Sound on April 2, 1989 as beach cleanup goes on in background" 796





<u>Left</u>: caption: "Fishermen Greg Will (left) and Matt Kinney (right), both of Valdez, stand in protest outside an Exxon news conference room which was closed to local residents on April 2, 1989"

Right: caption: "Oily rocks glisten in the sun on Green Island (Prince William Sound). This section of beach, which was signed off as being environmentally stable by both Exxon and the Coast Guard, was re-oiled July 4, 1989."



Top: caption: "One baby and five adult oil-soaked sea otters lie dead on Green Island beach on April 3, 1989 in Prince William Sound"

Bottom: caption: "Cleanup workers scrub large rocks on the oil-covered beach of Naked Island in Prince William Sound on

799




Bligh Reef, March 24, and spilled nearly 11 million gallons of oil into 800 Prince William Sound'



Left: caption: "Two staffers with the Alaska Department of Environ-mental Conservation are pictured patrolling the beach, May 1, 1989, in Anchorage, picking up oil-coated birds before they become toxic treats for predators. Steve Eng, left, and Max Schwenne were photographed on East Amatuli Island in the Barren Island group in the Lower Cook Inlet. That's about 225 miles from where the Exxon Valdez ran aground March 24, generating the nation's worst oil spill."

801

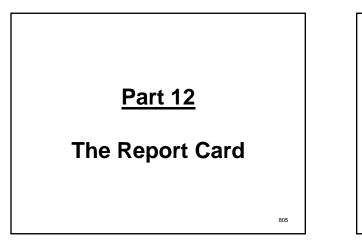


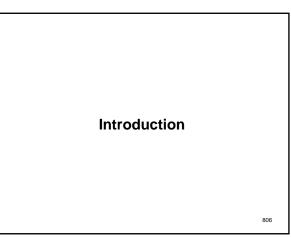



June 23, 1989 photo, the Exxon Valdez is towed out of Prince William Sound in Alaska by a tug boat and a U.S. Coast

Ion marks the location of the Exxon Valdez shipwreck on Bligh Reef on April 6, 2004 near Valdez,









"...Many of the concerns addressed during the construction period involved short-term problems (eg. sedimentation, fuel spills, instream equipment operation) which are much less of a concern now that TAPS is in operation. While our study sought to provide an overview of these concerns, emphasis was placed on the effects of long-term habitat modification, particularly large-scale modification associated with mater ials sites in active streambeds. Since this topic was addressed to a limited extent in earlier studies...our research was designed to complement that done previously. It was the overall goal of the study to obtain sufficient information on the habitat requirements of the three most common fish species (Arctic grayling, round whitefish, and Arctic char) that the effects of habitat modifications on populations of these species could be assessed quantitatively ... ' RE: excerpt from Overview of studies of the long-term effects of the Trans-Alaska Pipeline System on fish and aquatic habitats: Vol-808 ume 1 – April 1984

.The study was conducted in three parts. The first part was a Review of Existing Information, including both published and unpublished literature and interviews with over 100 individuals knowledgeable about the construction process and the effects of the project on aquatic environments. The second part was a General Survey of Selected Streams, and was designed to provide an overall assessment of the status of stream habitats and fish populations north of the Yukon River. Most of the General Survey was conducted in 1981, but numerous incidental ob-servations made during 1982 and 1983 have been included. The third part of the study, by far the largest and most important component, consisted of Detailed Studies of Representative Stream in the Northern District During this part of the study, a dozen streams were studied intensively over the course of the three-year study period, enabling comparison among years of the effects of different weather conditions and variations in biological parameters...

RE: excerpt from Overview of studies of the long-term effects of the Trans-Alaska Pipeline System on fish and aquatic habitats: Volume 1 – April 1984

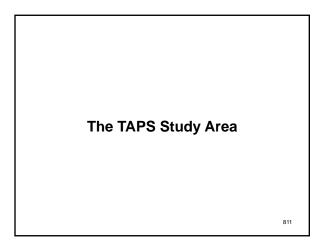
809

- cause they were designed to address concerns identified during the Revie of Existing Information and the General Survey, the Detailed Studies were made up of a number of individual studies, each based on a particular concern. These included
- 1. A study of benthic invertebrate communities (Atigun and North Fork Chandalan rivers, Falcon, Airstrip, Brockman, Snowden, Minnie, and Marion creeks 2. A study of sedimentation originating from Atigun Pass (Atigun River and North
- Fork Chandalar River); 3. An examination of the taxonomy of Arctic Char;
- 4. A study of fish entrapment in materials sites (Holden, Trevor, Spike Camp creeks and North Fork Chandalar River); 5. A study of the modification of thermal regimes (Atigun, North Fork Chandalar Dietrich, and Middle Fork Koyukuk rivers);
- An assessment of fish habitat requirements (based on sampling in 27 streat reaches in 24 individual streams);

A study of fish habitat modification (Falcon, Holden, Trevor, Airstrip, Snowden Brockman creeks and North Fork Chandalar River);

- 8. An examination of the effects of angling pressure (Oksrukuyik Creek)
  - In the following sections, an overview of the most important results

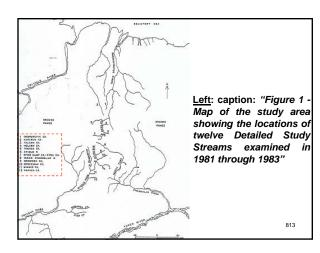
of these studies is presented..." RE: except from Overview of studies of the long-term effects of the Trans-Alaska Pipe System on fish and aquatic habitats: Volume 1 – April 1984



"...The TAPS Study Area was located within the Northern District, and extended from Prudhoe Bay to the Yukon River, an area where the TAPS right-of-way crosses more than 400 streams and intermittent watercourses (Figure 1). Many of these waterbodies support substantial migrating populations of Arctic grayling (Plate 1), the most abundant species in the area, and smaller numbers of Arctic char and round whitefish..."

RE: excerpt from Overview of studies of the long-term effects of the Trans-Alaska Pipeline System on fish and aquatic habitats: Volume 1 – April 1984

812





"...In this region, the pipeline route generally parallels portions of the Sagavanirktok, Atigun, North Fork Chandalar, Dietrich, and Middle Fork Koyukuk rivers, and is buried in the floodplains of each of these streams for considerable distances. In these areas, stream training structures (spur dykes) have been used to promote hydraulic stability and prevent channel migration over the buried pipeline. At those locations where the pipeline crosses a river or a stream, the pipeline has been either elevated or buried. Most of these crossings are overhead crossings, which were installed during the winter months when streams were dry or frozen to the bottom, and consequently had little effect on the instream environment..."

RE: excerpt from Overview of studies of the long-term effects of the Trans-Alaska Pipeline System on fish and aquatic habitats: Volume 1 – April 1984

815

"...Within the TAPS Study Area, the most extensive forms of instream disturbance occurs in materials sites (granular borrow sources) located within the historic floodplains both of major rivers and of some tributary streams. Surface scraping and pit excavation at these sites has affected areas up to 1 to 2 km in length, and necessitated the removal of both stream banks and bank vegetation (Plate 2)..." RE: excerpt from Overview of studies of the long-term effects of the Trans-Alaska Pipeline System on fish and aquatic habitats: Volume 1 – April 1984



"...The streams of the region were classified by McCart et al. (1972), according to their physical and biological characteristics, as Foothills Streams, Mountain Streams, and Spring Streams. Within the TAPS Study Area, most streams can be classified as either Foothills Streams or Mountain Streams. Spring Streams, which provide important fall spawning and overwintering habitat, particularly in tributaries along the east bank of the Sagavanirktok River, are uncommon inside the pipeline corridor..."


RE: excerpt from Overview of studies of the long-term effects of the Trans-Alaska Pipeline System on fish and aquatic habitats: Volume 1 – April 1984

818

"...Foothills Streams, typified by Oksrukuyik Creek (Plate 3), generally originate within the Foothills Physiographic Province, both north and south of the Brooks Range. These streams are generally low-gradient, single-channel systems fed by surface runoff. Springs are rare in Foothills Stream drainages; but, where they do occur (eg. in Oksrukuyik Creek near Pump Station 3), braiding and icing formation in the winter usually coincide. Most of these streams cease. flowing in winter, and receive only seasonal use by fish. Beaded pools and small intermittent lakes are common, the latter often providing the only fish overwintering habitat available in the watercourse..."

RE: excerpt from Overview of studies of the long-term effects of the Trans-Alaska Pipeline System on fish and aquatic habitats: Volume 1 – April 1984

819



"...Nountain Streams, typified by the Atigun River (Plate 4), originate in the Brooks Range, and include all the larger streams within the TAPS study area (eg. Sagavanirktok, North Fork Chandalar, Dietrich, and Koyukuk rivers), as well as the num-erous smaller tributaries draining the Mountain Physiographic Province. These streams usually have high gradients and tend to become highly braided wherever valley floors are broad and flat. Groundwater from small springs is common, and generally forms substantial icings when flow persists into the winter. Surface runoff in Mountain Streams occurs only from late May until early winter and, with the exception of frequent freshets, tends to peak in early to mid June..." RE: excerpt from Overview of studies of the long-term effects of the Trans-Alaska Pipeline System on fish and aquatic habitats: Volume 1 – April 1984



"...Fish inhabiting most streams in the TAPS Study Area are highly migratory, moving into tributary streams following breakup, remaining there for a three-month summer feeding period, and returning to deep pools in large streams, lakes, and groundwater sources to overwinter. The majority of the 400 stream channels crossed by the pipeline are either dry or frozen to the bottom in winter, and support no fish from early September until Late May. As a result, with the exception of the major rivers, pipeline routing has avoided most important overwintering areas in the region..."

RE: excerpt from Overview of studies of the long-term effects of the Trans-Alaska Pipeline System on fish and aquatic habitats: Volume 1 – April 1984

823

"...Table 1 summarizes information concerning the types of studies conducted in each of these 12 streams. Of the 12 streams, seven (from north to south, Falcon Creek, Holden Creek, Trevor Creek, Spike Camp Creek, North Fork Chandalar River, Snowden Creek, and Brockman Creek), are associated with major materials sites; two (Oksrukuyik Creek and the Kuparuk River) are typical Foothills Streams with overhead crossings; and two (Minnie Creek and Marion Creek) are typical Mountain Streams, the former with an overhead crossing and the latter with a buried crossing. The 12th stream, the upper Atigun River, was the site of reported fish entrapments, thermal irregularities, sediment introduction, and, in 1979, a crude oil spill..."

RE: excerpt from Overview of studies of the long-term effects of the Trans-Alaska Pipeline System on fish and aquatic habitats: Volume 1 – April 1984

824

	HP	Form of Disturbance(s)	Reparted Concern(s)	Typ
Oksratuylk Creek	103.5	Overhead Crossing Light Angilug Pressure	Undi sturbed	fis
Kuparuk River	126.4	Overhead Crossing	Undisturbed	TIS
Falcon Creek	encrossed	Light Angling Pressure Instream Materials Site	Rabitat Hodification	Ben
Holden Creek	145.7	Overhead Crossing Instream Materials Site	Fish Entrapment	Fis
Trever Craek	154.1	Stream Reterials Site Stream Channellization Overhead Crossing	Wabitat Hodification	Fis
		Instream Materials Site Extensive America	Nabitat Hodification	Ben Fis
Spike Camp Creek	163.0	Adjacent Materials Site	Fish Entrapment	Hig Fis Mig
Atigun River	150-164.0	Instream Barial Materials Site Oil Spill Ongoing Maintenance	Fish Entrapment Thermal Irregularities Sediment Introductions 013 Damage	Ben Fis Sed Hig
North Fork Chandalar River	167-173.Q	Instream Burlal Materials Site Ongoing Maintenance	Fish Entrapment Thermal Errogularities Sediment Introductions Habitat Hodification	Fis Ban Fis Sed Tem Hig
Stouden Creek	196.5	Overhead Crossing Extensive Armoring Adjacent Raterials Site	Habitat Hodification	Ben Fis
Brockman Creek	204.1	Overhead Crossing Extensive Armoring	Habitat Hodification	Ben Fis
Hinele Creek	225.6	Instream Materials Site Overhead Crossing	Undisturbed	Nig
Marton Creek	233.2	Bank Armor Barled Crossing Extensive Bank Armor Long-term Impassible Culve	Reduced Fish Use Hebitat Modification	Fis Ben Fis

...During the course of these studies, there was high variability in weather conditions, so that each of the streams was observed under a wide range of discharge conditions. In 1981, heavy rains during much of the summer caused high water levels and frequent freshets. The following two years were characterized by extremely low water levels, infrequen rains, and few, though relatively severe, freshets. Except for 1983, break-up occurred during the last week of May and the first week of June on the North Slope, and during the last two weeks of May on the South Slope. In 1983, an unusual warm spell caused considerable runoff in early to mid May. This period was followed by a protracted cold spell, which delayed complete breakup on the North Slope until the second week of June Freezeup occurred in the third to fourth week of September in 1981 and 1982, but was generally 7 to 10 days earlier in 1983. In early September 1981, the abrupt onset of cold weather caused a rapid decline in wate levels which had previously remained high all summer. In late August 1983, an even more severe cold spell (-10°C) caused considerable ice formation and loss of flow in both North and South Slope streams. This ice persisted until streams ceased to flow in early to mid September ... RE: excerpt from Overview of studies of the long-term effects of the Trans-Alask Pipeline System on fish and aquatic habitats: Volume 1 – April 1984 826

Effects on Benthic Invertebrates

Near watercourses, pipeline construction and its associated activities often result in localized sedimentation or erosion of streams, alterations in channel configuration, modification of granular deposition patterns and localized changes to hydraulic configuration. All of these changes result in localized short-term shifts in the composition of the benthic invertebrate community. Most of these effects become less apparent with time, particularly when the source of disturbance (eg. instream equipmen operation) ceases, and the watercourse stabilizes in a configuration com parable to that of the pre-construction environment. In the TAPS Study Area, most areas where streams were disturbed during the construction phase have been stabilized, and little erosion is now apparent. The majority of pipeline stream crossings, at least in the Northern District, are overhead crossings with stable armored banks, and were installed with little instream disturbance. In most instances, stream crossings were installed during the winter months when watercourses were dry or frozen to the bottom. Buried pipeline crossings, which are similarly well-arm ored, displayed little evidence of instability during the three years of the present study..." RE: excerpt from Overview of studies of the long-term effects of the Trans-Alask

RE: excerpt from Overview of studies of the long-term effects of the Trans-Alaska Pipeline System on fish and aquatic habitats: Volume 1 – April 1984

"...The most extensive streambed modifications occurred within the floodplain materials sites used to supply granular material for the construction of the pipeline and the haul road, and in areas where extensive bank armor or stream training structures had been installed to prevent scouring and subsequent exposure of the pipeline. The latter were used in highly unstable streams where an alternative to deep burial was required. In their natural state, these streams have highly braided floodplains, carry heavy sediment loads, un dergo frequent channel migration, and support comparatively impoverished benthic invertebrate communities. In such areas, instream activity is less likely to have an adverse effect on benthic invertebrate populations than it is in clear, stable tributary streams, where organisms are not subjected to the rigors of the large braided mainstem streams ... " RE: excerpt from Overview of studies of the long-term effects of the Trans-Alaska Pipeline System on fish and aquatic habitats: Volume 1 April 1984

# <section-header><section-header><section-header><section-header><section-header><section-header><section-header><section-header><section-header><section-header><section-header><section-header><section-header><section-header><section-header><section-header><section-header><section-header><section-header><section-header><section-header><section-header><section-header><section-header><page-footer><page-footer>

"...Stream crossings in the TAPS Study Area include bridges, pipeline crossings, culverts, and low-water crossings (Plate 5). In this section, the post-construction status of each of these crossings is discussed. The most criticized stream crossing technique along the pipeline and its access roads is the low-water crossing, which is frequently used to cross small streams along the workpad. A review of JFWAT field surveillance reports from the construction period makes it apparent that these crossings were inadequate to handle heavy construction traffic without causing sedimentation, ruting of the streambed, deposition of cobble downstream of the crossing, blockage of fish passage, and habitat modification..."

RE: excerpt from Overview of studies of the long-term effects of the Trans-Alaska Pipeline System on fish and aquatic habitats: Volume 1 – April 1984

 Above: caption: "Plate 5 - Typical low-water crossing with armored banks, widened pool at vehicle ford, and constructed outlet which helps prevent blockage at low 182
 832

"...During the course of the present study, most observers interviewed agreed that, with the completion of construction, the number of problems associated with low-water crossings declined dramatically. The main reason for this decline was a decrease in vehicular and heavy equipment traffic along the workpad. Alyeska Pipeline Service Company does not allow vehicles to travel on the workpad during and immediately following breakup, a ban which prevents many of the rutting problems within streams. Moreover, now that the pipeline is operating, traffic is light, generally consisting only of those vehicles required for the inspection and maintenance of pipeline facilities..."

RE: excerpt from Overview of studies of the long-term effects of the Trans-Alaska Pipeline System on fish and aquatic habitats: Volume 1 – April 1984

833

"...Pipeline crossings are posing few problems during the operational phase of the TAPS Project. During an intial survey of 72 stream crossings located north of the Yukon River, no signs of significant fish passage problems, erosion, or instability were found. At all stream crossings examined, stream turbidity levels above and below the crossing were comparable. Where the pipeline was buried in large unstable floodplains, instream trenching did not appear to have increased instability, and stream training structures seemed to have limited channel migration in the most unstable areas. The liberal use of bank armor (rip-rap) on potentially unstable banks has also minimized problems. Although there were substantial washouts at MS-106-2, and at an unnamed stream (MP176.6) during this study, in neither case were the pipeline or its facilities the cause of the instability ... ' RE: excerpt from Overview of studies of the long-term effects of the

Irrans-Alaska Pipeline System on fish and aquatic habitats: Volume 1 – April 1984

"...Culverts associated with the TAPS facilities are used at only a few locations along the workpad and on access roads, primarily to provide cross drainage. In general, these culverts posed no problems to fish passage, and were well-maintained and routinely de-iced during the present study. Culverts associated with the haul road were not specifically examined during this study; however, it was sometimes necessary to assess them in order to separate their effects from those of the pipeline and its ancillary facilities. Though there are still numerous impassible culverts along the haul road, an intensive program to replace the most troublesome culverts with bridges has been undertaken by the State of Alaska. Several culverts which were impassible in 1981 were replaced during 1982 and 1983, resulting in dramatically improved fish passage. In the Northern District, the majority of culverts where problems have been identified are slated to be replaced by bridges over the next three years..."

RE: excerpt from Overview of studies of the long-term effects of the Trans-Alask Pipeline System on fish and aquatic habitats: Volume 1 – April 1984

835

Effects of Erosion and Sedimentation

"...Overall, sedimentation has not been a serious problem along the TAPS alignment since most access roads and the workpad are relatively stable with only a few localized erosion problems reported. Minor erosion was observed along the workpad at a few locations as previously noted, but generally only during severe freshets, primarily those associated with ice breakup in the spring. The Bureau of Land Management Office of Special Projects also noted a few minor erosion problems in their annual postbreakup inspection reports for 1981 through 1983. In no case do they indicate that these isolated incidents pose a serious environ-mental concern. In most instances, Alyeska has been prompt to respond to reported instability at stream crossings or along the workpad. Instability along the pipeline corridor within the Atigun Pass has resulted in increased sediment loadings in both the North Fork Chandalar River and the Atiaun River (Plate 6)..."

RE: excerpt from Overview of studies of the long-term effects of the Trans-Alaska Pipeline System on fish and aquatic habitats: Volume 1 – April 1984

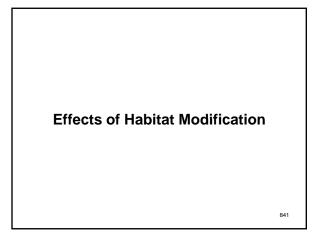
837



.Fish habitat modification resulted from instream construction a pipeline crossings, access roads, culverts, low-water crossings, armored banks, stream-training structures, and materials sites. With the exception of the latter two, the amount of habitat lost or modified at any single location is extremely small. In many instances, minor modifications which increased stream depth, reduced velocity, created pool habitat, increased cover along banks (with rip-rap), or created uniform cobble substrates appear to have enhanced habitat in relation to the habitat preferences of the most common fish species. Indeed, many of these small disturbed areas (eg. low-water crossings, culvert plunge pools, pools created in armored banks) support a disproportionately high number of fish compared with adjacent undisturbed areas. In a few high-gradient streams (eg. Snowden Creek), large pools created by rip-rap at the pipeline crossing and the haul road culvert plunge pool occasionally support more fish than all other accessible habitats in the stream combined. Low-water crossings were frequently used by spawning grayling, since they provide low-velocity pool habitat during high discharge periods, and generally have uniform cobble substrates. RE: excerpt from Overview of studies of the long-term effects of the Trans-Alas. Pipeline System on fish and aquatic habitats: Volume 1 – April 1984 839

"...Of greater concern are the large-scale habitat modifications resulting from use of extensive bank armor, spur dykes, and instream mining of granular material...have already demonstrated that habitat modifications in instream materials sites located in the largest streams have caused changes in fish distribution and size composition (eg. Sagavanirktok River, Dietrich River, Middle Fork Koyukuk River)...suggests that some of these same types of habitat modifications may affect fish distributions and size composition in materials sites in the Atigun River drainage, and in the vicinity of spur dykes in the Middle Fork Koyukuk River drainage..."

RE: excerpt from Overview of studies of the long-term effects of the Trans-Alaska Pipeline System on fish and aquatic habitats: Volume 1 – April 1984



"...The conclusion of the studies summarized here is that, while there is some evidence of minor habitat modifications and localized reductions in fish density associated with a few spur dykes, there is no evidence that these modifications have had an adverse effect on overall fish population levels in the area...Overall, instream mining in tributary streams has resulted in increases in braiding, turbulence, and channelized areas; decreases in depth, average substrate size, and amount of pool habitat; and the elimination of banks, bank vegetation, cover, and velocity barriers (Plates 7 and 8)..." RE: excerpt from Overview of studies of the long-term effects of the Trans-Alaska Pipeline System on fish and aquatic habitats: Volume 1 – April 1984

842



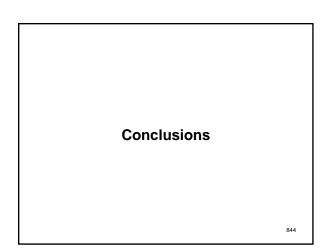
Left: caption: "Plate 7 - Undisturbed portion of Trevor Creek showing normal habitat development including winding configuration, boulder-controlled pools, and overhanging vegetation"

 Right:
 caption: "Plate 8 - Mined and channelized reach in

 Airstrip Creek (North Fork Chandalar River tributary) showing

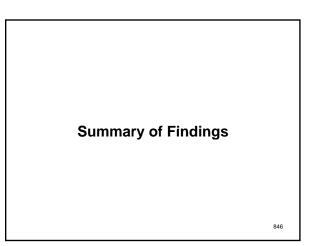
 straight channel configuration and the absence of distinct

 banks, overhanging vegetation, and pools"



"...Overall, fish populations in streams along the TAPS alignment in the Northern District appear comparable to populations reported prior to construction. With a few exceptions, principally associated with spur dykes and materials sites, species composition and distribution have been largely unaffected by TAPS facilities. There is still some restriction of fish passage due to inadequate haul road culverts, but measures are being taken by the State of Alaska to alleviate this concern..."

RE: excerpt from Overview of studies of the long-term effects of the Trans-Alaska Pipeline System on fish and aquatic habitats: Volume 1 – April 1984



"...The following is a brief summary of the more important findings of this study:

 Regional fish population levels do not appear to have been adversely affected by TAPS.

There have been some localized changes in the distribution of fish in a few tributary streams. These changes have resulted primarily from habitat modification in materials sites and from blockages to fish passage at haul road culverts.

 Stream training structures in large streams have caused channel diversion, habitat modification, sedimentation, and channel dewatering which appear to have resulted in localized shifts in fish distribution.

4. Habitat modifications in tributary streams appear to have caused the displacement of fish from previously occupied habitats rather than a reduction in the size of regional populations.

5. Summer feeding habitat for grayling is present in excess in the study area, and does not appear to be a significant factor controlling regional population levels..."

RE: excerpt from Overview of studies of the long-term effects of the Trans-Alaska Pipeline System on fish and aquatic habitats: Volume 1 – April 1984 847 6. The pipeline workpad and access roads are causing few problems for migrating fish. Low-water crossings, severely criticized during construction, appear to provide adequate fish passage now that workpad traffic is reduced.

7. Pipeline buried in the flood plains of major streams is causing elevated temperatures in surface flow which are attracting fish and delaying their late summer and fall emigration to overwintering areas. Losses of these fish are, however, probably small in relation to natural mortality.

8. Instream mining of granular materials has caused a wide range of longterm habitat changes in tributary streams, including reduced stream stability. This reduced stability is responsible for seasonal reductions in the benthic invertebrate community in at least one stream.

9. The use of extensive bank armor has caused localized shifts in the scour/deposition pattern in a few locations which have resulted in minor changes in benthic invertebrate communities.

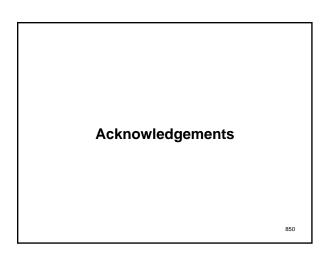
10. Sediments originating from Atigun Pass are increasing the sediment load of both the Atigun and North Fork Chandalar rivers. These sediments, however, are having no effect on the benthic invertebrate community of the Atigun River, and only a localized late-season effect in the North Fork Chandalar River. Neither area is used by spawning fish..." RE: excerpt from Overview of studies of the long-term effects of the Trans-848

Alaska Pipeline System on fish and aquatic habitats: Volume 1 – April 1984

11. The pipeline and associated facilities are well stabilized both at stream crossings and where the pipeline has been buried in floodplains. There is little evidence of slumping, erosion, or stream sedimentation which might affect fish habitats.

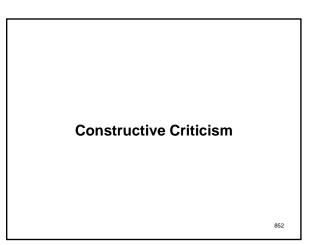
12. Entrapment of fish occurs as a result of discontinuous flow in several mined streams in the Northern District. All streams studied which display this problem appear to have some natural tendency towards discontinuous flow. In some locations, however, instream mining may have aggravated the flow problem, and contributed to the incidence of entrapment.

13. The relationship of instream disturbance to the major fish entrapments which occur periodically in the North Fork Chandalar River is unclear. The materials mining operation in the floodplain was small in terms of both its areal extent and the amount of material removed, and there was relatively little disturbance of stream habitats. Dewatering and entrapment now occur both upstream and down stream of the area of disturbance. The area may be naturally subject to dewatering, and entrapment may have occurred before the construction of the pipeline..." RE: excerpt from Overview of studies of the long-term effects of the Trans-Alaska Pipeline System on fish and aquatic habitats: Volume 1 – April 1984 849



"...The authors wish to thank the large number of individuals in industry, government, academia, environmental consulting, and construction who provided their insights into the construction process and the ensuing effects on aquatic resources. While the opinions expressed were diverse and often contradictory, they were invaluable in designing various components of this study."

RE: excerpt from Overview of studies of the long-term effects of the Trans-Alaska Pipeline System on fish and aquatic habitats: Volume 1 – April 1984



"When you look at the environmental coalition that was focused intently on the pipeline...there are all kinds of different groups. Some of them are saying, no new construction anywhere...a fringe group. But there's a vigorous debate of, are we trying to stop the pipeline in its tracks and have it not built, or are we trying to make a better pipeline...It's a lot of people wanting a lot of different things." Joseph Pratt, Historian

RE: concerning TAPS, various environmental conservation groups had different objectives, but the project served to rally the environmental community in a way no other project had done previous to it. Their common goal was to challenge the government on legal grounds, using the newly passed *National Environmental Policy Act of 1969*. In 1970, as APSC was poised to start construction on TAPS, the environmentalists struck back, invoking the new environmental protection law.

853

855

"This to me is one of the more significant laws of the 20th century in impact, of basic balance-of-power changes between the builders and those who oppose them. New legal tools are put in the hands of people who have never had that kind of power to affect the outcome of these issues." Joseph Pratt, Historian

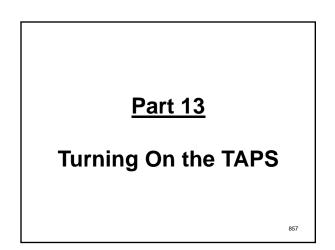
"The law has two primary purposes: one is to inform federal decision makers about environmental impacts of their actions before they decide to take the action, and the second is to involve the public in that discussion with the decision makers before the action is taken." Peter Van Tuyn, Conservationist/Attorney

854


"It demonstrates that this law, which is often by its opponents portrayed as a block to development, can actually be constructively used to make projects better." Peter Van Tuyn, Conservationist/Attorney

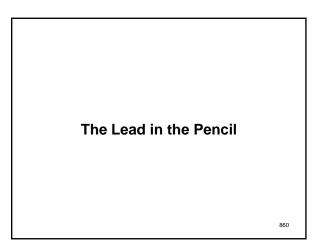
RE: environmentalists went to federal court claiming the oil companies had provided neither an adequate environmental impact study nor any alternative plans (as required by federal law). The judge ruled in favor of the environmentalists. For nearly four years, they were able to delay construction, until the oil companies came up with a comprehensive impact study and a design that took into account the environment and the need to protect wildlife. Of particular concern to environmentalists was the protection of Alaskan wildlife. In particular, they had feared for large caribou herds, believing the pipeline would disrupt the animals' migration routes. When APSC's engineers designed the pipeline, they added 554 elevated sections (10-feet high) so the animals could cross *under it*. The pipe was also buried in twenty-three locations so the caribou could cross *over it*. Reports of how the caribou fared in the intervening years depend on who you ask. Oil industry experts say caribou populations have doubled, while some wild-life biologists say this could be due to long-term factors (i.e. climate change). Critics of the pipeline proposal repeatedly pointed out the largely unexamined risks of marine spills in the plan. On this there is unanimity in the opinion that the biggest oversight in TAPS was the ocean link between Valdez and the lower 48 states. In the aftermath of the *Exxon Valdez* oil spill in March 1989, some 32K people, including commercial fishers, food processors and Alaska Natives sought \$4.6 billion in punitive damages against *ExxonMobil*.

856



An Outstanding Development






"...Pump Station 3 at Mile 104 was definitely in use. The pumps are powered by jet turbine engines that sound like the runway at your local airport. To look at a pump station is to realize that the real line involved here is the 9 million barrels of black crude oil inside the pipeline, like the lead in a pencil..."

Orion Magazine

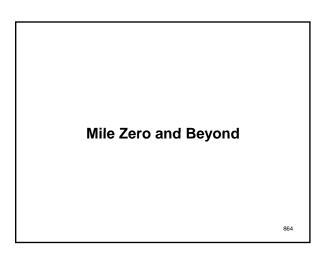
861





Pumps are required for two reasons. First, natural friction between the oil and the walls of the pipe means that some force is needed to move it along the line. Second, pumps are used to push the oil over mountain ranges (up to 4,800-feet above sea-level). The pump uses centrifugal energy to move the oil along. When the oil arrives at the pump station it is sucked into one of three pump units. Each unit has a pump impeller which twirfs the oil rapidly. As the oil gains speed, it moves to the outer edges of the impeller blades. Then, it's drawn into a second impeller, gaining even more momentum. The oil is then forced back into the pipeline. The centrifugal force gives the oil both speed and pressure to flow up steep inclines. Left: caption: "Henry Mowell, right, vice

up steep inclines. <u>Left</u>: caption: "Henry Mowell, right, vice president of operations for Alyeska, turns over the first barrel of oil from the pipeline to Alyeska President William Darch during ceremonies, Friday, July 29, 1977, 863 Valdez, Alaska"





Alyeska Pipeline Services Company operates Pump Station 1 (PS1) at the north ern terminus of TAPS, measuring and taking custody of about one million barrels of oil each day from five different North Slope producers. APSC's stated goal is to measure, as accurately as possible, the inflow of crude oil; a task complicated by the fact that each stream comes in through each line at different pressures temperatures and specific gravities (all within TAPS specifications). All raw mea surements must be converted to gross standard volume so each producer can be fairly credited before the streams are combined and pumped south. In order to assure metering accuracy, a number of requirements for custody transfer metering instrumentation - meeting <u>American Petroleum Institute</u> (API) standards - are

Ing Instrumentation - meeting <u>American Petroleum Instrume</u> (API) standardos - arc observed by APSC. Left: caption: "Oil and gas pipelines run into Alyeska's trans-Alaska oil pipeline Pump Station One on Alaska's North Slope near Deadhorse, Alaska' Right: caption: "Wille Od the 800-mile trans-Alaska oil pipeline on Alaska's North Slope near Deadhorse, Alaska'



At each of the pump stations, measuring device always tracks how much oil is entering and exit ing. This helps Alyeska engineers control the flow in the pipeline and also serves as an alert for any leaks. There are four pump sta-tions between *Prudhoe Bay* and Atigun Pass in the Brooks Range At Atigun Pass, the pipeline climbs to its highest point (el. 4,800-feet) The oil then flows down into the Yukon Basin where it crosses the Yukon River, passes through Fairbanks and across the Tanana Flats It then climbs again, up tow-ards It then climbs again, up tow-ards the Alaska Range. <u>Top</u>: caption: "The trans-Alaska oil pipeline snakes across the Alaska wilderness 176 miles from Prudhoe Bay, Alaska, in Atigun Pass, Alaska" <u>Bottom</u>: caption: "TAPS snakes across the Alaska tundra under the Brooks Range about 150 miles from 866 Prudhoe Bay, Alaska"

In the U.S., there are thousands of miles of pipelines carrying crude oil and other petroleum products to destinations throughout the lower 48 (mainland) states. While the oil begins its journey with major force, it loses forward momentum over time and distance. To overcome this, pumping stations are positioned throughout the length of the pipeline to adjust the pressure, pump the oil along the line and monitor flow and other information (in pipeline systems carrying Natural Gas, similar stations are located throughout the line to help push the NG along, but they're referred to as "compressor stations," not "pumping stations"). Pipeline pumping stations also increase the "through-put" of the pipeline In other words, if a pipeline needs to be able to have a higher through-put capacity, another pipeline pumping station may be added to overcome the challenge. Pipeline pumping stations may be strategically located for their proximity to other equipment, or a pumping station may be constructed to help push the oil through a more difficult section of the pipeline (i.e. over a mountain range).

867





There are a number of different types or pumps that can be found in the pumping stations, including a *Full Head Pump* (a two-stage pump with the impellers in a series, consisting of one inlet and one outlet). Also, there are *Half Stage Pumps* (with the impellers in parallel and including two inlets and two outlets). Half Stage Pumps are capable of handling twice the flow of full head pumps, but only produce hard the pressure rise. Pumping stations may also house *Booster Pumping* stations move product from the storage tanks at the station into the main line. <u>Above</u>: caption: "Brooks Range Mms." <u>leff: caption: "Mount Sukakpak, Brooks</u> 868 Range Mountains"





which picked up to eleven by 1980 (as through-put ramped up). After daily capacity dropped over time, the pipeline now has five operating stations (with on reserve station). 870

Above: caption: "Trans-Alaska Oil Pipeline crosses the tree-less snow tundra of the Arctic North Slope, north of the Brooks Range"



Pump Stations 8, 9 and 10 (PS8-10) lift the oil through Isabel Pass. Then, the oil flows down into the Copper River Basin. With the help of Pump Station 12 (PS12), the oil makes its last ascent up through the infamous Thompson Pass. From the top of the pass, the oil then flows down to the marine terminal in Valdez. Once the oil arrives in Valdez, it is either loaded onto a tanker and transported to a refinery in the lower 48 states or housed in a holding tank until an empty tanker arrives. In its heyday (traveling at a speed of about 7 mph), it would take approximately four or five days for oil to travel the 800 miles from one end of the line to the other. Left: caption: "Site of Pump Station No. 10, just north of the Denali Fault" Right: caption: "The trans-Alaska pipeline runs into the pump station near the 871 Yukon River, north of Fairbanks, Alaska"




PS1 has a pumping capacity of 420K barrels of oil-a-day and PS5 has a through-put capacity of 150K barrels of oil-a-day. All the other stations house a pumping capacity of 55K barrels of oil-a-day. At each pumping station, there are anywhere from 10 to 25 *Alyeska* personnel stationed there. They work 12-hour shifts in either a one week on, one week off or a two weeks on, two weeks off schedule.

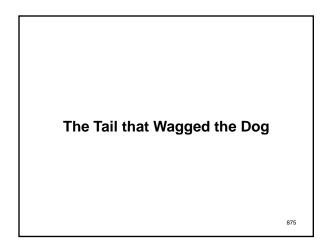
<u>Left</u>: caption: "The Trans-Alaska Pipeline System (PS = Pump Station)"

872

"..Deadhorse has virtually no permanent population, just six thousand workers at any one time in town on two-week shifts. There are no private homes, children, or schools. It's more like McMurdo Station in the Antarctic than anywhere else l've been..." Orion Magazine

873





"...But if the oil pipeline has negative effects on Alaska's environment, it clearly will have positive effects on the state's treasury. When oil was discovered on the North Slope in 1968, the state sold oil and gas leases on 451,000 acres for \$900million. But eight years later it had nearly used up the money and was forced to sell more leases to remain solvent. It also levied a 'reserve tax' on oil deposits and a property tax on the pipeline and related facilities. Alaska still owns the land it leased and is due to receive a 12.5 per cent royalty on the wellhead value of the oil produced at Prudhoe Bay. So the first year the pipeline becomes operational, the state estimates it will collect \$480-million in royalties and taxes. By 1980 the amount could increase to \$1-billion a year, if the pipeline production schedule holds up, and to \$2-billion by 1984. The exact amount the state receives, however, will be computed by a complex formula that involves a still-undetermined tariff on the wellhead minus the tariff. The tariff, to be set by the Interstate Commerce Commission, includes the costs of pipeline construction, amortization fees, operation and maintenance expenses, and related costs. So the higher the ultimate cost of the pipeline, the lower the state's royalties and revenues. The Alaska bepartment of Revenue has calculated that when the flow of oil reaches 1.2 million barrels a day, a difference of just one cent in the tariff per barrel would mean a gain or loss of more than \$1-million in state income..." CQ Press, December 17<sup>th</sup> 1976 "The Permanent Fund was an attempt to ensure that history of Alaskan resource exploitation did not repeat itself. It was an effort to reverse the tide of Alaska economic history. To try and keep more resources here and reduce the amount that flows outside."

Terrence Cole, Alaska Historian

RE: In 1976, shortly before the completion of TAPS, Alaska's politicians contemplated what to do with the expected windfall it would bring to state coffers. That same year, voters approved an amendment to the constitution to include the *Alaska Permanent Eund* (APF). The APF began accumulating hundreds of millions of dollars as royalty revenues started to roll-in from the oil companies operating the *Prudhoe Bay Oil Fields*. By 1980, it had surpassed the \$1 billion mark. Then, the *Alaska State Legislature* decided that every citizen of the state should get a piece of the pie. State politicians proposed a program called the *Alaska Permanent Fund Dividend*. Under this proposal, each resident would receive \$50 for each year they lived in Alaska. However, the *U.S. Supreme Court* found the proposal unconstitutional. As a compromise solution, every state resident would get the same amount. In 1982, the first dividend checks were sent out in the amount of \$1K. The dividend payments are based on a five-year average of the APF's earnings (which helps stabilize the dividends as the stock and oil markets fluctuate from year to year). In 2005, some 600K Alaskans received \$854.76.

377

Practically all Alaskan oil production is on state-owned land thus, the state receives revenue from four different sources: • Production tax;

Property tax;

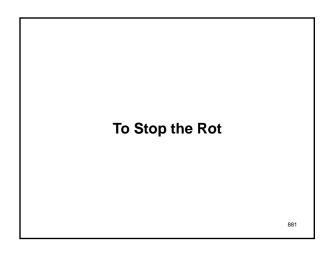
- Royalties, and;
- Corporate tax.


Oil and gas revenues go directly into a general fund to be used for roads, health care facilities, schools and other social services. However, at least 25% of all mineral royalties is deposited into the APF. Former Governor *Jay Hammond*, who oversaw the APF's establishment, wanted to make sure the state didn't make the same mistakes it had when it received money from land leases to the oil companies in the late 1960s. Hammond often said that Alaskans had "900 million reasons" to vote for creating APF. What he was referring to was the \$900 million the state had received from its first big *Prudhoe Bay* oil lease sale (in 1969). Within a few years, it was all gone.

...The revenues Alaska receives from oil and natural gas developmen may help revitalize the state's other industries. After petroleum, fishing and timber are the second- and third-ranking sources of income. How ever, both industries have suffered declines in recent years. Until the early 1960s, salmon fishing was the leading Alaskan industry. But it began to slump and the 1975 catch was only 26 million fish, down from 126 million in 1936. Logging also was strong until recently. The 1974-75 recession hurt lumber sales, and water-pollution regulations have threatened the closing of a major pulp mill in Ketchikan. But in the November 1976 election, Alaskan voters approved a ballot measure to create an Alaskan Permanent Fund which will be fed by at least 25 per cent of all mineral royalties, bonuses and income from lease sales. The fund will be used, among other things, to modernize the fishing and timber industries State officials also plan to encourage new industries to locate in Alaska They envision cement plants to lower the costs of construction, and petrochemical or plastics plants to use some of the oil and gas supplies. Already, an oil refinery is being built near Ketchikan, another is being planned near Valdez, and a fertilizer company at Kenai is completing a \$230-million expansion plan... CQ Press, December 17th 1976 879

"What has happened is that the dividend has become extraordinarily popular. The dividend has become the biggest single expense of state government. We decided to create a savings account, but the only thing we've agreed to do with it is to pay annual dividends. Since spending the earnings in any other way would reduce the dividend, there has been no support to do anything else with the fund. So that's the issue - the dividend has become the tail that wags the dog." Terrence Cole, Alaska Historian

RE: by 2005, the *Permanent Fund Dividend Division* had paid out nearly \$14 billion. In January 2006, the state announced that it had amassed \$33 billion in mineral royalties. This money was invested in stocks, bonds, money market accounts and real estate.








...Completed in 1977 at a cost of \$7.7 billion, the 800-mile pipeline was supposed to remain corrosion-free for at least 30 years. But last year, the consortium that maintains the line, Alyeska Pipeline Service Co., unearthed 827 areas of probable corrosion. While much of the trouble is con-. centrated along a single 8-mile underground stretch near Brooks Range, isolated spots were found virtually the entire length of the pipeline ... " Popular Mechanic, August 1990

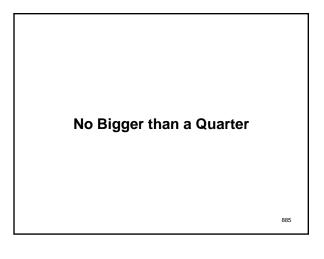
883

Above: caption: "Northern lights and Dalton highway, Brooks Range mountains in Alaska's Arctic"



"...A rupture in the pipeline could spill tens of thousands of barrels of oil, not only fouling Alaska's pristine landscape and abundant waterways, but also frustrating America's vast app-etite for oil. The Alaska Pipeline now supplies one-fourth of all petroleum consumed in the United States...' Popular Mechanic, August 1990

884



"...Alyeska insists that a spill is not imminent. 'These are not the kinds of rust patterns that cause a total rupture,' says Bob Howitt, engineering manager for Alyeska. 'They're the kind that may cause a pinhole leak.' According to Howitt, many of the 827 suspect regions, or anomalies, could turn out to be nothing more than small dents, metallic inclusions or other non-threatening defects. Those anomalies confirmed as corrosion have typically been superficial, and no bigger than a quarter ... '

Popular Mechanic, August 1990

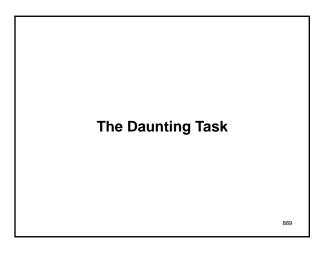
886




"...Howitt maintains that even if the pipe ruptures, a major spill is virtually impossible. One-hundred fifty-one ch eck valves would shut instantly if oil flow stopped or reversed, limiting the total possible spill from any single rupture to 50,000 barrels...

Popular Mechanic, August 1990 RE: TAPS was designed with two types of safety valves. Seventy-one gate valves were designed to shut down the pipe within four minutes. Most were installed on flat terrain and downhill slopes near stream crossings, environmentally sensit ive zones and towns. They can withstand temperatures as extreme as minus 70-de grees F. Additionally, eighty-one check valves were installed on uphill sections of the line to prevent oil from flowing back wards in the event of a break upstream. Left: caption: "Trans-Alaska Pipe-line, RGV 32" 887








only a fraction of the suspected corrosion spots has been repaired..." Popular Mechanic, August 1990

**Pig Improvements** 891




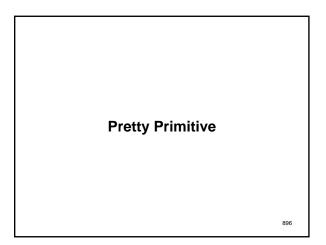
"...This huge volume of soundings gives the ultrasonic pig unprecedented sensitivity. Earlier pigs, which measured pipewall thickness with less sophisticated magnetic flux leakage technology, were blind to pipewall losses of less than 0.25inch - 50 percent of the total pipewall thickness. The NKK pig picks up losses as small as 0.05 inch..." Popular Mechanic, August 1990

893

"...Until the mid-1980s, Alyeska relied on magnetic pigs, built by Ipel (now Pipetronix) of Toronto, Canada. At that point, company officials decided they needed a more precise way to test the pipeline. Ipel responded by delivering an improved magnetic pig, capable of detecting pipewall loss of as little as 30 percent. On its debut run in 1987, the upgraded pig found 14 anomalies, none of which turned out to be actual cor rosion. It was run again in 1988, and this time uncovered 241 Finally, in 1989, the ultrasonic pig made its first run. The data it produced were combined with the 1988 lpel data to come up with 827 anomalies...

Popular Mechanic, August 1990

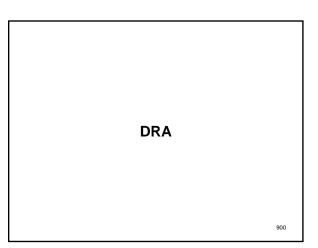




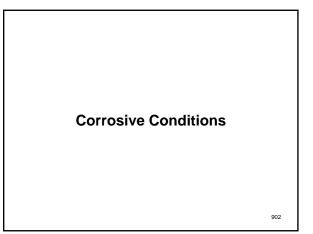
"...So while Alyeska had been relying on pigs since the earliest days of the pipeline, it wasn't until 1989 that a truly reliable one came into use. Explains Howitt, 'We ran what was the best available back in those days. But frankly, it was pretty primitive'..." Popular Mechanic, August 1990 Pressure Points

"...Upon learning of the corrosion problem, Alyeska briefly considered shutting the pipeline. Of special concern were rust spots in regions of high pressure. Pressure varies greatly along the line, depending largely upon terrain. Along mountain passes, pressure is often close to zero, but in valleys, it climbs to almost 1,200 psi. Alyeska officials were concerned that rust might cause a rupture at one of these points. But after scrutinizing all the data available, they decided not to shut the line. Instead, engineers took steps to reduce pressure along the 116 riskiest sections until they were inspected and repaired..." Popular Mechanic, August 1990

899



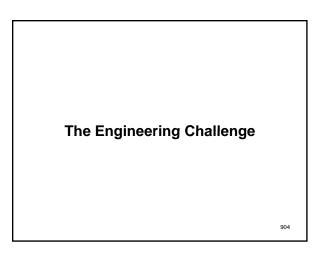
"...The primary means of pressure reduction was to use a long-chain polymer known as <u>Drag-R</u>eduction <u>A</u>dditive, an STP-like friction-reducing agent. DRA enabled Alyeska to lower pressure levels significantly, while maintaining the standard flow rate of 2. 1 million barrels a day..." Popular Mechanic, August 1990





"...Oil pipelines are vulnerable to corrosion even under ideal conditions, but the environment spanned by the Alaska Pipeline is notorious for extremes. From the North Slope oilfields to the Valdez terminal on Prince William Sound, the line traverses barren plains, surmounts three major mountain ranges, fords countless streams and crosses the Denali fault, Alaska's sole active geologic fault. Elevation ranges from sea level at either terminus to 4,800 feet, at Atigun Pass in the Brooks Range. Climatic conditions are equally inhospitable. During winter, the mercury often plunges to minus 70-degrees F, but it can spike to 90-degrees in summer..."

Popular Mechanic, August 1990 <u>Above</u>: caption: "Near the approach of Atigun Pass, Brooks Range, Arctic, Alaska"

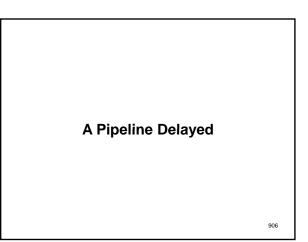


"...The engineering challenge presented by such harsh conditions was further complicated by the temperature disparity between the pipe's contents and the permafrost in which some sections are buried. Oil in the pipe can be as hot as 145-degrees F (it's hot when it comes out of the ground). This thaws the surrounding permafrost, releasing moisture, which without adequate protection, causes rust. Thawing can also cause the soil beneath the pipe to subside, which can cause the line to buckle. Such subsidence along the Atigun Pass caused a bad spill in 1979..."

Popular Mechanic, August 1990

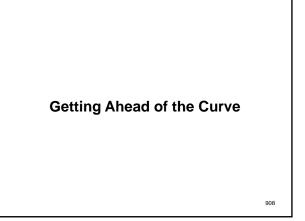
905

901



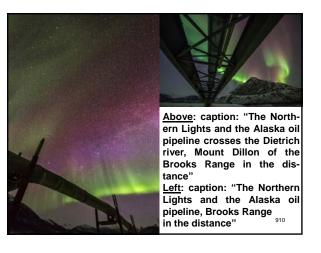
"...Anxious to start construction, Alyeska acquired 800 miles of half-inch steel pipe in 1969 and 1970. But environmentalists doubts over the company's ability to build an ecologically sound pipeline prompted a spate of lawsuits. These delayed construction until 1974 - by which time the pipe had already begun to rust..." Popular Mechanic, August 1990

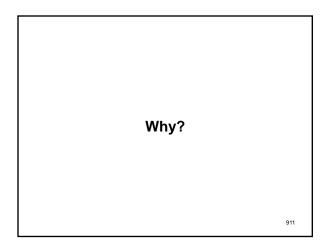
907

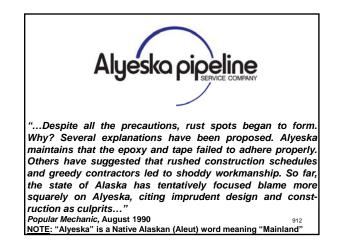


"...Once construction got under way, special precautions were taken. Existing rust was removed, and the pipe was heated to vaporize any remaining moisture. Then the pipe was coated inside and out with epoxy and three kinds of waterproof tape. Zinc rods were buried alongside the pipe. These 'sacrificial anodes' were supposed to prevent corrosion by minimizing current flow away from the pipe. In some areas, the pipe was buried in refrigerated trenches designed to keep thawing to an absolute minimum. Where even these precautions were deemed insufficient, the pipe wasn't buried at all, but suspended above the ground on trestles..." Popular Mechanic, August 1990 RE: TAPS includes special corrosion protection. Zinc ribbons, which serve as

RE: TAPS includes special corrosion protection. Zinc ribbons, which serve as "sacrificial anodes" (to inhibit corrosion of the pipe) are buried alongside the pipeline (an 8.5-mile Atigun Pass replacement section uses four magnesium ribbon anodes instead of zinc). The pipeline and zinc anodes pick up electrical (telluric) currents in the earth's surface, which are caused by the same phenomenon that generates the Northern Lights. The anodes act like grounding rods to safely return these currents back to the earth, reducing the risk of corrosion damage.



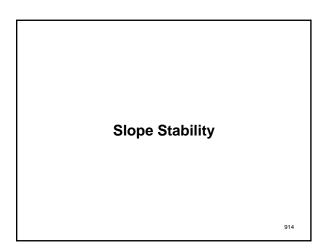






"...Whatever the real reason for the fiasco, state and federal officials overseeing the line have expressed concern about Alyeska's ability to effect repairs and prevent future corrosion of the pipeline. So have environmentalists. Says one, who would speak only off the record: "I wouldn't trust Alyeska on this one. They promised they could clean up an oil spill with no difficulty, and look what happened with the Valdez."" Popular Mechanic, August 1990 Above: caption: "Alyeska workers do service maintenance on the Trans 913

Above: caption: "Alyeska workers do service maintenance on the Trans 913 Alaska Oil Pipeline in Atigun Canyon, Brooks Range, Arctic, Alaska"



As with any pipeline (especially one of this magnitude). TAPS requires continuous monitoring. To ensure that the pipeline is stable and well maintained, surveyors have regularly monitored TAPS since its initial construction. Monitoring "slope stability" is one of the most important activities APSC has regularly performed since startup in 1977. Normal geological activity could potentially damage the pipeline. Therefore, every year APSC conducts slope stability surveys at six key locations on the pipeline (from about 35 miles south of Glenallen to 75 miles north of Fairbanks). Most of these sites are located on southern hillsides where sun exposure is greatest (in areas known for ice lenses below the pile supports). These lenses can melt, causing hillsides to migrate down slope as much as 0.2-inches per year. Historically, the horizontal and vertical monitoring of the six sites took five crew members about twenty one days using optical surveying instruments and methods (requiring separate horizontal and vertical surveys). In 2005, Anchorage-based CMSI-Bell J.V. developed a plan to reduce the hours of labor required to complete the survey. CMSI-Bell J.V. is a joint venture between Chugach Alaska Corporation (an Alaska Native Corporation) and F. Robert Bell and Associates (an Alaskan Civil Engineering and Surveying firm). 915

The firm had previously completed a three-year project to gain vertical bench marks along the entire pipeline with an 800-mile static survey using GPS. The bench marks were also referenced with state plane coordinates (they used this control for the scanning project). Comparison of the historical data to the scanned data was accomplished by locating the historical monitor points, which were located horizontally and vertically in separate locations on the pipeline support structure. The scanned data was crossreferenced to historical data that had been collected with optical instrumentation and procedures. During the first scanning pass, the surveyors had to set up targets at both of these locations as well as the new single monitor point location. This step was taken to ensure a smooth transition from the old to the new data and to ensure that any previous reports and/or studies could be directly related to the new monitor points as well. 917



CMSI-Bell J.V. proposed using 3D scanning technology to complete the original scope of work as well as to potentially provide additional data that could be used in monitoring these sites. One of the first steps in setting up the surveys was to visit each location to determine if 3D scanning was practicable. The sites ranged from 700 to 5K-feet horizontally and 300 to 950-feet vertically. CMSI-Bell J.V. combined the use of GPS with 3D scanning technologies to produce a single point monitoring system and a point cloud-based surface mesh-3D model monitoring system. Left: caption: "CMSI-Bell surveyor Greg John-

Left: caption: "CMSI-Bell surveyor Greg Johnson shields the Trimble 3D scanner from rain in order to survey TAPS at Lost Creek Hill, approximately 80 miles NE of Fairbanks, Alaska"

916

Apples-to-Apples

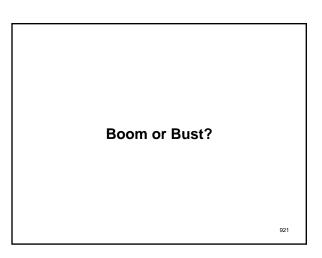
920

"We found additional uses of scanned data, including determining the skew or tilt of the vertical support members without making another site visit"

Chris Burt, CE - CMSI-Bell J.V.

RE: scanning results were able to be easily combined with historical points, which meant that the standardized monitoring reports and databases did not need to be redesigned when incorporating new data. This permits a direct "apples-to-apples" comparison when looking at the slope stability data over the lifetime of the project. As well, the ground surface mesh for future monitoring meant that APSC engineers could now compare the surface annually at these sites to help study the problems in more detail.


919




"...Alaska today is a state of change and turmoil. The trans-Alaska oil pipeline - perhaps the largest private construction project ever undertaken - is nearly finished, and it already has altered Alaska profoundly. The pipeline has brought millions of dollars and thousands of people to the state, creating a 'boom' atmosphere unseen since the gold rush days. It remains to be seen if a 'bust' will follow. There are several competing plans to build another pipeline from Alaska's North Slope to carry its enormous natural gas reserves to market. If the 'haul road' that parallels the oil pipeline north of the Yukon River is opened up to the public, the northern half of the state will be significantly affected. As for the southern part of the state, Alaskans voted in November to move their capital from Juneau, in the southeastern panhandle, to a new site near the tiny town of Willow, just north of Anchorage and nearer the bulk of the state's population. On the site, a new city will be built so the capital can be moved by 1980..." CQ Press, December 17th 1976

**Part 14** 

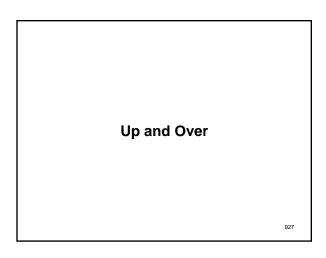
**A Never Ending Story** 







After the discovery of oil 1968, several oil firms, including: *Humble*, *Atlantic, BP Pipeline, Amerada Hess, Home Pipe Line, Mobil Pipe Line, Phillips Petroleum* and *Union Oil Co. of California*, formed a joint venture for a planning study and for engineering, design and construction of the *Trans-Alaska Pipeline* System (TAPS). The pre-construction planning was itself an immense project, taking six years. A \$2.2-million archaeological survey by the *University of Alaska* and *Alaska Methodist University* excavated approximately 330 sites. Surveying the soil from *Prudhoe Bay* to Valdez involved 3,500 bore holes and approximately 15K soil samples. A total of 515 Federal and 832 State permits were required for right-of-way and other purposes. Approximately two-thousand contractors and subcontractors were selected. Five contractors were each given responsibility for different sections of the pipeline. These were: *Morrison-Knudson-Rivers, Perini Arctic Associates, H.C. Price, Associated Green* and *Arctic Constructors*. A total of 70K contractor personnel worked on TAPS over the life of the project; from 1969 to 1977. At its peak (October 1975), the project involved 28,072 personnel, including APSC employees and contractors. There were thirty-one fatalities directly related to the construction effort.







"Up and over is a lot shorter than around and about. The construction was remarkable because we crossed some of the most hazardous, delicate and environmentally sensitive terrain in the world." Curtis Thomas, APSC Corporate Com-

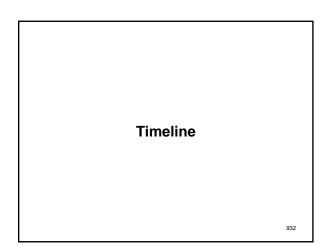
munications Manager RE: TAPS planners chose a direct route south. This meant first going over the *Atigun Pass*, which at 4,728-feet. was the highest point on the pipeline and later crossing the *Isabel Pass* (3,566-feet) and *Thompson Pass* (2,810-feet). The pipeline would also cross three major mountain ranges (*Brooks*, *Chugach* and *Alaska*). The oil is pumped over the mountains hydraulically (i.e. four pump stations successively raise the pressure of the oil to pump it over the Atigun Pass). Left: caption: "The Trans-Alaska oil pipeline, Atigun canyon, Brooks Range, Arctic, Alaska.





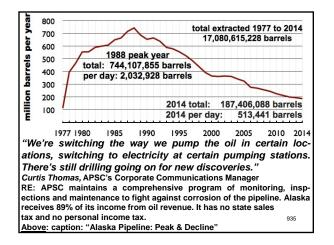


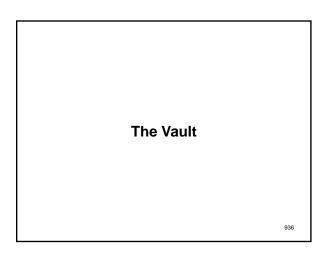
Fourteen temporary airfields were built Seven of these were 2,500 to 3K-feet long and seven were 5K-feet long (two of the latter continue to be used for the pipeline). Between 1974 and 1977, contractors built 29 construction camps. The largest of these (at the Valdez Marine Terminal) held 3,480 beds. The largest on the pipeline itself (at Isabe Pass) held 1,652 beds. More than 225 access roads were built, linking State roads with the pipeline, pumping sta-tions and airfields. Thirteen bridges also were built for the pipeline system including two suspension types in which the pipe is suspended from large steel cables draped over towers and anchored to massive foundations on opposite banks. The Tanana River sus-pension crossing is 1,300-feet long. Left: caption: "The Trans-Alaska Pipeline crosses the Tanana River Statement of the crosses the Tanana River via a suspension bridge 1,299 ft. in length, which makes it the second longest pipeline bridge in 931



The first 48-inch diameter, 5-inch thick pipe section actually arrived at Valdez (from Japan) in September, 1969. As the project picked up steam, the Trans-Alaska Pipeline Act became law in 1973, a federal right-of-way grant was issued in January 1974 and a \$150 million, 360-mile road (now known as the Dalton Highway) was built from Prudhoe Bay to the Yukon River between May and September 1974 (to supply the North Slope facilities). The first pipe was laid at the Tonsina River on March 27th 1975; the official start of actual construction. The pipeline bridge over the Yukon River (the only span across that river in Alaska) was completed on October 11th 1975. By October 26th 1975 the pipeline project was 50% complete. The first crude oil flowed through the pipeline from Pump Station 1 (PS1) on June 20th 1977. Oil, natural gas, water and sediments, pumped from wells, were sent through pipelines to processing plants to be separated. The oil, gathered in tanks at the station, was then pumped through the pipeline. At Valdez, the oil was loaded on the tanker ARCO Juneau on August 1st 1977 (18 storage tanks at Valdez can hold 9.1 million barrels of oil). Valdez serves as the operations control center for TAPS. Three million tons of materials, including pipes, were shipped to Alaska for the pipeline system. The project used a total of 73 million cubic yards of gravel. A total of 42K double joint welds and 66K field girth-933 weld were used on TAPS.







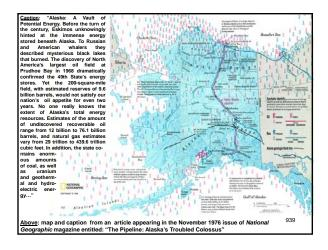
"Alaska means 'The Great Land.' It is indeed a state of superlatives, Alaska is larger than the next three largest states combined. It has more timber, water and copper than the rest of the United States. There may be as much oil and natural gas in Alaska and off its coasts as in all the other 49 states. Alaska has three million lakes, several major river systems, a dozen peaks higher than any other American mountains, and numerous mammoth glaciers. Alaska's fish, wildlife, plants and flowers are abundant and many are unique to the state. Yet most of Alaska still is wilderness - of the state's 375 million acres only about 100,000 acres now are taken up by cities, towns, villages, roads or other marks of human activity. It has the fewest people of any state (405,000) and the most land per resident (925 acres)..." CQ Press, December 17th 1976

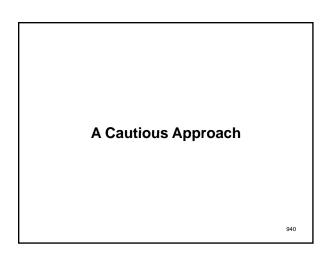
937

"...The state is investigating ways to tap economically its large reserves of iron ore, copper, zinc, tungsten, fluoride and gold. In addition, Alaska is believed to have at least one trillion tons of coal - enough to supply the nation for nearly two-thousand years at current consumption rates. But most of the known deposits are in such isolated and barren areas that mining and transportation would be extremely difficult..."

CQ Press, December 17th 1976

938





## Alaskan Facts and Figures



Area, 380,412 square miles, larger than Texas, California and Montana combined. Shareline, 33,904 miles, about 38 per cent of the total U.S. shareline, Continental Shelf, 560,000 square miles, about 65 per


Climate. Relatively mild and well is southern parts of state; extremes of summer and winter temperatures in central regions; Accelic climate on North Slope. Time Zanes. Four—PodBic, Yukon, Aloska and Bering.

Population. Approximately 405,000 in 1975, including 60, 000 resident active Eskimas, Alexts and Indians, occording to state active resident.

Coverner, Jonese, to be changed to worke by 1950. Geverner, Jay Hammond (R), elected to four-year term in 1974.

"...A consortium of eight oil firms is building the 800-mile trans-Alaska pipeline. To convert more of the state's energy potential to man's use, some Government officials believe 7,500 miles of pipeline and 6,000 miles of highways may be needed in the future – 'a future we may not want to see,' says Governor Jay S. Hammond, who advocates a cautious approach to development."

RE: excerpt from map-caption from an article appearing in the November 1976 issue of *National Geographic* magazine entitled: "The Pipeline: Alaska's Troubled Colossus" 941



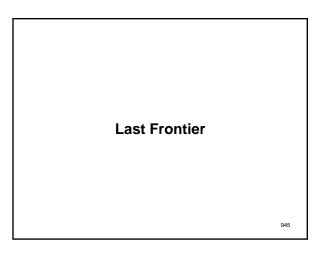
## www.PDHcenter.com

"...Another area holding great potential for development is hydroelectric power derived from some of the state's great rivers..." CQ Press, December 17<sup>th</sup> 1976

943



The Yukon River is a major northwestern North America watercourse. Over half of the river lies in the State of Alaska, with most of the other portion lying in (and giving its name) to Canada's Yukon Territory (a small part of the river, near the source, is located in British Columbia). The river is 2,300-miles long and empties into the Bering Sea at the Yukon-Kuskokwim Delta. The average flow is 22TK cubic-feet per second. Total drainage area is 321,500 square miles is in Canela, 300 square miles is in Cantada). By comparison, the total area is more than 25% larger than the State of Texas. Many of Alaska's interior rivers flow into the Yukon. Top: caption: "Yukon River, Interior, Alaska"





"...But as development inevitably progresses in Alaska, it will become increasingly important to protect many of the state's natural and scenic areas from harm through human activity. Alaska still is the nation's last frontier, and the largest remaining wilderness. Its incomparable wildlife - caribou, grizzly bears, bald eagles, moose, walruses, polar bears and many more must be allowed sufficient habitat to survive and prosper. Alaska's breathtaking scenery - mountains, forests, glaciers, lakes, and dunes, ice floes, wildflowers - must not be permanently scarred. And the state's native population of Eskimos, Indians and Aleuts - some of whom still live as their ancestors did centuries ago by subsistence hunting - must be given the chance to determine their own future. These are perhaps the greatest challenges of Alaskan development." 346 CQ Press, December 17th 1976





"...If the Great Walls of China are massive works of antiquity that from afar look like a zipper upon the earth, and Australia's Dog Fence is a set of wires threaded through the narratives of a country, then the Trans-Alaska Pipeline looks like an alien artifact worming through the planet. You look straight at it, turn your head left and right to see how far it goes, and it makes very little sense at first. It might as well be a flying saucer; it's just too big, too weird, too resistant to opinion. It does, however, invite wonder...Lines, because they are such a fundamental unit within our perceptual neurology, command allegiance. The pipeline, the Dog Fence, the Walls of China are all fixed in place, at least for a little while, but lines in nature seldom are. They move around, whether they are coastlines, the isotherms of equal temperatures around the world, the front lines of ice in glaciers and permafrost. Yet our anthropic lines have profound effects on those less visible but much larger lines upon the Earth. A human line is slowing the spread of genes on either side of the Great Walls and the Dog Fence, as well as the migrations of herds. Above and beyond that, the pipeline is abetting the movement of energy through time, from underground to aboveground, and literally fueling climate change, moving the isotherms. A line seems so simple, but make a mark and you reorder the world around it." 949

